

El Cerrito

TECHNICAL ADVISORY COMMITTEE MEETING NOTICE & AGENDA

Hercules

Pinole

Richmond

San Pablo

DATE & TIME: Thursday, October 13, 2022 • 9:00 AM – 12:00 PM

REMOTE ACCESS: https://us02web.zoom.us/j/7321058840

MEETING ID#: 732 105 8840 PASSWORD (if requested): WCCTAC2020

Remote Participation Only

As a result of the COVID-19 public health emergency, including the County Health Officer and Governor's directives, **there will be no physical location for the TAC Meeting**. TAC members will attend via teleconference and members of the public are invited to attend the meeting and

participate remotely.

Pursuant to the Governor's Executive Order N-29-20, TAC members: Yvetteh Ortiz, Mike Roberts, Sanjay Mishra, Denee Evans, Sarah Kolarik, Rob Thompson, Nathan Landau, Jamar Stamps, and Esther Suh may be attending this meeting via teleconference, as may WCCTAC Alternate TAC Members. Any votes conducted during the teleconferencing session will be conducted by roll call.

The public may observe and address the WCCTAC TAC in the following ways:

Contra Costa Phone Participation
County Dial one of the follow

Dial one of the following numbers, enter the participant PIN followed by # to confirm:

+1 669 900 6833

Meeting ID: 732 105 8840

Password: 066620

Public Comment

Members of the public may address the TAC during the initial public comment portion of the

meeting or during the comment period for agenda items.

Participants may use the chat function on Zoom or physically raise their hands to indicate if they

wish to speak on a particular item.

Written Comment (accepted until the start of the meeting, unless otherwise noted on the meeting agenda). Public comments received by 5:00 p.m. on the evening before the TAC meeting date will be provided to the WCCTAC TAC and heard before TAC action. Comments may be sub-

mitted by email to creilly@wcctac.org

WestCAT

AC Transit

BART

Comments may also be submitted via e-mail to creilly@wcctac.org at any time prior to closure of the public comment portion of the item(s) under consideration. All written comments will be included in the record.

Reading of Public Comments: WCCTAC staff will read aloud email comments received during the meeting that include the subject line "FOR THE RECORD" as well as the item number for comment, provided that the reading shall not exceed three (3) minutes, or such other time as the TAC may provide.

1. CALL TO ORDER and MEMBER ROLL CALL

Estimated Time*: 9:00 AM, (2 minutes)

2. PUBLIC COMMENT

Estimated Time*: 9:02 AM, (3 minutes)

The public is welcome to address the TAC on any item that is not listed on the agenda. Please fill out a speaker card and hand it to staff. Please limit your comments to 3 minutes. Pursuant to provisions of the Brown Act, no action may be taken on a matter unless it is listed on the agenda, or unless certain emergency or special circumstances exist. The WCCTAC TAC may direct staff to investigate and/or schedule certain matters for consideration at a future TAC meeting.

3. **CONSENT CALENDAR**

Estimated Time*: 9:05 AM, (5 minutes)

A. Minutes from September 8, 2022 Meeting

Recommendation: Approve as presented

Attachment: Yes

4. REGULAR AGENDA ITEMS

A. Draft Action Plan for West Contra Costa

Description: CCTA and its consultant, Placeworks, will present the Draft West County Action Plan. They are seeking feedback from the TAC and plan to bring the draft final document to the WCCTAC Board in December.

Recommendation: Provide comments.

Attachments: Yes

Presenter/Lead Staff: CCTA and its consultant, Placeworks.

Estimated Time*: 9:10 AM, (85 minutes)

B. Richmond Parkway Environmental Justice and Regional Mobility Plan - RFP

Description: Review Draft Request for Proposals (RFP) for Consulting Services for the Richmond Parkway Environmental Justice and Regional Mobility Plan. Caltrans selected WCCTAC's application for funding and is finalizing the funding agreement. WCCTAC staff prepared a draft RFP (attached) which is based on the application's proposed scope of

^{*} Estimated time for consideration is given as a service to the public. Please be advised that an item on the agenda may be considered earlier or later than the estimated time.

work. Following input from the TAC, WCCTAC staff will bring this item to its Board in October seeking authorization to release the RFP.

Recommendation: Provide comments to staff and recommend that the WCCTAC Board release the RFP.

Attachments: Yes

Presenter/Lead Staff: Leah Greenblat, WCCTAC Staff.

Estimated Time*: 10:35 AM, (20 minutes)

5. STANDING ITEMS

A. Technical Coordinating Committee (TCC) Report

Description: TCC representatives will report on the last TCC meeting.

Recommendation: None.

Attachment: No

Presenter/Lead Staff: WCCTAC's TCC Representatives & WCCTAC Staff

Estimated Time*: 10:55 AM (2 minutes)

B. Staff and TAC Member Announcements

Description: TAC members or WCCTAC staff can make general comments or announce-

ments

Recommendation: Receive update.

Attachment: No

Presenter/Lead Staff: WCCTAC Staff and TAC Members

Estimated Time*: 10:57 AM (3 minutes)

6. ADJOURNMENT

Description / Recommendation: Adjourn to the next regularly scheduled meeting of the TAC on Thursday, November 10, 2022. The next meeting of the WCCTAC Board is Friday, October 28, 2022.

Estimated Time*: 11:00 AM

- In compliance with the Americans with Disabilities Act of 1990, if you need special assistance to participate in the WCCTAC TAC meeting, or if you need a copy of the agenda and/or agenda packet materials in an alternative format, please contact Valerie Jenkins at 510.210.5930 prior to the meeting.
- If you have special transportation requirements and would like to attend the meeting, please call the phone number above at least 48 hours in advance to make arrangements.
- Handouts provided at the meeting are available upon request and may also be viewed at WCCTAC's office.

^{*} Estimated time for consideration is given as a service to the public. Please be advised that an item on the agenda may be considered earlier or later than the estimated time.

•	Please refrain from wearing scented products to the meeting, as there may be attendees susceptible to environmental illnesses. Please also put cellular phones on silent mode during the meeting. A meeting sign-in sheet will be circulated at the meeting. Sign-in is optional.

^{*} Estimated time for consideration is given as a service to the public. Please be advised that an item on the agenda may be considered earlier or later than the estimated time.



El Cerrito

WCCTAC TAC Meeting Action Minutes

Hercules

Pinole

Richmond

September 8, 2022 **MEETING DATE:**

MEMBERS PRESENT: Robert Sarmiento, Contra Costa County; Yvetteh Ortiz, El

> Cerrito; Celestine Do, BART; Sarah Kolarik, San Pablo; Sanjay Mishra, Pinole; Nathan Landau, AC Transit; Tim Rood, Hercules;

Denee Evans, Richmond

John Hoang, CCTA staff and Sasha Dansky, Mark Thomas **GUESTS:**

consultants.

STAFF PRESENT: John Nemeth, Coire Reilly, Leah Greenblat, Joanna Pallock

San Pablo **ACTIONS LISTED BY: WCCTAC Staff**

Contra Costa County

AC Transit

BART

WestCAT

ITEM	ITEM/DISCUSSION	ACTION/SUMMARY				
1.	Call to Order	The meeting was called to order at 9:04 AM				
2.	Public Comment	Dave Campbell, of Bike Eastbay, shared the news that he will be stepping down as the Advocacy Director for Bike Eastbay in the next couple of months. He introduced Robert Prince, who will be assuming his position.				
		Mr. Prince, said that he has been with Bike Eastbay for 10 years as the Education Director and that he is looking forward to working with the cities, bringing forth new ideas and developing team members.				
3.	Consent Calendar:	Yvette Ortiz, of El Cerrito, asked to have the minutes of the July 9, 2022 amended to remove				
	A. Minutes from July 9, 2022, Meeting	her from being present at the meeting. Nathan Landau moved, Sanjay Mishra seconded, and the TAC approved the Consent Calendar, with one abstention.				

ITEM	ITEM/DISCUSSION	ACTION/SUMMARY					
Regula	egular Agenda Items						
4A.	State Route 4 Corridor Vision Project	John Hoang, CCTA, and Sasha Dansky, Mark Thomas, provided an overview of the State Route 4 Vision Project. They noted that this study will build upon the previous planning project efforts and will include a review of all modes of transportation. Two points of emphasis for the study are corridor safety and freight movements. The study will also look at the operations of connecting arterial networks, as well as emerging technologies that may be implemented throughout the corridor.					
4B.	STMP Administrative Guidelines – Proposed Revisions	Leah Greenblat, WCCTAC Staff, provided detail on proposed updates to the STMP Administrative Guidelines. She stated that previous developer appeals led to a staff consideration of clarifications. She explained that she received assistance from Julie Morgan, of Fehr and Peers, to identify potential changes. The changes relate to land use designations and the appeals process. Formalizing changes to the Administrative Guidelines does not require WCCTAC Board approval.					
4C.	OBAG 3 Re-Cap	Leah Greenblat, WCCTAC Staff, was part of the review committee for the OBAG 3 funding of projects. She shared that the committee reviewed 29 projects, with 13 of those in West County. Ten of the 29 projects were nominated for funding. Her observation was that West County had a large number of project applications but with smaller funding request than others. She suggested that it may be advantageous in the future, for projects from West County have a bigger funding requests.					
Standi	ng Items:						
5A.	Technical Coordinating Committee Report	There was no TCC meeting					
5B.	Staff and TAC Member Announcements	City of Richmond-National Drive Election Event and BART-50 th Anniversary Celebration, at Lake Merritt Station.					

ITEM	ITEM/DISCUSSION	ON ACTION/SUMMARY			
6.	Adjournment	The meeting adjourned at 10:44 AM.			




·· CONNECT CONTRA COSTA ·

Planning for Tomorrow's Transportation

••••

West County Action Plan

Draft | October 2022







Draft | October 2022



Member Jurisdictions:













Acknowledgements

This Action Plan is a culmination of work between many jurisdiction and agency representatives as listed below. This list is not exhaustive of all partner agencies that assisted in formulating this plan in one form or another.¹

West Contra Costa Transportation Advisory Committee (WCCTAC)

- John Nemeth, WCCTAC
- Leah Greenblat, WCCTAC
- Coire Reilly, WCCTAC
- Joanna Pallock, WCCTAC

WCCTAC Policy Committee Members

- Chris Kelley, City of Hercules
- Dion Bailey, City of Hercules
- Norma Martinez-Rubin, City of Pinole
- Devin Murphy, City of Pinole
- Tom Butt, City of Richmond
- Jael Myrick, City of Richmond
- Eduardo Martinez, City of Richmond
- Demnlus Johnson III, City of Richmond
- Rita Xavier, City of San Pablo
- Abel Pineda, City of San Pablo
- Paul Fadelli, City of El Cerrito
- Gabe Quinto, City of El Cerrito
- John Gioia, Contra Costa County
- Federal Glover, Contra Costa County

- Jovanka Beckles, AC Transit
- H.E. Christian Peeples, AC Transit

- Lateefah Simon, BART
- Mark Foley, BART
- Maureen Powers, WestCAT
- Aleida Andrino-Chavez, WestCAT

Member Agency Representatives

- Yvetteh Ortiz, City of El Cerrito
- Melanie Mintz, City of El Cerrito
- Lori Reese-Brown, City of Richmond
- Denee Evans, City of Richmond
- Allan Panganiban, City of San Pablo
- Sanjay Mishra, City of Pinole
- Misha Kaur, City of Pinole
- Mike Roberts, City of Hercules
- Robert Reber, City of Hercules
- Jamar Stamps, Contra Costa County
- John Cunningham, Contra Costa County
- Nathan Landau, AC Transit
- Celestine Do, BART
- Ricki Wells, BART
- Rob Thompson, WestCAT

Draft October 2022 | Page i

¹ This Action Plan was funded by the Contra Costa Transportation Authority, who also provided technical assistance throughout the process. Technical consultants PlaceWorks, Fehr and Peers, and DKS Associates assisted CCTA, WCCTAC, member jurisdictions, and the WCCTAC Policy Board in plan preparation.

This page intentionally left blank.



Table of Contents

Abbreviations	
Chapter 1: Introduction	
The Measure J Transportation and Growth Management Program	
Action Plan Purpose	3
Action Plan Contents	4
Relationship of this Action Plan to the Countywide Transportation Plan	
Public Engagement for the Action Plan	
Definition of Terms	
Regional Transportation Objectives	8
Chapter 2: Current Conditions, Trends, and Travel Patterns	10
Travel Demand Modeling	10
COVID-19 Effects	
Population and Employment	
Commute Patterns and Travel Demand Forecasts	15
Safety	
Equity	
Climate Change and GHG Trends and Forecasts	
Innovation and Technology	
Conclusion: Moving Toward a Multimodal Network	
Chapter 3: Vision, Goals, and Policies	25
Vision	25
Goals	26
Action Plan Policies	27
Chapter 4: Routes of Regional Significance	28
Chapter 5: Transit	31
RTOs	
Actions	
Chapter 6: Active Transportation	
RTOs	
Actions	
/ IUUUI IU	

Chapter 7: Roadways	53
Freeway RTOs	56
Surface Roadway RTOs	58
Actions	61
Chapter 8: Safety	64
RTOs	65
Actions	69
Chapter 9: Equity	70
RTOs	72
Actions	78
Chapter 10: Climate Change	79
RTOs	
Actions	84
Chapter 11: Innovation and Technology	85
RTOs	
Actions	87
Chapter 12: Financial Outlook	89
Subregional Transportation Mitigation Program	
Actions Related to Funding	
Shared Facilities	90
Chapter 13: Procedures for Notification, Review, and Monitoring	91
Role of Regional Transportation Planning Committees	91
Circulation of Environmental Documents and Transportation Impact Studies	92
Review of General Plan Amendments	93
Schedule for Action Plan Review	
Implications for Compliance with the Measure J Growth Management Program (GMP)	
Process for Addressing RTO Exceedances	
Appendix A: Topics Considered but not Recommended for RTOs	
Appendix B: Summary of Actions	98
Appendix C: Transportation Modeling Results	106
Appendix D: RTO Measurement and Modeling Methodologies	109

Tables

Table 2-1:	Means of Transportation to Work in Contra Costa County and the West County Subregion (2019)	17
Table 2-2:	Modeled Home-to-Work Mode Share: West County Residents	18
Table 2-3:	Modeled Home-to-Work Mode Share: Jobs in West County	19
Table 2-4:	Mode Share for all Trips: West County Subregion Residents	
Figure 4-1:	West County Multimodal Corridor Map	30
Table 5-1:	Summary of Transit Regional Transportation Objectives	
Table 5-2:	Mode Used to Access West County BART Stations (2015)	
Table 5-3:	Travel Time Ratio for Autos vs Transit on Key Corridors	36
Table 5-4:	Proportion of Urbanized Land in West County with Access to High-Quality Transit	37
Table 5-5:	Number of Calendar Year 2019 Rides Provided by West County Accessible Transportation Providers	39
Table 6-1:	Summary of Active Transportation Regional Transportation Objectives	43
Table 6-2:	Proportion of West County LSBN Completed	45
Table 7-1:	Summary of Roadway and Vehicle Regional Transportation Objectives	54
Table 7-2:	Observed and Baseline Modeled Conditions: Freeways	57
Table 7-3:	Intersection LOS Definitions	
Table 7-4:	LOS for Two-Lane Roadways	60
Table 7-5:	Roadway Corridor LOS for Two-Way Roadways Outside Urban Areas	60
Table 8-1:	Summary of Regional Transportation Objectives: Safety	65
Table 8-2:	KSI Collisions by Type: West County Subregion, January 1, 2016, through December 31, 2019	68
Table 8-3: E	Bike and Pedestrian Collisions by Severity: West County Subregion, January 1, 2016 through December 31, 2019	
Table 9-1:	Summary of Equity Regional Transportation Objectives	71
Table 9-2:	Proportion of the West County LSBN That Is Complete in EPCs	72
Table 9-3:	KSI and Bike- or Pedestrian-Involved Collision Rates	74
Table 9-4:	Average Auto Accessible Jobs per Capita (30-Minute Time Shed)	75
Table 9-5:	Average Transit Accessible Jobs per Capita (45-Minute Time Shed)	75
Table 9-6:	West County EPC Acres in Relation to High-Quality Transit	76
Table 10-1:	Summary of Climate Change Regional Transportation Objectives	80
Table 10-2:	VMT per Service Population	81
Table 10-3:	Average Daily Transportation-Related GHG per Capita	82
Table 10-4:	Electric Vehicles by Subregion as of April 2021	83
	Summary of Innovation and Technology Regional Transportation Objective	
Table C-1:	Signalized Intersection Peak-Hour LOS	.106

Figures

Figure 2-1:	Contra Costa County Demographic Growth	.13
Figure 2-2:	Subregional Population Growth	.14
Figure 2-3:	Subregional Job Growth	.14
Figure 2-4:	Subregional Employed Residents	.15
Figure 2-5:	Mode Share of All Transit Trips by Subregion (2019)	.16
Figure 5-1:	Important Transit Routes in West County	.33
Figure 5-2:	West County High Quality Transit	.38
Figure 6-1:	Status of the West County LSBN	.46
Figure 6-2:	Status of Crossings at Intersections of the LSBN and Heavily Traveled Roadways	.49
Figure 7-1:	Summary of Roadway and Vehicle Regional Transportation Objectives	.55
Figure 8-1:	KSI And Bicycle or Pedestrian-Involved Collisions (2016-2019)	.67
Figure 9-1:	Status of the West County LSBN in EPCs	.73
Figure 9-2:	West County EPCs and High-Quality Transit	.77

Abbreviations

ADA Americans with Disabilities Act

BART Bay Area Rapid Transit

CBPP Countywide Bicycle and Pedestrian Plan

CCTA Contra Costa Transportation Authority

CEQA California Environmental Quality Act / NEPA environmental review process

CTP Countywide Transportation Plan

EIR Environmental Impact Report

EPC Equity Priority Communities

EV electric vehicle

GHG greenhouse gas

GMP Growth Management Program

GPA General Plan amendment

HOV high-occupancy vehicle

HOT high-occupancy toll

KSI Killed or Severely Injured

LOS Level of Service

LSBN Low-Stress Bike Network

MPH miles per hour

NOC Notice of Completion (CEQA)

NOP Notice of Preparation (CEQA)

PBT Pedestrian-Bicycle-Transit

PCI Pavement Condition Index

PDA priority development area (MTC's Plan Bay Area 2050)

RRS Routes of Regional Significance

RTOs Regional Transportation Objectives

RTPC Regional Transportation Planning Advisory Committee

SB State Senate Bill

SOV Single-Occupant Vehicle

STMP Subregional Transportation Mitigation Program

TDM Transportation Demand Management

TEP Transportation Expenditure Plan, voter-approved

TIMS Transportation Injury Mapping System (UC Berkeley SafeTREC program)

TLC Transportation for Livable Communities (Measure J Expenditure Programs 12 and 25)

TRANSPAC Central County Transportation Planning Advisory, Partnership, and Cooperation

Advisory Committee

TSM Transportation Systems Management

ULL Urban Limit Line

VMT vehicle miles traveled

WCCTAC West Contra Costa Transportation Advisory Committee

ZEV zero-emission vehicle



Chapter 1: Introduction

This document is the Action Plan covering the incorporated and unincorporated communities throughout the West County subregion of Contra Costa County, prepared in compliance with the voter-approved Measure J Growth Management Program of the Contra Costa Transportation Authority (CCTA). This chapter provides background information about CCTA, Measure J, the Growth Management Program, and this Action Plan.

The Measure J Transportation and Growth Management Program

In November 2004, Contra Costa voters approved the renewal of the original Measure C Transportation Improvement and Growth Management Program (GMP) — a half-cent sales tax to fund transportation projects and programs—with a new ballot measure called Measure J. Measure J, which began expenditure implementation in April 2009, is anticipated to generate approximately \$2 billion (in 2008 dollars) over a 25-year period through 2034.

Measure J continues Contra Costa's innovative GMP that was originally adopted with Measure C, which voters approved in 1988. The goals of the GMP are as follows:

- Ensure that new residential, business, and commercial growth pays for the facilities required to meet the demands resulting from that growth.
- Require cooperative transportation and land use planning among local jurisdictions.
- Support land use patterns in Contra Costa County that make more efficient use of the transportation system, consistent with the general plans of local jurisdictions.
- Support infill and redevelopment in existing urban and brownfield areas.

To receive its share of local street maintenance and improvement funds and to become eligible for Transportation for Livable Communities (TLC) funds, a local jurisdiction must be found to be in compliance with the GMP, which requires each jurisdiction to comply with the following activities:

- Adopt a Growth Management Element as part of its general plan that outlines how the jurisdiction will comply with the other requirements in this list.
- **Adopt a local and regional Development Mitigation Program** that ensures new growth, remodel, and reuse projects pay for their share of the costs associated with that growth.
- Participate in an ongoing, cooperative, multi-jurisdictional planning process with other jurisdictions and agencies in Contra Costa to create a balanced, safe, and efficient transportation system and to manage the impacts of growth.
- Address housing options and demonstrate reasonable progress in providing housing options for people of all income levels in a report on the implementation of actions outlined in the adopted housing element.
- **Develop a five-year Capital Improvement Program** outlining the capital projects needed to meet the goals of the local jurisdiction's general plan.
- Adopt a Transportation Systems Management (TSM) Ordinance or Resolution conforming to CCTA's model TSM Ordinance or Resolution and promotes carpools, vanpools, and park and ride lots.
- Adopt a voter-approved Urban Limit Line (ULL) complying with the countywide, voter-approved ULL or the local jurisdiction's voter-approved ULL.

Among these elements, preparing an Action Plan at the subregional level is included under the requirement to "Participate in an Ongoing, Cooperative, Multi-jurisdictional Planning Process." The specific requirements of this element, as defined in Measure J, are as follows:

Each jurisdiction shall participate in an ongoing process with other jurisdictions and agencies, the Regional Transportation Planning Committees (RTPCs) and the Authority to create a balanced, safe, and efficient transportation system and to manage the impacts of growth. Jurisdictions shall work with the RTPCs to:

Identify Routes of Regional Significance (RRS) and establish Regional Transportation
 Objectives (RTOs) for those routes and actions associated with achieving those objectives.

- Apply the Authority's travel demand model and technical procedures to the analysis of General Plan Amendments (GPAs) and developments exceeding specified thresholds for their effect on the regional transportation system, including on Action Plan objectives.
- Create a development mitigation program.
- Assist with development of other plans, programs, and studies to address other transportation and growth management issues.

In consultation with the RTPCs, each jurisdiction shall use the travel demand model to evaluate changes to local General Plans and the impacts of major development projects for their effects on the local and regional transportation system and the ability to achieve the RTOs established in the Action Plans.

Jurisdictions shall also participate in the Authority's ongoing countywide transportation planning process. As part of this process, the Authority shall support countywide and subregional planning efforts, including the Action Plans for RRS, and shall maintain a travel demand model. Jurisdictions shall help maintain the Authority's travel demand modeling system by providing information on proposed improvements to the transportation system and planned and approved development within the jurisdiction."²

A separate Action Plan is prepared and adopted for each of the five subregions in Contra Costa. The West County subregion, which is the subject of this Action Plan, encompasses the incorporated jurisdictions of El Cerrito, Richmond, San Pablo, Pinole, and Hercules as well as unincorporated portions of western Contra Costa County.

CCTA is responsible for accepting the adopted Action Plans created in each subregion for inclusion in the Countywide Transportation Plan (CTP), and for evaluating whether each jurisdiction fully complies with the GMP.³

Action Plan Purpose

The purpose of the Action Plans is for each RTPC to work cooperatively together to establish overall goals, identify RRS, create a set of performance measures (now called "regional transportation objectives," or RTOs), and establish a set of actions that will support achievement of the RTOs.

Action Plans are required to be prepared by the RTPC for each subregion of Contra Costa County (West; Central; East; Lamorinda; and the Tri-Valley, which includes a portion of Alameda County). CCTA is responsible for funding this effort and for coordinating and coalescing the individual Action Plans from each RTPC together to form the foundation of the CTP.

Draft

² Measure J: Contra Costa's Transportation Sales Tax Expenditure Plan, Contra Costa Transportation Authority, July 21, 2004, pp. 24–25.

³ The Contra Costa TLC Program funds transportation enhancement projects in urban, suburban, and rural communities to support a balanced transportation system, create affordable housing, and make Contra Costa's communities more pedestrian, bicycle, and transit friendly.

Action Plan Contents

The West County Action Plan contains the following components:

- Introduction (Chapter 1), which outlines the Measure J GMP and the purpose of this document.
- Current Conditions, Trends, and Travel Patterns (Chapter 2), which assesses long-range land use and population changes and their anticipated impact to the transportation system.
- Vision, Goals, and Policies (Chapter 3) describes the overall vision and goals of the Action Plan, and identifies the RTOs that are applied to each Regional Route of Significance.
- Routes of Regional Significance (Chapter 4) maps and describes the multimodal corridors known as Routes of Regional Significance in West County.
- **Transit (Chapter 5)** identifies the policies, RTOs, and Actions related to transit service.
- Active Transportation (Chapter 6) identifies the policies, RTOs, and Actions related to active transportation.
- Roadways (Chapter 7) identifies the policies, RTOs, and Actions related to roadways.
- **Safety (Chapter 8)** identifies the policies, RTOs, and Actions related to transportation safety.
- **Equity (Chapter 9)** identifies the policies, RTOs, and Actions related to transportation equity.
- Climate Change (Chapter 10) identifies the policies, RTOs, and Actions related to climate change and transportation.
- Innovation and Technology (Chapter 11) identifies the policies, RTOs, and Actions related to innovation and new technology.
- Financial Outlook/ (Chapter 12) includes funding and multi-jurisdictional planning information.
- Procedures for Notification, Review, and Monitoring (Chapter 13) includes project notification procedures and the process for general plan review.

Chapters 5 to 11 includes the RTOs for each mode or topic, and a list of actions that are needed to achieve the RTO targets and to implement other goals and policies of this Plan. A consolidated list of actions for all chapter topics in this Action Plan can be found in Appendix B.

Relationship of this Action Plan to the Countywide Transportation Plan

This update of the West County Action Plan has been prepared concurrently with and in conjunction with updates being performed to the other four subregional Action Plans and utilizes a comprehensive approach that ensures the critical components of each Action Plan are similar to one another, with variations, as needed, to address the unique traits of West County and the other subregions. All five Action Plans will inform the policies and actions that will be later adopted in the CTP.

Public Engagement for the Action Plan

Extensive public outreach was conducted with the Contra Costa County community as part of the Action Plan update process. Both in-person and on-line outreach occurred during the March and April 2022 period. Outreach events in West County included two (2) in-person pop-up events, one virtual workshop, in addition to conducting an online community survey. At each outreach event and on the online community survey, participants were asked three questions:

- What do you think transportation should look like in the future?
- What can we do to help you with your transportation needs?
- What is your bright idea for improving transportation in the County?

Of the 704 comments received during this public outreach effort, 12 percent of the responses were specific to the West County subregion, and the remainder were either general to the county as a whole or to any of the other four subregions. Feedback regarding the West County subregion focused on providing safe and adequate roadways, transit improvements, active transportation improvements, and the general safety of all modes. Comments expressed a desire for:



- Expansion of well-maintained, continuous, protected, safe, calm bicycle networks that cross cities, especially connecting to waterfront destinations and regional routes.
 - waterfront destinations and regional routes, with safe and easy freeway crossings.
- Implementation of traffic-calming measures.
- Improvements to transit access for those with mobility needs.
- Creation of dedicated bus lanes on arterial routes between Alameda County and Contra Costa County.
- Improvements to timed/coordinated service between BART, Amtrak, and various bus agencies to serve long-distance and regional travel.
- Enhanced safety, comfort, and efficiency of transit service.
- Increase frequency of BART.
- Improvements to streetlight issues throughout Richmond, replace traffic lights, and fix potholes and paving issue areas.
- Infrastructure improvements to specific roadways, including San Pablo Ave, Cutting Blvd, Central Ave, Canal Blvd, and 15th Street.

Input received from this outreach effort provided CCTA, its consultants, and West County jurisdictions additional feedback to understand community priorities for consideration in the Action Plan update and the update of the CTP.



Definition of Terms

This Action Plan uses several terms to describe specific components of the Action Plan. These terms and their definitions are listed below.

- Goal: A statement that describes, in general terms, a condition or quality of service desired.
- **Policy:** A statement that guides action and overall direction. Decisions regarding investments, program development, and development approvals are based on these policies.
- Route of Regional Significance (RRS): RRS are roadways, transit facilities, and active transportation facilities that connect two or more subareas of Contra Costa; cross county boundaries; carry significant through traffic; and/or provide access to a regional center, a regional highway, or a transit facility. They are also routes for which entities in the subregion want to share regional responsibility with neighboring jurisdictions. Routes of Regional Significance provide vital connections that support economic and recreational activities throughout the county.
- Regional Transportation Objective (RTO): RTOs are specific, quantifiable objectives that describe a desired level of performance for a component of the transportation system. They were referred to as Multimodal Transportation Service Objectives (MTSOs) in the 2009 and 2017 Action Plans, but have been renamed because they cover more topics than individual modes, and because not all of them refer to service levels. An RTO consists of a "metric" and a "standard." More information on RTOs is at the end of this chapter.
- **Metric:** The unit by which an RTO is measured, such as "level of service," "delay index," or "vehicle miles traveled per capita."
- **Standard:** The level or increment of a metric that is required by an RTO. For example, the standard for level of service might be 'D', and the standard for vehicle miles traveled (VMT) per capita might be "20 miles per person per day."
- **Action:** Actions are the specific programs or projects that are recommended for implementation to meet the RTOs in the Action Plan. The responsibility of implementing the actions may fall to an individual local jurisdiction, to the RTPC as a whole, to CCTA, or to another agency such as Caltrans or BART. Actions are either "projects" or "programs" (defined below).
- **Project:** Projects are actions that involve the development, structural modification, or redevelopment of infrastructure, commercial uses, industrial uses, residential uses, or other properties. Projects may include clearing or land grading, improvements to existing structures, construction activities, and other activities requiring physical construction.
- Program: Programs are actions that do not involve construction but instead involve education, research, funding, or other non-construction activities. Like projects, they are carried out in response to an adopted policy to achieve a specific goal or objective.

Regional Transportation Objectives

Historically, Action Plans have included MTSOs, which were quantifiable objectives that the RTPCs would use to track progress in implementing the Action Plan. In this Action Plan, the MTSOs have been rebranded as "regional transportation objectives" and now include topics based on modes and new objectives such as safety, equity, climate change, and innovation and technology.


CCTA's Growth Management Program Implementation Guide defines the topics that must be covered in Action Plans, but also gives each RTPC significant flexibility in choosing RTOs for its Action Plan. As long as the objective is quantifiable and includes a time frame for achievement of the objective, it can be proposed for inclusion in the Action Plan. Selection of the RTOs was based in part on whether the objective could be easily measured through observation and/or forecast through use of the Countywide Travel Demand Model.

There are a total of 27 RTOs identified in this Action Plan, listed below. These RTOs are summarized in tables and described in detailed in Chapters 5 through 11. Refer to Appendix A to see topics that were considered but not recommended for RTOs.

- Transit RTO-1: Transit Mode Share. Increase the mode share of transit trips in the subregion.
- Transit RTO-2: Mode Share to BART. Increase the number of riders who access BART using means other than automobiles, including transit and active transportation.
- **Transit RTO-3: Transit Trip Time.** Optimize peak hour and peak direction travel time for transit as compared to automobile travel time for the same trip.
- Transit RTO-4: High Quality Transit Access. Increase the proportion of urbanized land area in the subregion served by high quality transit.
- **Transit RTO-5: Paratransit Access.** Increase the number of rides by paratransit programs.
- Active Transportation RTO-1: Increase Active Transportation Mode Share. Increase the mode share of bicycling and walking in the subregion.
- Active Transportation RTO-2: Low-Stress Bike Network. Increase the proportion of the countywide low stress bike network completed in the subregion.
- Active Transportation RTO-3: Unprotected Trail Crossings. Eliminate the number of locations where the low-stress bike network has an unprotected crossing of a heavily traveled vehicle route.
- Roadways RTO-1: Freeway Delay Index. Maintain peak-hour delay index on select freeway segments.
- Roadways RTO-2: Freeway Buffer Index. Maintain peak-hour freeway segment buffer index on select freeway segments.
- Roadways RTO-3: Intersection LOS. Maintain peak-hour LOS at selected intersections in urban areas.
- Roadways RTO-4: Roadway Segment LOS. Maintain peak-hour segment LOS on selected two-lane roadways outside of urban areas.
- Safety RTO-1: KSI Collisions. Eliminate killed or severely injured (KSI) collisions in the subregion.

- Safety RTO-2: Active Transportation Collisions. Eliminate collisions in the subregion that involve users of active transportation.
- Safety RTO-3: Active Transportation Collisions Near Schools. Eliminate active transportation collisions within 500 feet of a school.
- **Equity RTO-1: EPC Low-Stress Bike Network Completion.** Ensure that the proportion of the countywide LSBN that has been completed in the subregion is equal to or greater than the proportion completed in the subregion as a whole.
- **Equity RTO-2: Collisions in EPCs.** Ensure that the proportion of KSI and active transportation-involved collisions in EPCs in the subregion is equal to or less than the proportion of the subregion's population living in EPCs.
- **Equity RTO-3: EPC Job Access: Driving.** Ensure that the number of jobs that can be reached by EPC residents with a 30-minute drive is equal to or greater than the number of jobs that can be reached with a 30-minute drive by all residents in the subregion.
- **Equity RTO-4: EPC Job Access: Transit.** Ensure that the number of jobs that can be reached by EPC residents with a 45-minute transit trip is equal to or greater than the number of jobs that can be reached with a 45-minute transit trip by all residents in the subregion.
- Equity RTO-5: EPC Access to High Quality Transit. Ensure that the proportion of urbanized EPC land area in the subregion served by high-quality transit is equal to or greater than the urbanized land area served by high-quality transit in the subregion as a whole.
- Climate Change RTO-1: SOV Mode Share. Reduce the mode share of single-occupant vehicles in the subregion.
- Climate Change RTO-2: Carpool Mode Share. Increase the mode share of carpooling in the subregion.
- Climate Change RTO-3: Vehicle Miles Traveled. Reduce vehicle miles traveled per capita in the subregion.
- Climate Change RTO-4: Greenhouse Gas Emissions. Reduce transportation greenhouse gas emissions per capita in the subregion.
- Climate Change RTO-5: Zero Emission Vehicles. Increase ownership of zero-emission vehicles in the subregion.
- **Technology and Innovation RTO-1: Signal Interconnect Project.** Complete the project to upgrade traffic signals to regional ethernet and/or fiber optic interconnection.

Chapter 2: Current Conditions, Trends, and Travel Patterns



This chapter documents existing transportation conditions in West County. These conditions are the basis for formulation of this Action Plan and include description of baseline and projected transportation conditions for West County and the entire county. This information helps CCTA and the subregion to understand patterns in the transportation system and to make informed decisions on how to improve the system over time, as is the goal of this Action Plan.

Travel Demand Modeling

Forecasts of future population and employment growth in West County, as well as projections of future travel demand on major West County transportation facilities, are drawn from the most recent available regional Travel Demand Model maintained by the Authority. This four-step, trip-based model was most recently revalidated to a 2018 base year. The version of the CCTA model applied for this analysis accommodates a 2050 horizon year and incorporates enhanced traffic assignment procedures for freeway express lanes.

For the Action Plan update, land use inputs for the horizon year of 2050 were based on the Metropolitan Transportation Commission's (MTC) Plan Bay Area's 2050 projections for Contra Costa County and Alameda County's portion for the Tri-Valley area. The transportation network assumptions for the Baseline 2050 scenario are derived from the latest CCTA Transportation Expenditure Plan (TEP) No Build scenario, to reflect only already-programmed improvements. In addition to the TEP projects, some additional express lanes are assumed on Interstate (I-) 680, and the extension of the Bay Area Rapid Transit (BART) service to Livermore was removed.

COVID-19 Effects

The Action Plan update process began in the summer of 2021, amid the COVID-19 pandemic. Though COVID-19 cases peaked nearly two years ago, from November 2020 to February 2021, COVID-19 impacts have been consistently present since March 2020. Specifically, shelter-in-place orders implemented by the Contra Costa County Health Officer and the State of California in March 2020 changed travel behavior significantly throughout the county and beyond. Commuters who were able to work remotely began to do so, recreational trips diminished, and our roadways were empty. As the pandemic slowed and mandates shifted, travel demand returned, but it is different than it was prior to the pandemic. These shifts in travel demand are important to acknowledge in the Action Plan update due to the uncertainties that the pandemic has produced.

Blue Ribbon Transit Recovery Task Force

The Blue Ribbon Transit Recovery Task Force is a 32-member group created to assist MTC to further understand the scale of the COVID-19 crisis and how it impacts the transit systems in the Bay Area. The task force helped develop Bay Area Transit Transformation Action Plan to reshape the region's transit system into a more connected, efficient, and user-focused mobility network across the entire Bay Area.

In September 2020, CCTA undertook a study to understand various effects on travel behavior resulting from COVID-19.⁴ This study was intended to develop near-term mitigation measures to address post-COVID-19 impacts on anticipated traffic congestion in Contra Costa County. The study looked at data from March 2020 through June 2020 and showed that vehicle traffic volumes recovered after an initial decline and that transit ridership declined and remains low. CCTA also analyzed vehicle occupancy, unemployment, remote work rates, and BART data to predict traffic changes in the county. The analysis concluded that with an expected increase in the employment rate and a decrease in remote work, traffic volumes along Contra Costa corridors during peak conditions are expected to be higher than prior to COVID-19. The region should continue to track traffic trends to figure out what types of investments could address future changes.

The 2020 CCTA COVID report found that about 35 percent of employees in Contra Costa County were working from home at the peak of the pandemic. That number is expected to decrease to 25 percent with no mitigation to maintain work-from-home, or 30 percent with mitigation. As the effects of COVID-19 linger, it is unclear if work-from-home will remain as prevalent, in part dependent on whether employers update current work-from-home policies.

⁴ CCTA, Impacts of COVID-19 on the Contra Costa Transportation System, September 2020.

Despite an initial decrease in vehicle traffic in 2020, Contra Costa County traffic volumes exceeded prepandemic levels by 4 percent as of July 2021. However, not all of the re-emerged traffic is for work purposes, as people have spread out the times during which they drive, including midday and weekends. In addition, the total number of vehicle collisions dropped in Contra Costa County, but fatalities have increased. It's noted that the trend in increased fatalities is occurring throughout the United States and is not a phenomenon specific to Contra Costa.



CCTA's COVID-19 report shows that transit ridership experienced a serious decline, with BART, County Connection, and Tri-Delta losing high proportions of riders in the county. BART reduced service and hours from March 2020 until early 2022, including a 9:00 pm closing time for the first seven months of 2021. By February 2022, BART restored service hours to pre-COVID levels. According to BART's Monthly Ridership Report,⁵ as of July 2022, although ridership is recovering, average weekday ridership is only 32 percent of pre-COVID levels. Some bus service in the Bay Area, especially AC Transit, showed a faster recovery than rail. The

CCTA report concludes that even if the increase of people working from home is higher than pre-COVID conditions, overall congestion is likely to increase if transit ridership continues to be less than the pre-COVID levels.

One outcome of the pandemic is higher demand for bicycle and pedestrian facilities, public spaces for outdoor activities, and car-free streets. Regional residents have a newfound appreciation for the outdoors with an increase in visits to public parks. Cities across the country, including the Bay Area, have embraced car-free, or slow, streets. Berkeley, for example, closed north Telegraph Avenue to cars indefinitely in June 2022. In addition, businesses expanded parklets and patios to limit exposure to COVID-19 and have consequently changed how many public rights-of-way now operate.

Due to the impact of COVID-19 on the transportation system, the Action Plan update process relies on pre-pandemic data for all traffic modeling in the CCTA Travel Demand Model. CCTA utilizes 2019 as the Action Plan base year, and used 2020, 2040, and 2050 population and employment data to interpolate and forecast for future years. A base year of 2018 was used because the impacts of the COVID-19 pandemic could skew analysis results due to constant fluctuations in travel behavior. While the direct impacts of the COVID-19 pandemic are not reflected in the Action Plan, CCTA hopes that the next update of the Action Plans is able to account for the "new normal" of travel behavior once a consistent behavior emerges in the coming years.

_

⁵ BART, Monthly Ridership Report, July 2022, https://www.bart.gov/sites/default/files/docs/202207%20MRR.pdf.

Population and Employment

Countywide forecasts for population, employed residents, and jobs condition are shown in Figure 2-1, which shows a downward trend of population and employed residents occurred between 2018 and 2020 due to the COVID-19 pandemic. Projecting beyond 2020, all three categories are expected to follow fairly similar growth patterns.

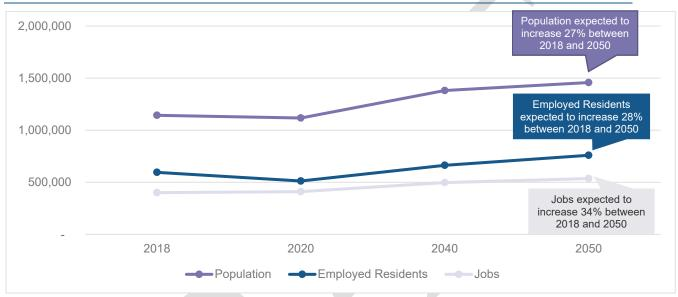


Figure 2-1: Contra Costa County Demographic Growth

The five subregional forecasts for population growth between 2018 and 2050 are shown in Figure 2-2. West County population, represented by the purple line, population is projected to grow at a fairly modest rate (16 percent between 2018 and 2040); by 2050, West County is anticipated to be home to about 309,913 people, a lower population than Central County, East County, and Tri-Valley but a much larger population than the Lamorinda area.



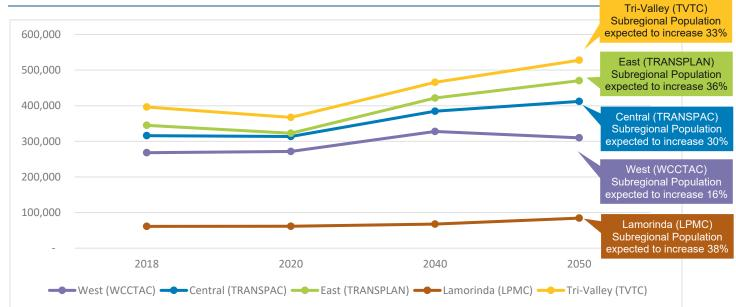


Figure 2-2: Subregional Population Growth⁶

Subregional forecasts for employment growth between 2018 and 2050 are shown in Figure 2-3. As shown in the previous graph, West County is represented by the purple line. Countywide, jobs are expected to grow faster than population, and West County is projected to experience significant employment growth of 73 percent between 2018 and 2050, more than any other subregion.

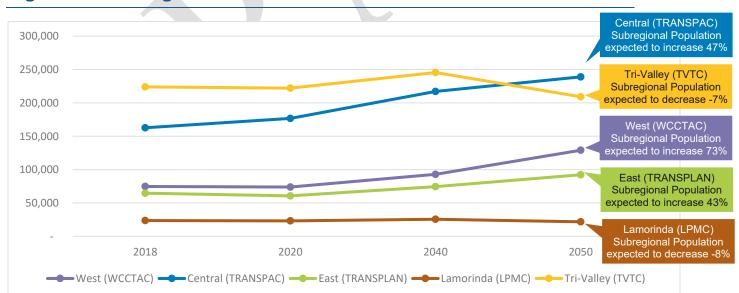


Figure 2-3: Subregional Job Growth

Draft

⁶ The projected decline in West County population is a result of a disconnect between Plan Bay Area 2050 projections and the population projections previously assumed for 2040 in the CCTA Travel Demand Model.

Subregional forecasts for employed residents are shown in Figure 2-4. Again, West County is represented by the purple line. Countywide, the percentage of employed residents is expected to grow more similar to population than to jobs, with West County projected to experience 17 percent growth of employed residents of between 2018 and 2050, the lowest of any other subregion.

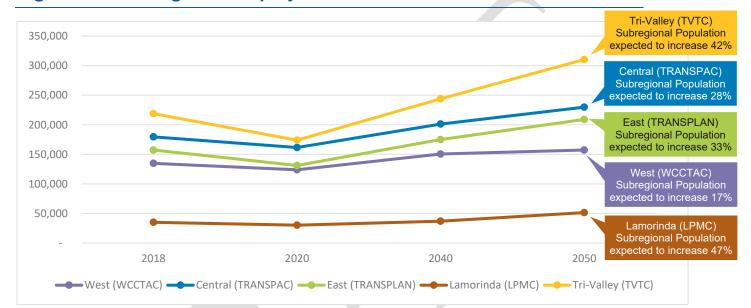


Figure 2-4: Subregional Employed Residents

Commute Patterns and Travel Demand Forecasts⁷

The regional Travel Demand Model was applied to generate estimates of the future traffic volumes expected on major roadways throughout the county. As with all subregions in the county, traffic volumes throughout West County are anticipated to increase each year as the local population continues to grow.

Countywide Mode Share

Each of the five CCTA subregions is geographically and socioeconomically unique. Some subregions have more dense, urban development that is quite conducive to transit and active transportation, and others are suburban or have hilly geographies that make transit and active transportation less viable. For instance, West County is relatively flatter than the Lamorinda subregion. Further, West County jurisdictions are more urban than subregions like East County. Therefore, the mode share for each form of transportation varies between subregions, as illustrated in Figure 2-5.

Draft

⁷ It should be noted that the model results shown in this chapter are intended to give an idea of the order-of-magnitude changes in traffic volumes anticipated across the region; much more detailed and refined studies would be undertaken for any specific project.

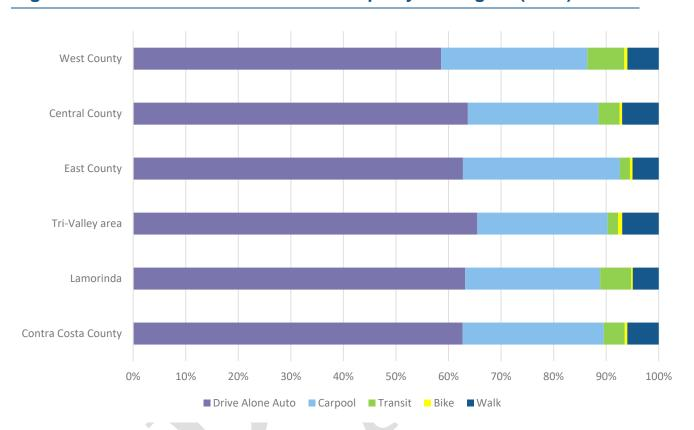


Figure 2-5: Mode Share of All Transit Trips by Subregion (2019)

Modeled Mode Share

Understanding mode share and how to shift it is key to changing the transit system and the active transportation system, and to curbing the transportation system's impact on climate change. The modeled and forecast mode shares are derived from CCTA's trip-based travel demand model. It is important to note that this model does not account for shifts in travel patterns that emerged in response to the COVID pandemic and that may carry forward into the future. Therefore, the forecast results do not reflect increased rates of remote work that have occurred for some jobs.8 Also note that the mode shares for the active transportation modes only reflect trips that are made primarily by biking or walking. Walking or biking to reach transit stops is not counted as a separate active transportation trip but only as a transit trip.

⁸ Jobs, such as service jobs or healthcare, can only occur in person. However, many online-based jobs that are typically considered to be "white collar" jobs are able to be conducted remotely. As mentioned in the COVID-19 Effects section, only some of the online-based jobs that experienced a shift to remote work during the Pandemic will remain that way. A future update of the West County Action Plan can better understand the rate of postpandemic remote work and the impact it has on mode share.

Reported Current Commute Mode Share

The American Community Survey estimates, published by the Census Bureau, report the number of work trips by mode. An estimated mode share based on this data is shown in Table 2-1, which shows the commute mode share for Contra Costa County and the West County subregion. As shown in Table 2-1, in 2019, about 79 percent of the work trips in Contra Costa County are made by automobile, either driving alone or by carpool, compared with 78 percent in the West County subregion, which shows a higher share by carpooling.

Table 2-1: Means of Transportation to Work in Contra Costa County and the West County Subregion (2019)

	Contra Costa County			West County Subregion					
Mode	Estimate	Margin of Error	Percentage Mode Share	Estimate	Margin of Error	Percentage Mode Share			
Total:	544,376	±3,447		133,436	±3,074				
Car, truck, or van - drove alone	367,467	±3,409	68%	85,367	± 2,435	64%			
Car, truck, or van - carpooled	62,385	±2,486	11%	18,606	±1,123	14%			
Public transportation (excluding taxicab)	59,068	±1,981	11%	17,726	± 1,011	13%			
Taxicab, motorcycle, bicycle, walked, or other means	19,344	±2,462	4%	4,556	± 641	3%			
Worked from home	36,112	±1,310	7%	7,179	±607	5%			

Source: American Community Survey 5-Year Estimates, Table B08301.

Modeled Commute Mode Share

Mode shares for home-to-work trip purpose have been calculated based on the residence location (Table 2-2) or the work location (Table 2-3). These tables report mode shares for both West County and Contra Costa County as a whole. The modeling results show that most work trips by West County residents are made by automobile, specifically driving alone. West County's transit mode share for work trips is higher than the county's, reflecting the availability of BART service. Active transportation trips account for a very small portion of commute trips made by West County residents. (Note that the bicycle mode share only reflects trips made by bicycle from beginning to end and does not count access trips to and from transit stops.)

The mode shares for West County commuters are projected to remain similar to existing, with modest decreases in the drive-alone auto and transit mode shares and increases in carpool, bike, and walk shares. These shifts reflect the currently planned levels of transit service (e.g., BART to San Jose by 2040) and the projected population and employment distribution of 2050.

Commuters to jobs in West County predominantly use the automobile modes to get to work, especially



driving alone. Transit and active transportation account for very small shares of this market. Commute mode shares are predicted to remain much the same by 2050, with a moderate increase in the transit mode share.

Table 2-2: Modeled Home-to-Work Mode Share: West County Residents

	Contra Costa County		West County		
	2019	2050 Baseline	2019	2050 Baseline	
Drive Alone Auto	72%	70%	63%	62%	
Carpool	14%	15%	14%	16%	
Transit	12%	13%	21%	20%	
Bike	0.3%	0.5%	0.3%	0.7%	
Walk	1.4%	2%	1.4%	2%	

Source: CCTA travel demand model and DKS Associates.

Note: Mode shares calculated with home-based work person trip ends at the production (home location) zone. Totals may not add due to rounding.

Table 2-3: Modeled Home-to-Work Mode Share: Jobs in West County

	Contra Costa County		West County		
	2019	2050 Baseline	2019	2050 Baseline	
Drive Alone Auto	83%	79%	78%	72%	
Carpool	12%	13%	14%	16%	
Transit	3%	4%	5%	8%	
Bike	0.4%	0.7%	0.4%	0.9%	
Walk	2%	3%	3%	3%	

Source: CCTA travel demand model and DKS Associates.

Note: Mode shares calculated with home-based work person trip ends at the attraction (work location) zone. Totals may not add due to rounding.

Mode Share for All Trip Purposes

Table 2-4 reports the mode share calculated for all trip purposes in the CCTA travel demand model—from home to work, shopping, social/recreation, grade school, high school, and college as well as trips not starting from home. The modeling results show that most trips are currently made by automobile, with transit and active transportation modes accounting for less than 14 percent of all trips.

By 2050, the mode shares are expected to remain similar to existing conditions, with a moderate increase in drive-alone share, decrease in transit share, and a moderate increase in the walk mode share.

Table 2-4: Mode Share for all Trips: West County Subregion Residents9

	Contra Costa County		West County		
	2019	2050 Baseline	2019	2050 Baseline	
Drive Alone Auto	63%	63%	59%	62%	
Carpool	27%	28%	28%	26%	
Transit	4%	3%	7.1%	5%	
Bike	0.5%	1%	0.6%	0.5%	
Walk	6%	6%	6%	7%	

Source: CCTA travel demand model and DKS Associates.

Note: Totals may not sum, due to rounding.

⁹ Note that projections in Table 2-4 are anticipating mode share shifts based on the CCTA Travel Demand Model and already planned for and/or funded projects. Therefore, some modes such as carpooling, transit, and bike are projected to decrease through 2050. This projection does not take into account the improvements adopted in this Action Plan, therefore, the 2050 share of these modes is anticipated by West County jurisdictions to be higher than reported in Table 2-4.

Transit

West County is heavily connected via public transportation, especially along the western edge of urbanized land in the subregion. Forms of public transportation include Amtrak rail and BART rail, one existing and one proposed ferry station, and several dozen bus routes. Several bus services transport residents and workers into and out of the subregion and the county. WestCAT service links riders to Central County, and AC Transit runs between Alameda, Solano, and Contra Costa counties through the West County subregion. Several other providers, including Golden Gate Transit, Fairfield and Suisun Transit, SolTrans, and Vine Transit, link West County to neighboring counties, including Alameda, Solano, and Marin counties. See Chapter 5, Transit, Figure 5-1 for a map depicting these routes and facilities.

Supporting Transit with a New Transit Center

The City of Hercules is in the process of developing the Regional Intermodal Transit Center in a convenient waterfront location along Bayfront Boulevard near Refugio Creek. The development would add 1,300 residential units as well as commercial, office, and livework spaces. When complete, the station will be the only place on the West Coast with a single connection point to bus, transit, rail, and ferry, and it will be one of the largest transit-oriented developments in California.

The existing 2017 West County Action Plan and the CTP resulted in several positive transit system programs and developments. These include but are not limited to the continuation of the student bus pass program, completion of the Richmond Ferry project and future operations, and additional funding for various bus facilities.

As discussed in the beginning of Chapter 2, the COVID-19 pandemic caused a decrease in use of public transportation that is still reverberating throughout Contra Costa County. In 2019, West County transit trips accounted for just over 7 percent of all trips in the subregion, the highest of any Contra Costa County subregion. The long-term behavior change that the COVID-19 pandemic may cause in terms of transit ridership is unknown. However, it is the goal of this Action Plan to increase transit ridership to meet, then exceed pre-pandemic levels. See Chapter 5, Transit, for more information on objectives and actions to achieve this goal.



Active Transportation Facilities

The existing West County active transportation network includes abundant low stress facilities, Class I or IV, along the bay shoreline and adjacent to several major thoroughfares. These facilities, in conjunction with a network of non-low stress facilities, Class II and III, offer opportunities for both recreational and commute bike and pedestrian traffic to traverse the subregion. See Chapter 6, Active Transportation, Figure 6-1, for a map depicting these routes and facilities.

The existing 2017 West County Action Plan and the CTP resulted in several successful bike and pedestrian projects, including but not limited to the Ferry to Bridge project linking the Richmond-San Rafael Bridge with the newly opened Richmond

Active Transportation

Active transportation is the movement of people or goods through nonmotorized means, usually through human activity like walking, pedaling, or rolling. It is essential for the reduction of carbon emissions, improving public health through physical activity, and increasing ADA-accessible spaces. Forms of active transportation can include shared and privately owned micromobility devices, standard or electric bicycles, wheelchairs and more.

Ferry Station, and improvements and completion of several gaps in the network, including the Yellow Brick Road, the Richmond Wellness Trail, the Point Molate Bay Trail, the Riverside Avenue Pedestrian Crossing, and the Marina Bay Parkway Undercrossing (Bradley Moody Memorial).

Despite the installation of these facilities, bike and pedestrian travel modes remain low, accounting for just under 7 percent of all West County trips in 2019. See Chapter 6, Active Transportation, for more information on objectives and actions to achieve bike and pedestrian goals.

Roadways

The West County roadway network is the most comprehensive travel network in the county and provides facilities for both automobile and non-automobile travel. Major facilities include I-80 and I-580 that link West County to Solano and Marin counties, SR-4 that links West County to Central and East County subregions, State Route 123 as San Pablo Avenue, and various roads that serve local and regional traffic. See Chapter 7, Roadways, Figure 7-1, for a map depicting these routes and facilities.

Although there have been various capacity improvements to local roadways in the past decades, traffic congestion continually gets worse as population and development increase. Additionally, as described in the beginning of Chapter 2, the impacts of the COVID-19 pandemic on the transportation network, mainly roadways, is ongoing and the future of congestion on these roadways is uncertain. It is estimated that approximately 86.5 percent of trips in West County are made by vehicle, either solo or as a carpool. This percentage translates to 23.5 VMT per capita in the subregion. The roadway and vehicle goals in this Action Plan aim to decrease both the mode share of single-occupancy vehicles and the VMT while increasing the carpooling mode share. See Chapter 7, Roadways, for more information on objectives and actions to achieve these roadway and vehicle goals.

Safety



Safety is a foundational consideration of the transportation system, which affects the lives and well-being of all West County residents, and for all modes of transportation, because collision and severe injury can happen if a Safe System Approach to redundancy in infrastructure design is not constructed. Collisions that result in death or severe injury may increase proportionally as population increases, particularly without a Safe System Approach, major improvements to infrastructure, and programming focused on improving safety for all, with a focus on vulnerable users including youth, seniors, people walking, and people bicycling. However, this Action Plan includes goals, RTOs, and actions that will reduce and eventually eliminate collisions resulting in death or severe injury, per the Authority's adopted core principles of Vision Zero. 10 Vision Zero is a strategy to eliminate all fatalities and severe injuries that result from traffic collisions. The Vision Zero approach views transportation-related fatalities as preventable, not inevitable, and relies on multi-disciplinary collaboration that is informed by data and is focused on equity. CCTA and their member jurisdictions and partners are committed to the Vision

Zero approach and to a Safe System Approach that will enhance the existing transportation network and leverage future projects to ensure a safe environment for all.

If accompanied by a Safe System Approach to public right-of-way design and construction, intelligent transportation technologies can improve safety through vehicle technology deployment, such as connected/autonomous vehicles, smart traffic signals with bicyclist and pedestrian detection, and physical improvements such as roadway design, physically separated active transportation infrastructure, connectivity, broader educational outreach, training, and ongoing professional development. The importance of our community's safety of people traveling will increase as mobility increases, most often along shorter trips. Safety is a top priority of the Action Plan. See Chapter 8, Safety, for more information on objectives and actions to achieve these safety goals.

Equity

Residents in and from low-income communities are disproportionately burdened by air pollution, traffic congestion, risks to individual and public health, and limited access to services such as healthy food, banking, health services, parks, schools, and other important locations that support a healthy and prosperous lifestyle. These inequities are partially due to lack of access to essential goods and services, lack of proximity to transportation options, and inability to own a vehicle (let alone upgrade to an electric or hybrid vehicle). These inequities are important to consider within the transportation

¹⁰ CCTA codified Vision Zero work through Resolution 21-40-G which adopts the Contra Costa Countywide Transportation Safety Policy and Implementation Guide for Local Agencies.

system to ensure that communities with disproportionately less access to the greater community are considered in long-term transportation planning processes.

This Action Plan focuses its equity goals, policies, RTOs, and Actions on "equity priority communities" (EPCs) designated by MTC. They are places in West County that are documented to have less advantageous socioeconomic characteristics than the Bay Area as a whole. This Action Plan includes several initiatives to address potential inequities in these communities. See Chapter 9, Equity, for more information on objectives and actions to achieve equity goals.

Climate Change and GHG Trends and Forecasts

Climate change is the largest challenge facing people and the planet, and transportation is the largest contributor of greenhouse gas (GHG) emissions. The IPCC's Sixth Assessment Report states that the increased consumption of fossil fuels (e.g., natural gas, coal, gasoline) has substantially increased atmospheric levels of the GHGs that change the climate. The transportation system is vulnerable to the effects of climate change, most notably changing climate and weather patterns, duration and frequency of events such as drought, wildfires, storms, and flooding; sea-level rise, and more needs to be done to make the transportation system resilient to these changes. Air pollution from mobile sources, especially heavy-duty vehicles and diesel-powered vehicles, increases the risk and occurrence of asthma and lung diseases. Therefore, the transportation system's impacts on the environment and the environment's impact on it, are key concerns that should be thoroughly address in the Action Plan, for our future. This Action Plan addresses climate change in Chapter 10, which outlines RTOs and actions that will reduce GHGs through decisions that will support cleaner transportation options.

Innovation and Technology

CCTA and its West Contra Costa Transportation Planning Advisory Committee (WCCTAC) are committed to ongoing innovation and the deployment of new technologies to improve the transportation system. Innovative initiatives and technology added to current projects and programs should reduce traffic congestion, improve air quality, and provide new, cleaner mobility options for all West County residents. Such innovations include in-vehicle technology such as sensors, automated capabilities, and safety enhancements, as well as outside-of-vehicle technology such as smart signals that employ artificial intelligence in real-time to help officials monitor and manage traffic flow and communicate to meet specific goals. Other technologies include "dynamic personal micro transit" (DPMT), which includes automated vehicles that could address first/last-mile connectivity issues, or "mobility as a service," which gives riders dynamic and real-time information on available travel options at that time. See Chapter 11, Innovation and Technology, for more information on objectives and actions to achieve these goals.

Conclusion: Moving Toward a Multimodal Network

As is the case in all of Contra Costa, and the nation, West County's existing transportation network was constructed primarily with a focus on the efficient movement of vehicles. However, innovation and technology; prioritization of the movement of people (most efficiently transported via transit); considerations regarding the climate, safety, and equity; and an increased interest in non-vehicular modes of transportation have made a shift inevitable to a more dynamic future.

This Action Plan, if thoughtfully implemented, will improve the overall quality, sustainability, equity, and safety of transportation. This Action Plan includes goals, policies, RTOs, and actions to improve the transportation system and to ensure that all people can more equitably and safely travel through, to, and within West County.

Chapter 3: Vision, Goals, and Policies



This chapter summarizes the vision, goals, and policies that lay the framework for this Action Plan.

Vision

The overall vision of the Action Plan is to ensure that the transportation system in West County serves needs of the community while accommodating and encouraging a shift in travel behavior that reduces congestion and leads to a healthier and better-quality life for all. The goals and performance measures in this Action Plan were designed to accomplish this vision and to ensure West County jurisdictions are working holistically, tapping into various modes, and using new technology and innovation.

Long-range transportation planning in West County and greater Contra Costa County requires a holistic, multimodal planning approach based on cooperation among all jurisdictions, partner agencies, and the community. This approach must consider all components of the transportation system simultaneously, anticipate the needs and desires of the community, and show the path to the future. Multi-jurisdictional coordination and ongoing discussions are critical to ensure that the services offered, projects pursued, and programs launched support and build off one another. Such a holistic approach can ensure that a unified plan is implemented to meet the needs of the community.

Innovation and technology will be key to achieving this vision. They are already improving the efficiency of the transportation network in Contra Costa County. Thanks to express lanes, integrated corridor management, traffic signal coordination, ramp metering, and shared-use mobility services, the transportation system is becoming more efficient and sustainable. Additional new technologies, such as fully connected and autonomous vehicles and Mobility as a Service, if harnessed correctly, can enrich the future of transportation even further.

Goals

This Action Plan includes 15 goals for the transportation system in West County. Some goals pertain to one mode or Action Plan topic, while other are multimodal and/or cover more than one topic.

- 1. Provide geographically comprehensive, efficient, and effective local and regional transit services.
- 2. Expand high-capacity transit in West County.
- 3. Increase use of active transportation modes.
- 4. Complete and expand the regional trail system.
- 5. Support active transportation modes through the creation and improvement of bicycle and pedestrian facilities.
- 6. Decrease single-occupant vehicle travel and VMT.
- 7. Actively support development in Priority Development Areas that includes strategies to implement transit-oriented development.
- 8. Improve the efficiency of highway and arterial operations through a holistic planning approach that considers shared mobility and prioritizes non-SOV transportation.
- 9. Maintain existing transportation facilities in adequate condition.
- 10. Ensure a safe and low stress transportation system for all modes of travel.
- 11. Support and improve quality of life in communities impacted by rail transport, heavy truck activity, and other high noise and pollution-generating transportation sources.
- 12. Minimize transportation impacts on the climate.
- 13. Ensure the transportation system is resilient in the face of climate change.
- 14. Continue the process of innovation and the development and implementation of new technologies and programs in transportation.
- 15. Support equitable mobility for all income groups, racial and ethnic groups, and all ages and abilities across all modes of transportation.

Action Plan Policies

Draft

- Engage in collaborative discussions with partner agencies, jurisdictions, boards, and committees to ensure that the perspectives and concerns of all relevant parties are addressed when making regional decisions that impact transportation facilities.
- Work with MTC and other agencies to implement regional initiatives such as OBAG/PDA development strategies.
- Implement the Actions in this Action Plan, and other projects and programs as needed, to achieve and maintain the RTOs in this Action Plan.
- Consider safety as a top priority when designing new or modified travel corridors to be consistent with Countywide Vision Zero.
- Support growth in downtowns, priority development areas (PDAs), transit priority areas, and other areas well-served by transit, so as to lessen reliance on single-occupancy vehicles.
- Promote transportation alternatives to reduce demand on existing facilities in lieu of widening roadways and further impacting the natural environment.
- Support land use decisions that improve jobs-housing balance.
- Coordinate with economic development agencies and non-governmental organizations to attract new employment to housing-rich areas.
- Improve transit and active transportation access to PDAs.
- Recognize, support, and subsidize transit as an essential and free or very low-cost service for transit-dependent people.
- Consider complete corridors, complete streets, and bicycle and pedestrian needs in all neighborhood and roadway planning and design efforts.
- Ensure the active transportation network is attractive for all users by maintaining facilities in good working order, including pavement condition, vegetation along facilities, and debris removal.
- Focus bicycle and pedestrian network efforts on closing gaps in the planned low-stress bike network, connecting key destinations such as downtowns, transit hubs and major recreation areas.
- Work to minimize congestion and maintain RTOs on the vehicular roadway network, while also prioritizing improvements and projects that support modes other than single-occupant vehicles,
- Support Transportation Demand Management (TDM) programs that reduce vehicle miles traveled (VMT), improve access to transit, and increase transit ridership.
- Encourage local jurisdictions to develop objective design standards to support the development of transit-oriented communities.
- Continue to expand coordination between Contra Costa and neighboring counties (including Alameda, Solano, and Marin) to reduce single-occupant vehicle travel along the I-80 corridor.

Chapter 4: Routes of Regional Significance



One of the key elements of an Action Plan is the designation of Routes of Regional Significance. The RTPCs have the authority to designate Routes of Regional Significance in their regions.

Routes of Regional Significance are facilities for which jurisdictions in the subregion want to share regional responsibility with neighboring jurisdictions. Designation of Routes of Regional Significance helps CCTA, WCCTAC, local jurisdictions, and the general public know which facilities are important to the region and serve as the basis for monitoring and maintenance by CCTA and WCCTAC.

When deciding which routes to designate, the Measure J GMP guidelines recommend four conditions to consider, outlined below. A transportation facility that meets one or more of these conditions is not required to be designated

Competing Modes in the Action Plan

Although the State of California no longer uses level of service (LOS) as a metric to measure the impacts of developments on the transportation system, this Action Plan contains performance metrics to track traditional level of service on roadways. The Action Plan also measures vehicle miles traveled, the newly adopted metric for evaluating vehicles on the transportation system.

This Action Plan is written in a manner that supports and prioritizes non-automobile modes on certain Routes of Regional Significance, including transit or active transportation. In some cases, local jurisdictions will need to determine which goals to implement at a given time on a given facility. Therefore, it may be the case that some goals in this Action Plan could compete with one another and it will be up to the local jurisdictions and their elected officials to prioritize their own goals without conflicting with the overarching goals of the Action Plan.

Draft October 2022 | Page 28

as a Route of Regional Significance —designations are the purview of the RTPC. The four conditions to consider when designating a Route of Regional Significance are:

- 1. Connect two or more subregions of Contra Costa County.
- 2. Cross county boundaries
- 3. Carry significant through traffic
- 4. Provide access to a regional center, regional highway, or transit facility.



Some routes that meet one or more of the criteria can remain undesignated, provided that a consensus not to designate such routes is reached among affected jurisdictions. Furthermore, routes that enter or leave the RTPC require joint discussions among the affected regional committees to determine if consensus can be reached regarding designation.

Historically, Action Plans have only been required to designate Routes of Regional Significance for roadway and vehicle facilities, largely with the intent to monitor delay and congestion. Only a few non-roadway Routes of Regional Significance were designated anywhere in the County. However, with the understanding that the future of transportation planning requires a holistic approach and consideration of shared mobility, this updated Action Plan includes designation of Routes of Regional Significance for transit facilities and active transportation as well as vehicles.

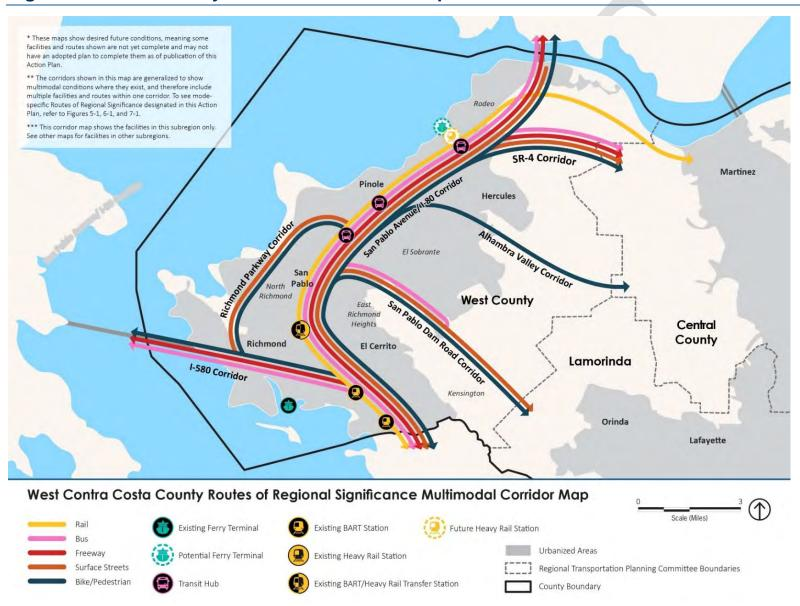
Multimodal Corridor Maps of Routes of Regional Significance

In order to characterize the multimodal nature of Routes of Regional Significance, CCTA has worked with WCCTAC and the other RTPCs to develop a series of multimodal corridor maps to show five different transportation modes on a single map (bus, rail, bike, freeway, and surface roadway). The maps are intended to illustrate the multimodal nature of the transportation network and to show that multiple facilities exist in any given transportation corridor. The maps are not intended to be exact, but to show travel corridors within the multimodal transportation network.

There are several critical notes to these corridor maps:

- The multimodal corridor maps show desired future conditions, meaning some facilities and routes shown are planned but not yet constructed.
- The corridors shown on the maps are highly generalized to show multimodal conditions where they exist or may someday exist, and therefore include multiple facilities and routes within one corridor.

Figure 4-1: West County Multimodal Corridor Map



October 2022 | Page 30

Chapter 5: Transit

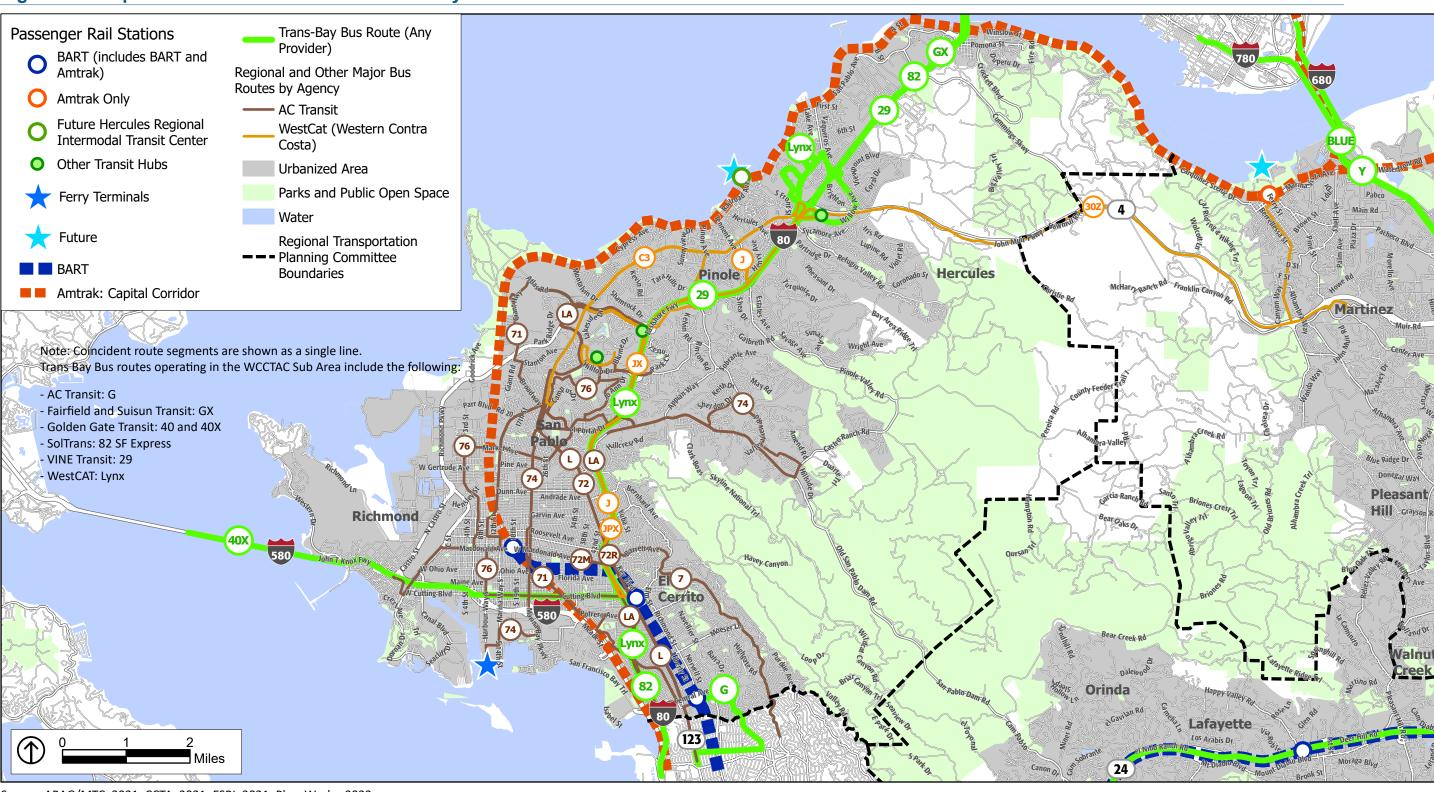


Transit in Contra Costa includes a variety of different providers, from multiple bus operators to Amtrak rail, BART rail, and ferry service. Transit service also includes vital accessible transportation services through ADA-mandated and non-ADA-mandated paratransit and other bus services for the elderly or residents with disabilities. Many of the routes and facilities vital to the Contra Costa transit system are shown in Figure 5-1.

Table 5-1: Summary of Transit Regional Transportation Objectives

RTO Name	Definition	Existing Target	Proposed 2027 Target	Proposed 2050 Target
Transit RTO-1: Transit Mode Share	Increase mode share of transit trips	None	21% commute trips 7% of all trips	40% of commute trips 10% of all trips
Transit RTO-2: Mode Share to/from BART	Increase mode share of people accessing BART with non-vehicle modes	None	53%	67%
Transit RTO-3: Transit Trip Time	Optimize peak commute travel time on transit for key corridors	None	Transit time ≤ auto travel time	Transit time ≤ auto travel time
Transit RTO-4: High Quality Transit Access	Increase urbanized land area served by high quality transit	None	69%	90%
Transit RTO-5: Paratransit Access	Increase rides through paratransit programs	None	Increase by 5%	Increase by 40%

Figure 5-1: Important Transit Routes in West County



Source: ABAG/MTC, 2021; CCTA, 2021; ESRI, 2021; PlaceWorks, 2022.

WEST CONTRA COSTA COUNTY TRANSIT FACILITIES AND ROUTES

Draft October 2022

RTOs

Transit RTO-1: Transit Mode Share

Increase the Mode Share of Transit Trips in the Subregion

As shown in Table 2-2 in Chapter 2, 21 percent of West County residents commute to work using transit, compared to 12 percent of residents in Contra Costa County as a whole. Table 2-2 and Table 2-3 illustrate that 2050 projections anticipate transit use will decrease to 20 percent mode share of hometo-work based on residence location but increase from 5 percent in 2019 to 8 percent in 2050 based on job location. Meanwhile, 2050 projections shown in Table 2-4 predict that around 5 percent of all trips (not strictly commute trips) will be taken by transit by 2050.

The COVID-19 pandemic has greatly reduced transit trips, so this Action Plan includes a performance target for transit mode share in the West County subregion to return to pre-pandemic levels of 21 percent of home-based work trips by 2027. A further target for 2050 is to roughly double the level of home-to-work transit trips to 40 percent by 2050. Further, this Action Plan proposes a target transit mode share of 10 percent of all trips by 2050. While these goals are ambitious, they are needed to meet local, regional, and statewide goals to minimize VMT, transportation-related GHG emissions, and congestion.

Transit RTO-2: Mode Share to/from BART

Increase the Number of Riders Who Access BART Using Means Other Than Automobiles, Including Transit and Active Transportation

This metric assesses the mode used by BART riders to access BART stations in West County.

BART and MTC conduct a ridership survey approximately once every 10 years that includes gathering information about modes used to access BART. The results of the most recent survey, conducted in 2015, are shown in Table 5-2.

The table shows that 46% of BART riders in West County used non-vehicle modes to access BART stations in 2015, as compared to 53% systemwide.

The performance target for this RTO is to meet and exceed current systemwide performance. For 2027, the target is to get to the same level as the system, which is 53%, or an increase of 7%. For 2050, the goal is to increase the share by an additional 14%, which would be the same proportional increase for the first seven years and would bring the non-vehicle share to 67%.

This RTO will only be assessed when BART and/or MTC conduct ridership surveys, so it may not be assessed as frequently as the other RTOs in this Action Plan.

Table 5-2: Mode Used to Access West County BART Stations (2015)

Station	Active Transit		Total for Non- Vehicle Modes
El Cerrito Plaza	29%	13%	42%
El Cerrito del Norte	43%	4%	47%
Richmond	41%	8%	49%
Total West County	37%	9%	46%
Total BART System	44%	9%	53%

Source: MTC BART 2015 ridership survey

Transit RTO-3: Transit Trip Time

Optimize Peak Hour and Peak Direction Travel Time for Transit as Compared to Automobile Travel Time for the Same Trip

This metric compares the peak period transit travel time on select corridors to the equivalent single occupant vehicle travel time in the peak commute direction. The key corridor(s) monitored for the West County subregion along with the comparative travel times are shown in Table 5-3.

The performance target for this RTO is that transit travel time should be less than or equal to auto time, when measured from transit station to transit station. As shown in Table 5-3, travel by BART is not currently quicker than driving between the Pleasant Hill BART station and the Richmond BART station but is expected to be by 2050 in the morning westbound and afternoon eastbound directions. Between the Hercules Transit Center and Salesforce Transit Center in San Francisco, transit via the Lynx route compares favorably to driving in the morning westbound and afternoon eastbound directions. By 2050, these advantages will become more pronounced. In contrast, the bus trip from Contra Costa College to downtown Oakland takes about twice as long as driving. The transit to drive time ratio is expected to improve slightly for the southbound morning direction but worsen significantly for the afternoon northbound trip by 2050.

Table 5-3: Travel Time Ratio for Autos vs Transit on Key Corridors

					Transit/Drive Alone Time	
Corridor	Median Drive Time (Minutes) ^a	Scheduled Transit Time (Minutes) ^b	2050 Drive Alone ^c	Existing	2050	
Richmond BART and Con	tra Costa Center	(Pleasant Hill E	BART station)			
Morning – Westbound	31.56	46.00	40.07	1.46	1.15	
Afternoon- Eastbound	36.43	46.00	46.18	1.26	1.00	
Hercules Transit Center a	nd Salesforce Tr	ansit Center in	San Francisco			
Morning – Westbound	47.55	38.00	116.07	0.80	0.33	
Afternoon- Eastbound	48.38	50.00	130.42	1.03	0.38	
Contra Costa College and 14th Street/Broadway in Oakland						
Morning – Southbound	27.66	56.00	31.10	2.02	1.80	
Afternoon - Northbound	33.19	68.00	17.05	2.05	3.99	

a) Range of average driving time for Tuesdays - Thursdays for April 2019 from INRIX Roadway Analytics.

Transit RTO-4: High Quality Transit Access

Increase the Proportion of Urbanized Land Area in the Subregion Served by High Quality Transit

This RTO seeks to increase the proportion of urbanized land area in the subregion served by high quality transit, which is defined as urbanized land area within a quarter mile of bus stops served by bus routes with headways of 15 minutes or less, or within a half mile of rail or ferry terminals. Figure 5-2 and Table 5-4 indicate that only 46 percent of West County's urbanized acreage is within this high-quality transit buffer.

Since some urbanized areas are too remote or have densities that are too low to support transit, it would not be realistic to set a goal that 100 percent of urbanized areas be served by high-quality transit. However, there is room for improvement over current conditions. Therefore, this Action Plan proposes that the subregion should aim to have 90 percent of urbanized acres served by high-quality transit by 2050. This Action Plan also includes an interim target of 69 percent completion by 2027, which is roughly a 50 percent increase over the current condition.

b) From published schedules.

c) CCTA travel demand model congested time skims for a.m. and p.m. peak periods.

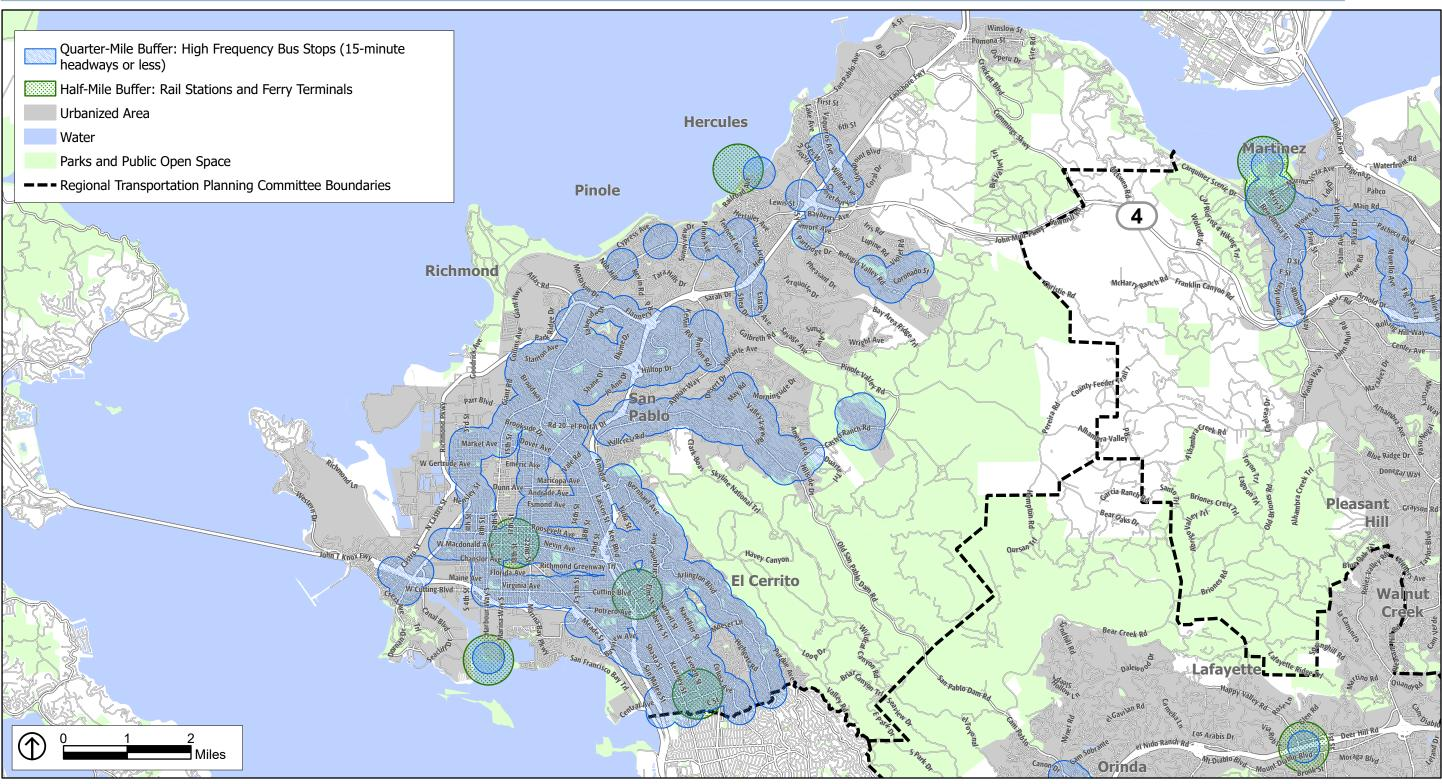
Table 5-4: Proportion of Urbanized Land in West County with Access to High-Quality Transit

	Acres	Proportion of Total Acres
Urbanized area in subregion with access to high-quality transit	15,223	46%
Total urbanized area in subregion	32,954	

Note: "Access to high quality transit" is defined as within a quarter mile of bus stops served by bus routes with headways of 15 minutes or less, or within a half-mile of rail or ferry terminals.



Figure 5-2: West County High Quality Transit



Source: CCTA, 2021; ESRI, 2021; PlaceWorks, 2022.

WEST CONTRA COSTA COUNTY HIGH-QUALITY TRANSIT

Transit RTO-5: Paratransit Access

Increase the Number of Rides by Paratransit Programs

This metric tracks annual rides from the seven paratransit and other accessible transportation programs that conduct operations in a portion, or the entirety, of the West County subregion. These programs serve a variety of customers, from those with disabilities to the elderly. These accessible transportation operators and the number of rides provided in calendar year 2019 are listed in Table 5-5.

This Action Plan sets the goal that the number of rides provided among these seven West County providers should increase by 5 percent by 2027 to 847,373 rides, and by 40 percent by 2050 to 1,129,830 rides.

Table 5-5: Number of Calendar Year 2019 Rides Provided by West County Accessible Transportation Providers

Provider	2019 Rides
East Bay Paratransit ^{a,b}	734,359
WestCAT Dial-A-Ride ^a	3,194
Easy Ride Paratransit Service	2,355
R-Transit	4,530
San Pablo Senior and Disabled Transportation	4,270
Vistability ^b	54,940
Mobility Matters ^b	3,374
Total Rides	807,022

a) These programs are ADA-mandated programs.

b) These providers operate in areas throughout the East Bay and therefore the number of rides includes all rides, not only those in the West County subregion.

Actions

The following actions are needed to achieve the RTO targets and to implement other goals and policies of this Plan, the Countywide Transportation Plan, and other regional long range planning documents with shared priorities:

- Transit-1: Work with local transit providers and regional funding agencies to identify funding for improvements for mobility (e.g., via bus) services in West County, including operations and maintenance and supporting infrastructure, such as bus yards.
- Transit-2: Pursue plans, programs, and projects that implement transit-oriented development with pedestrian and bicycling access in existing and new development areas.
- Transit-3: Work with CCTA to develop new or expanded mobility hubs along major activity centers and along freeways and other important corridors and work with partners to address issues related to ownership, acquisition, and oversight of operations and maintenance.
- Transit-4: Work with the Water Emergency Transportation Authority (WETA), CCTA, and other partners to support Richmond Ferry Service to and from Richmond.
- Transit-5: Work with passenger rail operators in countywide and regional efforts to implement passenger rail improvements in West County, such as providing higher frequency of service on the Capitol Corridor and San Joaquin Altamount Corridor Express (ACE) Corridor, and planning for the Link 21 program.
- Transit-6: Pursue projects and programs that improve the passenger experience, upgrade systems, modernize stations, and expand the passenger capacity of BART stations in West County.
- Transit-7: Improve the reliability, efficiency, frequency, and travel time of transit (e.g., bus) service along San Pablo Avenue.
- Transit-8: Continue to work with CCTA and local jurisdictions to improve circulation and multimodal access near the El Cerrito del Norte BART station.
- Transit-9: Implement the recommendations of the Contra Costa Accessible Transportation Strategic Plan, including the establishment of a new coordinating entity and a new, ongoing, and dedicated funding source.
- Transit-10: Implement plans and support ongoing plans that promote regional express buses and enhance bus rapid transit along transit corridors and RRS.
- Transit-11: Implement the recommendations of the West County High-Capacity Transit Study.
- Transit-12: Plan and implement enhanced railroad crossings to improve the safety of pedestrian and bicycle access and to reduce noise and quality-of-life impacts throughout West County; enhancements may involve implementing quiet zones, grade separations, train-traffic signal preemption systems, or other measures.
- Transit-13: Work with the City of Hercules and their project stakeholders to support completion of the Regional Intermodal Transportation Center.
- Transit-14: Work with local jurisdictions to study and fund options for improving curb management and commercial and public bus, truck, and van passenger loading on key public streets.

- Transit-15: Participate in current and future studies regarding rail options for the West County area and continue exploring development of new rail stations.
- Transit-16: Work with CCTA, local jurisdictions, and local public transit operators to:
 - Link transit service within the West County subregion, more directly to communities outside the West County subregion, between BART stations, and between adjacent counties.
 - Leverage MTC's effort to standardize operations, regional mapping, and wayfinding.
 - Implement traffic signal management and bus prioritization technology on transit RRS routes to improve bus speed and reliability.
 - Implement the recommendations identified in the Integrated Transit Study.
- Transit-17: Evaluate systemwide bus stop improvements; make it safer and easier for people to access transit stations; and ensure that transit, and its related pedestrian access and connectivity, is safe and attractive.
- Transit-18: Provide educational awareness of public transportation options through outreach, education, incentive and support programs, and advertising, particularly in local schools.
- Transit-19: Work with CCTA and local transit operators to explore financial incentives and reduced fares for public transportation, including a feasibility study to explore a subregional or countywide Universal Basic Mobility program.
- Transit-20: Work with CCTA and MTC to promote Safe Routes to Transit projects and programs, and submit applications for funding for construction of local Safe Routes to Transit projects and programs.
- Transit-21: Work with local jurisdictions and transit service providers to reinstate halted neighborhood bus lines.
- Transit-22: Adopt local policies that prioritize safety for the most vulnerable users at all stages of project planning and delivery.
- Transit-23: Work with CCTA and local transit providers to ensure real-time online transit information for all routes.
- Transit-24: Explore designating transit as the primary mode on San Pablo Avenue.
- Transit-25: Assist local jurisdictions in the development of design guidelines and objective design standards to support transit-oriented development in downtowns, priority development areas (PDAs), transit priority areas, and other areas well-served by transit.
- Transit-26: Work with CCTA and public transit agencies to identify and prioritize a network of transit corridors for transit signal priority, part-time transit lanes, transit-only lanes, and other transit-focused improvements.

Chapter 6: Active Transportation



Active transportation in Contra Costa includes a variety of different activities—walking, pedal-/human-powered bicycling and electric-assist biking, rolling, micromobility, and others. An increase in active transportation mode share of all trips can help West County reach broad transportation, environmental, and public health goals that are shared by all of Contra Costa and the Bay Area. Though active transportation modes can legally use all streets, a dedicated active transportation network called the Low Stress Bike Network (LSBN) is planned and published as part of the CCTA 2018 *Countywide Bicycle and Pedestrian Plan* (CBPP). This chapter describes the network and explains the metrics used to complete and track progress toward implementation of a contiguous low-stress network of bikeways with Level of Traffic Stress 1 or 2 (of four).

Table 6-1: Summary of Active Transportation Regional Transportation Objectives

RTO Name	Definition	Existing Target	Proposed 2027 Target	Proposed 2050 Target
Active Transportation RTO-1: Active Transportation Mode Share	Increase active transportation mode share	None	8% all trips ^a 4% commute trips	10% all trips 7% for commute trips
Active Transportation RTO-2: Low-Stress Bike Network	Increase contiguity and completeness of the LSBN	None	55%	100%
Active Transportation RTO-3: Unprotected Trail Crossings	Eliminate unprotected crossings of the LSBN intersections with roadways	None	None	None

a) "All trips" refers to all trips with an origin or destination in West County.

RTOs

Active Transportation RTO-1: Active Transportation Mode Share

Increase the Mode Share of Bicycling and Walking in the Subregion

As shown in Table 2-2 in Chapter 2, less than 2 percent of West County residents commute to work through active transportation such as biking or walking. Table 2-2 and Table 2-3 illustrate that these shares will increase to over 2 percent of home-to-work trips based on residence location as well as job location by 2050. As shown in Table 2-4, 2050 projections predict that about 7 percent of all trips (not strictly commute trips) would be by walking or biking in 2019 and 7.5 percent in 2050.

This Action Plan includes active transportation mode share targets for the West County subregion that would see an increase in the combined mode share for all trips for bikes and walking to 10 percent by



2050. As an interim target, the performance target for 2027 is to increase mode share to 8 percent. Further, this Action Plan includes bicycling and walking mode share performance targets for commute trips, which include school and work trips. The proposed biking and walking performance targets for commute trips are 5 percent by 2027 and 8 percent by 2050. These goals are ambitious but necessary to meet goals to minimize VMT, transportation-related GHG emissions, and traffic congestion.

Active Transportation RTO-2: Low-Stress Bike Network

Increase the Proportion of the Countywide Low Stress Bike Network Completed in the Subregion

The CBPP introduced a new way of evaluating a facility's level of traffic stress in which roadways are evaluated on several factors, including speed and number of vehicles and presence and width of bicycle facilities. Facilities are given a rating from one (least stressful) to four (most stressful) to evaluate the stress a bike rider will experience. The goal of the 2018 CBPP is to ensure the LSBN is complete and rated either Level of Traffic Stress 1 (most people of all ages and abilities can feel safer bicycling on these facilities physically separated from vehicular traffic) or Level of Traffic Stress 2 (the "interested but concerned" adult population will feel safer bicycling on these facilities). Ultimately, construction of the entire LSBN would result in an increase in active transportation mode share and a reduction in Killed or Severely Injured (KSI) collisions.

The status of the entire West County portion of the LSBN is shown on Figure 6-1. If the entire LSBN in the West County subregion were completed, it would have 144.6 miles of Class I and Class IV facilities.

Table 6-2 shows that 37 percent of West County's LSBN is constructed. A further 17 percent of low-stress facilities are incomplete, but have a locally adopted plan to construct the facility toward a more contiguous countywide LSBN. Projects proposing improvements that would not result in low-stress facilities comprise an additional 16 percent of the LSBN, and one additional percent is designated "under study." A total of 29 percent of the total LSBN miles are incomplete and do not have a plan to complete them or to study them further.

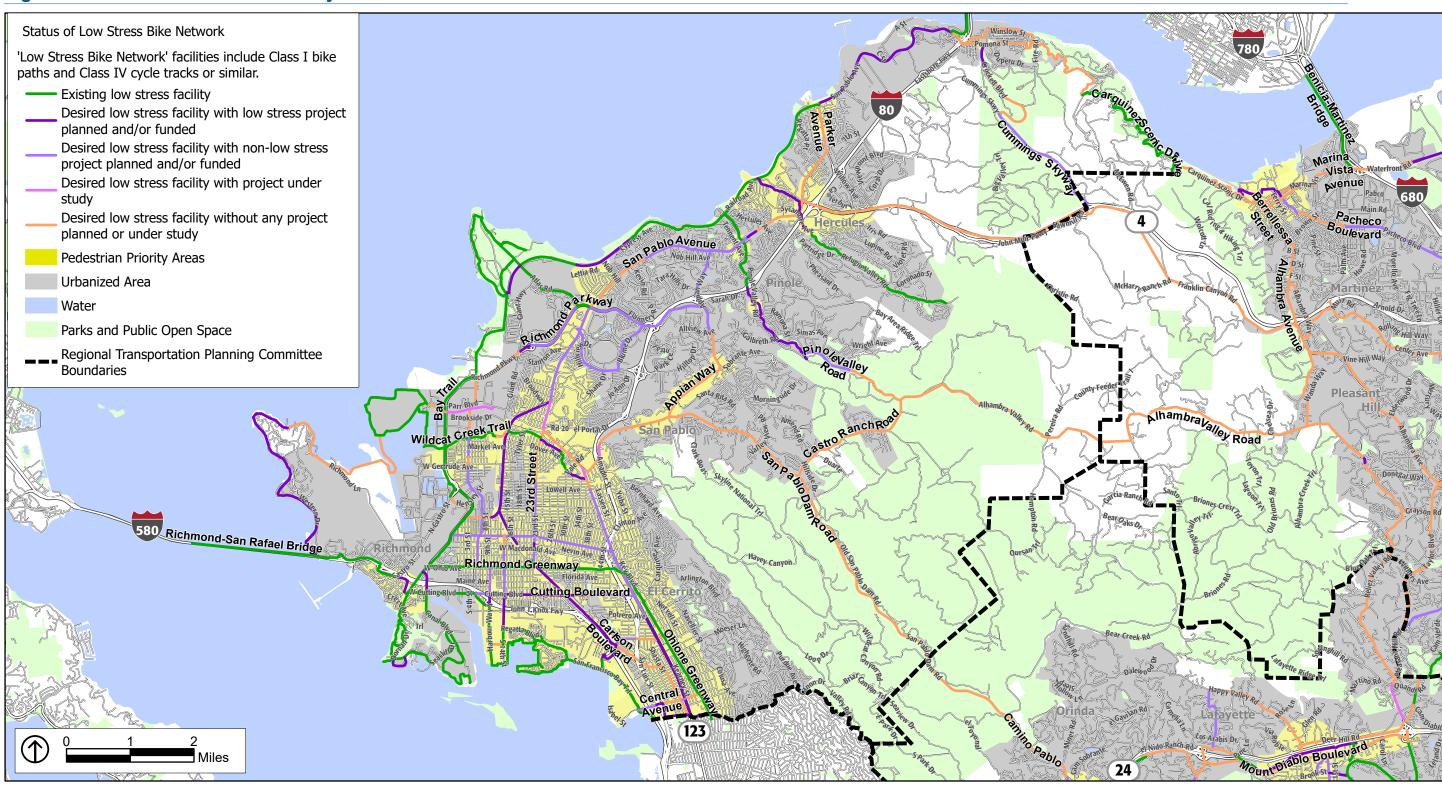
This Action Plan proposes that the subregion aim to achieve 100 percent completion of the LSBN by 2050 with an interim target of 55 percent (80.25 miles) completion by 2027. This is the sum of existing completed facilities (37 percent) and 150 percent of the already proposed low-stress additions to the network. This would require completion of the low-stress projects that already have an adopted plan.

Table 6-2: Proportion of West County LSBN Completed

Status of Facility	Miles	Percentage
Existing Low-Stress Facility	53.5	37%
Desired Low-Stress Facility with Low Stress Project Planned and/or Funded	23.9	17%
Desired Low-Stress Facility with Non-Low Stress Project Planned and/or Funded ^a	23	16%
Desired Low-Stress Facility with Project Under Study	1.7	1%
Desired Low-Stress Facility without any Project Planned or Under Study	42.5	29%

a) This category means that there is a project planned and/or funded in an existing plan that would complete a Class II or Class III facility but not a Class I or Class IV facility which are considered low stress.

Figure 6-1: Status of the West County LSBN



Source: ABAG/MTC, 2021, 2019; CCTA, 2022; ESRI, 2021; PlaceWorks, 2022.

Note: The status of specific segments on this map is taken from the CCTA 2018 Countywide Bicycle and Pedestrian Plan (CBPP) project list, the revised 2022 CBPP project list, adopted Bike and Pedestrian Master Plans from individual jurisdiction, and consultation with local staff. "Desired Low Stress Network" refers to what the entire Low Stress Bike Network would look like upon completion, per the 2018 CBPP.

WEST CONTRA COSTA COUNTY LOW-STRESS BIKE NETWORK

Active Transportation RTO-3: Unprotected Trail Crossings

Eliminate the Number of Locations Where the Low-Stress Bike Network Has an Unprotected Crossing of a Heavily Traveled Vehicle Route

This metric maps and tracks the status of intersections between the LSBN and heavily traveled roadways,¹¹ illustrated on Figure 6-2. The level of protection at each intersection is classified as:

- **Fully protected** by grade separation or a signalized intersection with bicycling protections such as a waiting bay or concrete barriers.
- **Semi-protected** at an at-grade crossing with a beacon system, or with a signal but without pedestrian or cyclist protections through a grade separation.
- Unprotected at an at-grade crossing which includes none of the improvements listed above.

As illustrated on Figure 6-2, there are 3 study intersections in the West County subregion that are currently unprotected and 12 that are considered semi-protected. The unprotected intersections are:

- Ohlone Greenway crossing at Manila Avenue
- Pinole Valley Creek facility crossing San Pablo Avenue
- Pinole Valley Creek facility crossing Henry Avenue

This Action Plan sets a target to modify the three (3) existing unprotected intersections to become fully protected by 2027. Further, this Action Plan sets a target that the additional 12 semi-protected crossings receive improvements to become fully protected by 2050. These facilities include:

- Atlas Road and Giant Highway
- Richmond Greenway crossing Harbor Way South
- Richmond Parkway and West Barrett Avenue
- Richmond Parkway and West Macdonald Avenue
- Richmond Parkway and Goodrick Avenue
- Richmond Parkway and Parr Boulevard
- Ohlone Greenway at Moeser Lane
- Ohlone Greenway at Potrero Avenue
- Wildcat Creek Trail at Fred Jackson Way
- Richmond Parkway at San Pablo Avenue
- Richmond Parkway at Atlas Road

Draft

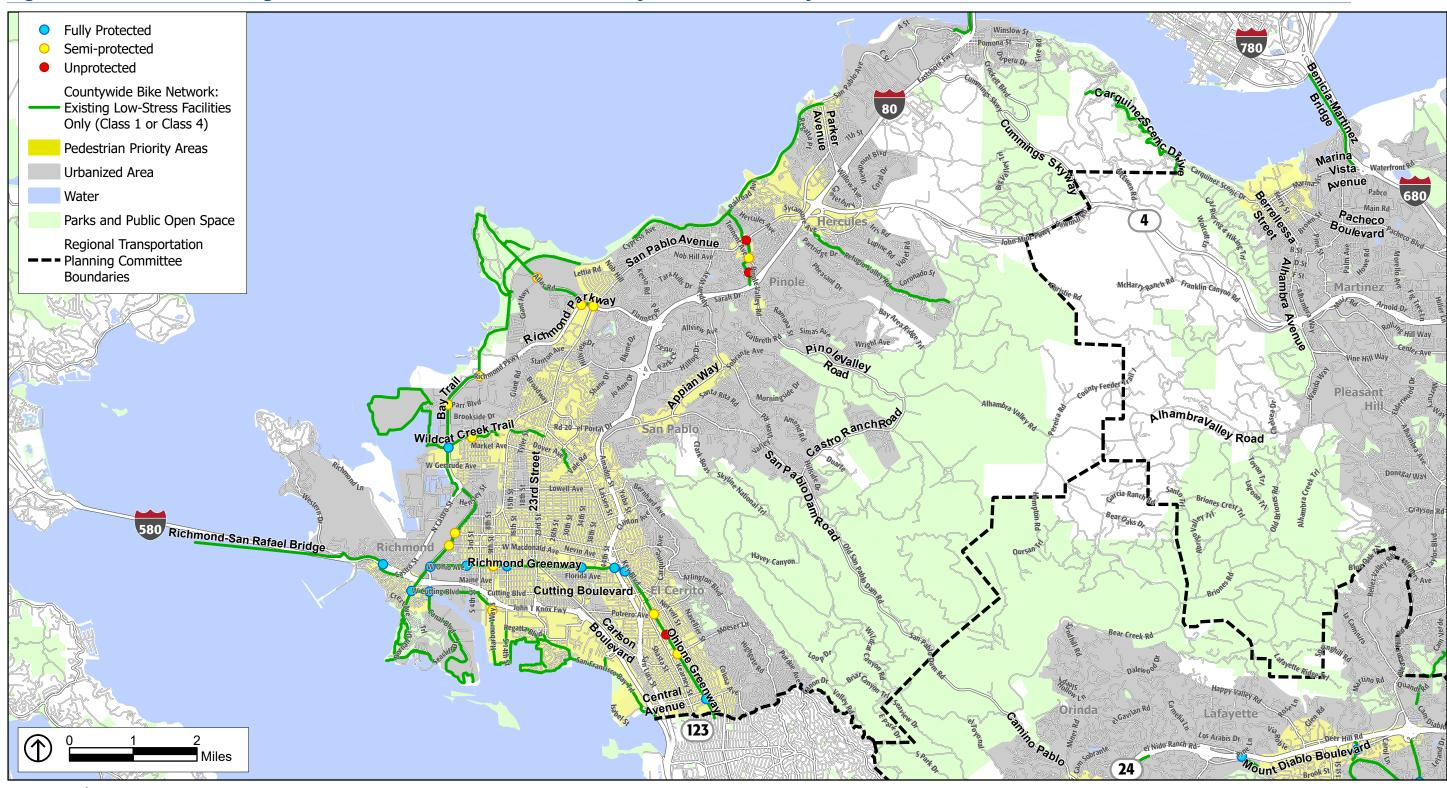
¹¹ Roadways included in this analysis labeled "heavily traveled" include all roadways except for routes designated as minor connectors, and local or residential routes. Routes that were analyzed include interstates, freeways, expressways, other principal arterials, minor arterials, and major collectors.

Pinole Creek bike facility at Tennant Avenue

As the LSBN is completed, new locations where the LSBN crosses a heavily traveled vehicle route will be added. Local jurisdictions should install fully protected intersection treatments for bicyclists and pedestrians at these locations listed above and shown on Figure 6-2.



Figure 6-2: Status of Crossings at Intersections of the LSBN and Heavily Traveled Roadway



Source: ABAG/MTC, 2021, 2019; CCTA, 2022; ESRI, 2021; PlaceWorks, 2022.

WEST COUNTY LOW-STRESS BIKE NETWORK AND SIGNIFICANT ROADWAY INTERSECTIONS

Draft October 2022

Actions

The following actions are needed to achieve the RTO targets and to implement other goals and policies of this Plan, the Countywide Transportation Plan, and other regional long-range planning documents with shared priorities:

Active Transportation-1: Work with local and regional jurisdictions to adopt and update bicycle and pedestrian plans to expand and/or improve facilities to ensure a seamless, safe, and contiguous active transportation network that provides a positive user experience for people traveling for the daily-average distance/duration trip.

Active Transportation-2: Require land-use development projects' scopes to include any change-of-use, to provide lockers and secure short-term bicycle parking and long-term storage options at appropriate locations, and to seek funding first at key activity centers throughout West County.

Active Transportation-3: Improve people access and safety, including micromobility, bicyclists, and pedestrians, through and near highway interchange areas. Reduce the maximum potential vehicle speeds, by using the Vision Zero Toolbox and Safe System Approach.

- Active Transportation-4: Conduct a planning and engineering/design feasibility study along Richmond Parkway to reduce impacts from development; manage and balance truck traffic in mixed-flow travel lanes; and overall, recommend bicycle and pedestrian improvements to close gaps and improve safety and connectivity to the Richmond-San Rafael Bridge Bay Trail.
- Active Transportation-5: Construct gap closure projects in the countywide low-stress bicycle facilities network to establish a safe and contiguous network.
- Active Transportation-6: Develop local bicycle facilities network links to the regional San Francisco Bay Trail and Richmond and Ohlone Greenways to facilitate contiguous longer-distance bicycle travel through West County and to/from neighboring regions.
- Active Transportation-7: Develop a program to bi-annually provide funds for implementation of the Complete Streets policies of the regional and local jurisdictions.
- Active Transportation-8: Implement the recommendations from the Appian Way Alternatives Analysis and Complete Streets Study.
- Active Transportation-9: Implement recommendations from and update the findings of the countywide Safe Routes to School needs assessment and seek funding for bicycle and pedestrian improvements in West County school areas.
- Active Transportation-10: Work with CCTA, Contra Costa Health Services, and Street Smarts Diablo Region to facilitate a countywide coordinated approach to Safe Routes to Schools programs, and to identify continuous multi-year funding sources to encourage students, employees, visitors, and residents at private and public K-12 schools, technical schools, and college sites to use nonvehicle modes to get to/from school.

Long-term secure e-bike and e-scooter parking and storage facilities are important to encourage active transportation and modal shift. These facilities can take the form of ondemand lockers that replace month-to-month rantal lockers or entire biggele rooms.

- Active Transportation-11: Work with local jurisdictions to promote 511 Contra Costa's active transportation programs that increase awareness of multimodal travel options, travel behavior incentives, and safety through outreach, events, education, social media, marketing, and advertising.
- Active Transportation-12: Continue programs that reduce the cost of using electric bicycles and pursue new programs to reduce the cost of conventional (pedal) bicycle use for Contra Costa residents.
- Active Transportation-13: Work with CCTA, the East Bay Regional Park District, and other public facilities management agencies to develop a method of tracking the Pavement Condition Index (PCI) of bicycle facility segments along the low-stress bike network, and implement rehabilitation, repair, and replacement modifications where and as needed.
- Active Transportation-14: Construct bicycle and pedestrian crossing improvements at the following intersections:
 - Ohlone Greenway crossing at Manila Avenue
 - Pinole Valley Creek facility crossing San Pablo Avenue
 - Pinole Valley Creek facility crossing Henry Avenue
 - Atlas Road and Giant Highway
 - Richmond Greenway crossing at Harbor Way South
 - Richmond Parkway and West Barret Avenue
 - Richmond Parkway and West Macdonald Avenue
 - Richmond Parkway and Goodrick Avenue
 - Richmond Parkway at Parr Boulevard
 - Ohlone Greenway at Moeser Lane
 - Ohlone Greenway at Potrero Avenue
 - Wildcat Creek Trail at Fred Jackson Way
 - Richmond Parkway at San Pablo Avenue
 - Richmond Parkway at Atlas Road
 - Pinole Creek bike facility at Tennent Avenue

- Active Transportation-15: Work with CCTA to conduct, update, and implement a comprehensive countywide Pedestrian Needs Assessment.
- Active Transportation-16: Work with CCTA and local jurisdictions to explore installation of e-bike charging infrastructure in publicly accessible and convenient places, including trails, shared mobility hubs, existing and planned EV charging locations, and near commercial/retail establishments.



Chapter 7: Roadways



The transportation system in Contra Costa, much like the rest of the United States, is built for and around the automobile. While all modes can use them, roadways are primarily geared to the personal automobile and vehicle traffic. This Action Plan monitors roadway and vehicles to ensure service on Contra Costa roadways is adequate. However, it is the intention of this Action Plan that the share of personal automobile travel decreases, particularly single-occupant vehicles, and that Contra Costa roadways become more multimodal over time. Refer to other chapters in this Action Plan to see RTOs and Actions to achieve these goals. It may be the case that some actions in this chapter conflict with the actions in other chapters of this Action Plan. If such a conflict occurs, it will be up to the individual jurisdiction to weigh project or program benefits against one another and the goals of this Action Plan, the subregion, and Contra Costa as a whole. Figure 7-1 shows the West County roadway segments and intersections evaluated in this chapter.

Table 7-1: Summary of Roadway and Vehicle Regional Transportation Objectives

RTO Name	Definition	Existing Target	Proposed 2027 Target	Proposed 2050 Target
Roadways RTO- 1: Freeway Delay Index	Maintain current delay index	Delay index: I-580: 2.5 or less I-80: 3.0 or less SR-4: 2.0 or less	Delay index: I-580: 2.5 or less I-80: 3.5 or less SR-4: 2.0 or less	Delay index: I-580: 2.5 or less I-80: 3.5 or less SR-4: 2.0 or less
Roadways RTO- 2: Freeway Buffer Index	Maintain current buffer index	None	Buffer index: 0.5	Buffer index: 0.5
Roadways RTO- 3: Intersection Level of Service (LOS)	Maintain LOS at select intersections	LOS D LOS E on San Pablo Avenue and San Pablo Dam Road	LOS D In all areas except for downtowns, key school sites, and freeway ramps; LOS E at freeway ramps; no LOS standards for downtowns, key school sites, or Transit Priority Areas (TPAs)	LOS D In all areas except for downtowns, key school sites, and freeway ramps; LOS E at freeway ramps; no LOS standards for downtowns, key school sites, or TPAs
Roadways RTO- 4: Roadway Segment LOS	Maintain LOS on two-lane roadways outside of urban areas	None	LOS E (≤40mph)	LOS E (≤40mph)

Signalized Intersections Other Signalized Intersection RTO Intersection Roadway Routes of Regional Significance Hercules Rural, Existing Route Fwy, Existing Route Pinole Arterial, Existing Route - - Arterial, Future Route Richmond Cerrito Orinda

Figure 7-1: Summary of Roadway and Vehicle Regional Transportation Objectives

October 2022 | Page 55

Freeway RTOs

Freeway Routes of Regional Significance (RRS) in the West County subregion include:

- Interstate 580 from the Alameda County Line to the Marin County Line.
- Interstate 80 from the Alameda County Line to the Solano County Line.
- State Route 4 from I-80 to Cummings Skyway.

Roadways RTO-1: Freeway Delay Index

Maintain Peak-Hour Delay Index on Select Freeway Segments

The delay index is a measure of delay experienced by motorists on a roadway segment during a peak commute hour in a single direction. The delay index is calculated by measuring the time it takes to travel a segment of road during peak-period congested conditions and comparing it to the time it takes to travel the same segment during uncongested, free-flow conditions. The delay index may also be calculated as the ratio of congested speed to uncongested speed, given that the distance is fixed on any given corridor.

The observed baseline and modeled results for freeway delay index on the freeway RRS are shown in Table 7-2. As shown, freeway corridors with especially high levels of delay (greater than 1.5 delay index) include I-80 (westbound in the morning and eastbound in the afternoon) and I-580, where the delay index is greater than 3.0 in the westbound direction in the morning (this result likely reflects delay at the Richmond Bridge toll plaza).

Based on current performance and the future modeled performance, this Action Plan carries forward the delay index standards in the 2017 West County Action Plan, which are 2.5 or less for I-580 and 2.0 or less for SR-4. This Action Plan sets a new target for I-80 of 3.5 or less, which is 0.5 higher than the 2017 West County Action Plan.

Roadways RTO-2: Freeway Buffer Index

Maintain Peak-Hour Freeway Segment Buffer Index on Select Freeway Segments

The buffer index represents the buffer time (or time cushion) that most travelers add to their average travel time when planning trips to ensure on-time arrival. This extra time is added to account for any unexpected delay. The buffer index is expressed as a percentage, and its value increases as reliability gets worse. For example, a buffer index of 40 percent means that, for a 20-minute average travel time, a traveler should budget an additional 8 minutes (20 minutes × 40 percent = 8 minutes) to ensure on-time arrival most of the time. In this example, the 8 extra minutes are called the buffer time. The buffer index is computed as the difference between the 95th percentile travel time and average travel time, divided by the average travel time.

Observed baseline and modeled results are shown in Table 7-2. The observed buffer index for existing conditions and peak direction of travel ranges from 0.04 to 0.85, reflecting a high degree of travel-time variability in some of the corridors. In particular, the I-580 morning a.m. operations seem especially variable.

This Action Plan sets a performance target for the buffer index at 0.50, which means that the extra travel time that must be considered for travelers would be no more than half of the average travel time over the corridor.

Table 7-2: Observed and Baseline Modeled Conditions: Freeways

		2019 Observed		2050 Baselir	ne Modeled
Route of Regional Significance	Avg Speed (Mph) ^a	Delay Index	Buffer Index	Avg Speed (Mph) ^a	Delay Index
Interstate 580					
Eastbound – a.m.	50.9	1.28	0.44	58.3	1.11
Eastbound – p.m.	58.8	1.10	0.09	44.3	1.47
Westbound – a.m.b	19.8	3.28	0.85	28.3	2.29
Westbound – p.m.	60.6	1.07	0.08	29.2	2.23
Interstate 80					
Eastbound – a.m.	60.8	1.07	0.04	43.6	1.49
Eastbound – p.m.	28.8	2.26	0.51	17.0	3.82
Westbound – a.m.	38.2	1.70	0.45	16.8	3.86
Westbound – p.m.	61.5	1.06	0.17	43.7	1.49
State Route 4					
Eastbound – a.m.	56.6	1.15	0.11	54.5	1.19
Eastbound – p.m.	59.3	1.10	0.15	54.9	1.18
Westbound – a.m.	60	1.08	0.12	54.2	1.20
Westbound – p.m.	63	1.03	0.09	54.9	1.18

a) Average speed over corridor as a whole.

b) The observed average speed, delay index, and buffer index for westbound a.m. commute is attributed to the slow-down at the Richmond-San Rafael Bridge Toll Plaza.

Surface Roadway RTOs

Roadways RTO-3: Intersection LOS

Maintain Peak-Hour LOS at Selected Intersections in Urban Areas



This RTO is applied to signalized intersections along specific defined arterial RRS. Signalized Intersection LOS is a delaybased qualitative measure of traffic conditions at a signalized intersection. LOS is expressed in ratings from "A" through "F," with "A" meaning that all traffic clears the intersection in every cycle and "F" meaning that drivers must wait through multiple cycles to clear the intersection. Signalized intersection LOS is determined based on intersection turning movement counts (also called turning/traffic volumes), intersection geometry, and signal timing data. The CCTA Technical Procedures specify that methods documented in the latest edition of the Highway Capacity Manual be used to measure signalized intersection LOS.12 The relationship between average control delay and LOS is shown in Table 7-3, and the key arterial intersections analyzed for LOS are shown in Table C-1 in Appendix C, Transportation Modeling Results.

Congestion in downtown areas often results from economically- and socially positive increased activity, so it is considered acceptable. Congestion at freeway ramps is

often unavoidable since large numbers of trips are concentrated in areas where motorists get onto freeways. Therefore, this Action Plan sets performance targets for signalized intersection LOS for the West County subregion as follows:

- LOS D in all areas except downtowns, at key schools, and freeway ramps.
- LOS E at freeway ramps.
- No LOS standard for downtowns, key schools, or TPAs.

This Action Plan carries forward LOS flexibility in Pedestrian-Bicycle-Transit (PBT) zones as outlined in the existing West County Action Plan. Within specific PBT zones, the RTOs specified in this document will not be applied; instead, the performance standards defined in the relevant jurisdiction's general plan and/or specific plan covering that area will govern. PBT zones shall be within a PDA and are typically areas where transit and active transportation modes are given priority over passenger vehicles.

¹² The 7th edition of the *Highway Capacity Manual* was published by the Transportation Research Board in January 2022.

Table 7-3: Intersection LOS Definitions

Control Delay (Seconds/Vehicle)	Level of Service (LOS)
≤10	A
>10–20	В
>20–35	С
>35–55	D
>55–80	E
>80	F

Source: Highway Capacity Manual, 6th edition, Exhibit 19-8

Roadways RTO-4: Roadway Segment LOS

Maintain Peak-Hour Segment LOS on Selected Two-Lane Roadways Outside of Urban Areas

Roadway segment LOS is a measure of traffic efficiency and smoothness of flow along roadway segments that are not constrained by a nearby traffic signal. This has been calculated in accordance with the methods specified in the 2010 *Highway Capacity Manual* using average speed for Class I highways (Class I highways are two-lane facilities in largely rural areas that motorists expect to traverse at relatively high speed).

For the West County subregion, this metric is applied only to San Pablo Dam Road from Castro Ranch Road to Bear Creek Road. The segment LOS is related to average speed, as shown in Table 7-4. Table 7-5 lists the two-lane roadway corridors analyzed for the West County subregion and reports the existing and forecasted LOS. The observed average speed for existing conditions varies between 41 and 49 mph, corresponding to LOS C and D. The modeled average speeds for 2050 are lower than the observed 2019 average speeds.

This Action Plan sets a performance target for this metric at LOS E on San Pablo Dam Road, which appears to be achievable through 2050, and which corresponds to an average speed across the corridor of under 40 mph.¹³

¹³ Note that a speed of 40 mph is modeled for portions of San Pablo Dam Road that are outside of urban areas and it is possible that speeds decrease in more urbanized portions of the roadway.

Table 7-4: LOS for Two-Lane Roadways

LOS	Average Speed (MPH)
A	>55
В	>50-55
С	>45-50
D	>40-45
E	≤40
F	>55

Source: Highway Capacity Manual 2010, Exhibit 15-3

Table 7-5: Roadway Corridor LOS for Two-Way Roadways Outside Urban Areas

			20	19	20	50
Route of Regional Significance	Time of Day	Direction	Avg Speed (MPH)	LOS	Avg Speed (MPH)	LOS
San Pablo Dam Rd	A.M.	EB	41.6	D	39.5	E
San Pablo Dam Rd	P.M.	EB	49.4	С	39.8	E
San Pablo Dam Rd	A.M.	WB	47.3	С	39.8	Е
San Pablo Dam Rd	P.M.	WB	46.3	С	30.5	Е

Source: Inrix Roadway Analytics, CCTA Travel Demand Model

Actions

The following actions are needed to achieve the RTO targets and to implement other goals and policies of this Plan, the Countywide Transportation Plan, and other regional long range planning documents with shared priorities:

- Roadways-1: Complete necessary operational improvements (e.g., protected turn lanes, synchronized signal timing, auxiliary lanes) on freeways, at intersections and on roadway segments that are needed to maintain the RTOs in this Action Plan, while balancing these improvements against the objectives and actions regarding other modes and issues covered by this Action Plan.
- Roadways-2: Complete the reconstruction of the I-80/San Pablo Dam Road interchange.
- Roadways-3: Complete the improvements associated with the I-80/Central Avenue interchange.
- Roadways-4: Implement transit priority improvements in the West County service area, and continue to work with Caltrans on refinement and monitoring of the ICM program.
- Roadways-5: Reconstruct part or all of the SR-4 and I-80 interchange to improve transit access to the Hercules Transit Center, and work with local jurisdictions to identify any other ramp reconfiguring projects.
- Roadways-6: Implement the recommended actions in the I-80 Corridor System Management Plan.
- Roadways-7: Work with CCTA to complete a countywide goods movement plan that promotes greater use of technology for communications and scheduling, funding for equipment upgrades for air quality improvements with cleaner technology, and an advocacy platform for goods movement and guidance for local jurisdictions.
- Roadways-8: Improve the operational efficiency of freeways and arterial streets through effective corridor management strategies, such as ramp metering, traffic operations systems, Intelligent Transportation Systems improvements, HOV/HOT lane and bypass lanes, and others to support a cohesive transportation system for all modes.
- Roadways-9: Work with CCTA, Caltrans, California Highway Patrol, and local jurisdictions to continue studying the feasibility of pilot and long-term programs for bus on shoulder, which may include examining legislation that should change.
- Roadways-10: Work with CCTA, Caltrans, and California Highway Patrol to develop a program to track HOV/HOT and toll lane violators.
- Roadways-11: Work with CCTA and local jurisdictions to develop a program to discourage diversion from freeways and cut-through travel on surface roadways by developing traffic management programs, increasing trip capacity on freeways, completing freeway operational improvements, implementing traffic-calming measures on surface roadways, and exploring surface roadway redesign to support active and public transit modes.
- Roadways-12: Develop a program to establish, operate, and maintain existing and additional public or private park-and-ride facilities at appropriate locations, including shared-use agreements at activity centers with underutilized parking spaces.

West County Action Plan

- Roadways-13: Participate in evaluations of West County freeways that may involve proposed changes to managed lanes, such as HOV lane modifications, special-purposes lanes, or HOT/Express Lanes.
- Roadways-14: Maintain pavement management systems and schedules, and continue to seek additional funding for local roadway maintenance.
- Roadways-15: Conduct a study to consider modifications to 23rd Street to convert it to a balanced multimodal corridor that emphasizes transit and active transportation over vehicles, building on the concepts that are already in the City of San Pablo's 23rd Street Specific Plan and the Richmond Bay Specific Plan
- Roadways-16: Work with WCCTAC, local jurisdictions, and CCTA to seek funding to implement recommendations of the North Richmond Truck Route Study (or other mutually agreed-upon implementation measures) to improve connectivity to designated truck routes, discourage nonlocal heavy truck traffic on local streets, and improve public health and safety in West County communities.
- Roadways-17: Explore options to extend the truck-climbing lane on Cummings Skyway and to implement a Class II bike lane on Cummings Skyway between San Pablo Avenue and Franklin Canyon Road.
- Roadways-18: Participate in the San Pablo Avenue Multimodal Corridor Study with the goal of enhancing the street as a multimodal corridor, and implement the recommendations from the study once it is approved.
- Roadways-19: Develop one or more subregional corridor plans for key streets such as 23rd Street and Richmond Parkway to provide adequate roadway capacity for local and subregional travel while also including both public transit and active transportation modes and nonmodal transportation issues such as equity, climate change, safety, and technology.

This page intentionally left blank.



West County Action Plan

Chapter 8: Safety



The safety of the transportation system affects each person that lives, works, or recreates in Contra Costa, regardless their age or the mode by which they travel. Whether someone is traveling in a vehicle or using active transportation, there is risk of collision on any transportation facility. It is the goal of Contra Costa, in conjunction with many jurisdictions around the world, to eliminate the number of collisions that occur, particularly collisions between vehicles and those using active transportation modes. CCTA has published the *Vison Zero & Systemic Transportation Safety "How To" Policy and Implementation Guide* and encourages local jurisdictions to adopt and implement Vison Zero action plans. In addition, an objective in the Contra Costa Countywide Bicycle and Pedestrian Plan is to "reduce the rate of pedestrian and bicycle fatalities and injuries per capita". In alignment with the Vision Zero philosophy, this Action Plan sets performance targets at zero fatalities and severe injuries for all collisions.

Table 8-1: Summary of Regional Transportation Objectives: Safety

RTO Name	Definition	Existing Target	Proposed 2027 Target	Proposed 2050 Target
Safety RTO-1: KSI Collisions	Eliminate collisions that result in fatality or severe injury	None		
Safety RTO-2: Active Transportation Collisions	Eliminate KSI collisions involving users of active transportation	None		nd severe injury sions ^a
Safety RTO-3: Active Transportation Collisions near Schools ^b	Eliminate active transportation-involved KSI collisions occurring within 500 feet of schools	None		

a) CCTA codified Vision Zero work through Resolution 21-40-G which adopts the Contra Costa Countywide Transportation Safety Policy and Implementation Guide for Local Agencies.

RTOs

The RTOs in this section are based on the injury and fatality collisions reported by the Transportation Injury Mapping System (TIMS). 14 TIMS collision records represent cleaned and geocoded data compiled by the Statewide Integrated Traffic Records System maintained by the California Highway Patrol. The statistics reflect the most recent four years of available data but exclude data from 2020 due to pandemic conditions (include January 1, 2016, through December 31, 2019). CCTA and the West County jurisdictions understand that there have been collisions since this time and that they may occur in locations that are not captured in these point-intime data. However, these data are intended to be a sampling and do not represent all KSI collisions. The number of



collisions reported in this chapter are recognized to represent an undercount of total collisions because not all collisions, especially minor ones, are reported to the police.

b) Schools in this analysis refer to all public and private K-12 schools.

¹⁴ Transportation Injury Mapping System (TIMS), Safe Transportation Research and Education Center, University of California, Berkeley, 2022.

Safety RTO-1: KSI Collisions

Eliminate Killed or Severely Injured (KSI) Collisions in the Subregion

This RTO tracks the number of severe injury or fatality collisions from the TIMS data set. The collision locations are depicted on Figure 8-1, and Table 8-2 summarizes the collisions by type.

During the analysis time frame, there were 413 severe injury or fatality collisions throughout West County—76 fatal collisions and 337 severe injury collisions. The most common types of collision were vehicle/pedestrian, hit object, and broadside collisions.

Safety RTO-2: Active Transportation Collisions


Eliminate Collisions in the Subregion that Involve Users of Active Transportation

This RTO tracks the number of bicycle- or pedestrian-involved collisions from the TIMS data set. The collision locations for the West County subregion are depicted on Figure 8-1 and summarized by severity in Table 8-3. During this time frame, there were 588 bicycle- or pedestrian-involved collisions, including about 14 percent of all injury and fatality collisions. Thirty of the bicycle or pedestrian collisions resulted in fatalities and 102 resulted in severe injury.

Safety RTO-3: Active Transportation Collisions Near Schools

Eliminate Active Transportation Collisions Within 500 Feet of a School

This RTO tracks the number of bicycle- or pedestrian-involved collisions that occur within 500 feet of school campuses. These collision locations are also depicted on Figure 8-1. A total of 68 collisions occurred near school campuses, 48 of which involved collision with a pedestrian and 21 with a bicyclist, including one involving both a pedestrian and bicyclist. These collisions also include one fatal crash.



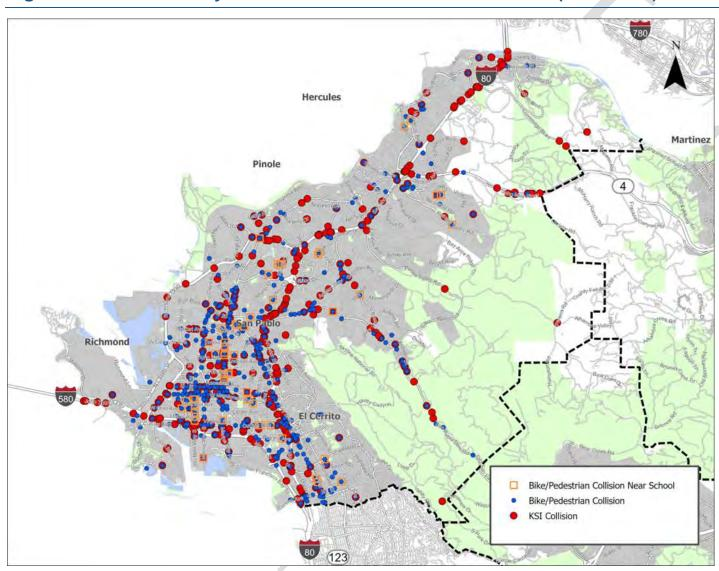


Figure 8-1: KSI And Bicycle or Pedestrian-Involved Collisions (2016-2019)¹⁵

Draft October 2022 | Page 67

¹⁵ Note that KSI collisions involving a bicycle or pedestrian are shown with both a blue and red dot.

Table 8-2: KSI Collisions by Type: West County Subregion, January 1, 2016, through December 31, 2019

Collision Type	2016	2017	2018	2019	Number of Collisions
Not Stated	2	1		1	4
Head-On	10	6	11	10	37
Sideswipe	10	11	8	10	39
Rear-End	13	6	20	15	54
Broadside	13	11	22	23	69
Hit Object	23	17	18	23	81
Overturned	3	5	3	10	21
Vehicle/Pedestrian	18	25	28	26	97
Other	2	2	3	4	11
Total	94	84	113	122	413

Source: Transportation Injury Mapping System and DKS Associates.

Table 8-3: Bike and Pedestrian Collisions by Severity: West County Subregion, January 1, 2016, through December 31, 2019

Severity	2016	2017	2018	2019	Total Bike and Pedestrian Collisions
Fatal	6	6	8	10	30
Injury (Severe)	22	23	29	28	102
Injury (Other Visible)	53	54	37	61	205
Injury (Complaint of Pain)	44	60	83	64	251
Total	125	143	157	163	588

Source: Transportation Injury Mapping System and DKS Associates.

Actions

The following actions are needed to achieve the RTO targets and to implement other goals and policies of this Plan, the Countywide Transportation Plan, and other regional long range planning document with shared priorities:

Safety-1: Work with regional and local agencies to increase the level of multimodal public awareness about bicycle and pedestrian safety and to reduce injuries due to vehicleinvolved collisions.

Safety-2: Work with CCTA to develop

- a program to coordinate the collection and analysis of safety data, identify areas of concern, and propose safety-related improvements and user awareness so as to support state and federal safety programs and performance measures.
- Safety-3: Work with CCTA, California Highway Patrol (CHP), and Caltrans to prepare an incident management plan for West County freeways.
- Safety-4: Work with CCTA to implement the Countywide Vision Zero Framework and Safe System Approach to project scoping and delivery.
- Safety-5: Conduct a study, led by WCCTAC, to identify all safety-related transportation improvements needed within 500 feet of schools.
- Safety-6: Work with CCTA, MTC, and East Bay Regional Park District (EBRPD) to study and mitigate the safety impacts of electric bicycles and other micromobility devices on local trails and streets, with the aim of eventually allowing electric bicycles, e-scooters, and other micromobility devices on all of these facilities.

Project Highlight!

East Bay Regional Park District Board of Directors approved a one-year pilot program in 2017 to allow e-bikes on three regional trails.

Safety-7: Improve the safety of high-incident local roadways through physical changes, signage, technology, education, enforcement, or other tools.



West County Action Plan

Chapter 9: Equity



All members of the Contra Costa community should have equal access to various transportation options, jobs, and services. The West County subregion has several Equity Priority Communities (EPC) whose residents are documented to have lower socioeconomic status than the Bay Area as a whole. Therefore, this Action Plan looks at several components of the transportation system in terms of access to mobility, jobs, and services.

Table 9-1: Summary of Equity Regional Transportation Objectives

RTO Name	Definition	Existing Target	Proposed Proposed 2027 Target 2050 Target	
Equity RTO-1: EPC Low-Stress Bike Network	Proportion of the LSBN that is contiguous and complete in EPCs, as compared to West County as a whole	None	Maintain level of contiguous LSBN completion to match or exceed that of West County as a whole	
Equity RTO-2: Collisions in EPCs	Proportion of KSI collisions that occur in EPCs, as compared to West County as a whole	None	Lower collision rates to match West County as a whole	
Equity RTO-3: EPC Job Access: Driving	Share of jobs accessible by EPCs residents with a 30-minute drive, as compared to West County as a whole	None	Increase job access to match West County as a whole	
Equity RTO-4: EPC Job Access: Transit	Share of jobs accessible by EPCs residents with a 45-minute transit trip, as compared to West County as a whole	None	Maintain existing job access to match or exceed that of West County as a whole	
Equity RTO-5: EPC Access to High- Quality Transit	Total number of EPC acres within a high-quality transit buffer, as compared to West County as a whole	None	Maintain access to high quality transit to match or exceed that of West County as a whole	

RTOs

Equity RTO-1: EPC Low-Stress Bike Network Completion

Ensure that the Proportion of the Countywide LSBN That Has Been Completed in the Subregion Is Equal To or Greater Than the Proportion Completed in the Subregion as a Whole

The status of the entire West County portion of the LSBN is shown on Figure 9-1. If the entire LSBN in the West County subregion were completed, it would result in 144.6 miles of Class I and Class IV facilities.

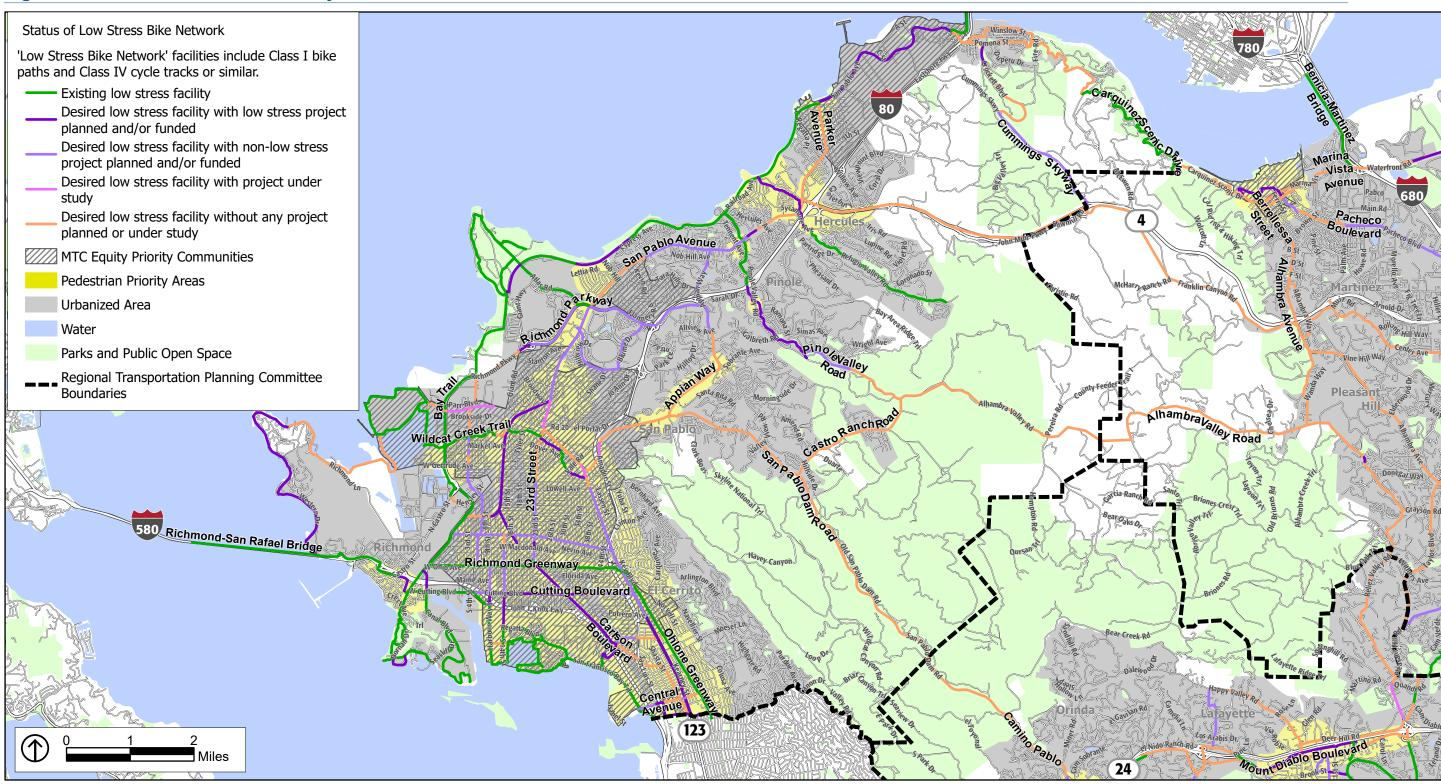
Table 9-2 breaks down the portions of the LSBN that are at varying stages of completeness in both the entire subregion and in EPC areas. Table 9-2 shows that 37 percent of the LSBN is already complete for both the entire subregion and within EPCs. A slightly larger proportion of the LSBN has a project planned and/or funded to complete a low stress facility, with 23 percent in EPCs compared to 17 percent subregion-wide. The case is similar for portions of the LSBN in EPCs that have a non-low stress facility planned and/or funded—22 percent in EPCs compared to 16 percent subregion-wide. EPC areas also have a slightly higher proportion of the LSBN under study—3 percent compared to 1 percent for non-EPC areas. The proportion of the LSBN with no low stress facility planned or under study is higher for the subregion—29 percent subregion-wide compared to only 16 percent in EPCs. Therefore, EPCs are generally better off in terms of having LSBN projects planned and/or funded and having other active transportation improvements (non-low stress) proposed or under study.

This Action Plan sets a performance target for the subregion to maintain the level of LSBN completion to either match or exceed that of the entire West County subregion. As shown in Table 9-2 and described above, West County EPCs already fare better than non-EPCs in West County in regard to LSBN completion.

Table 9-2: Proportion of the West County LSBN That Is Complete in EPCs

Status of Facility	Entire Subregion Miles	Entire Subregion Percentage	EPC Miles	EPC Percentage
Existing Low-Stress Facility	53.5	37%	19.1	37%
Desired Low-Stress Facility with Low Stress Project Planned and/or Funded	23.9	17%	11.8	23%
Desired Low-Stress Facility with Non-Low Stress Project Planned and/or Funded	23	16%	11.5	22%
Desired Low-Stress Facility with Project Under Study	1.7	1%	1.7	3%
Desired Low-Stress Facility without any Project Planned or Under Study	42.5	29%	8.1	16%

Figure 9-1: Status of the West County LSBN in EPCs



Source: ABAG/MTC, 2021, 2019; CCTA, 2022; ESRI, 2021; PlaceWorks, 2022.

Note: The status of specific segments on this map is taken from the CCTA 2018 Countywide Bicycle and Pedestrian Plan (CBPP) project list, the revised 2022 CBPP project list, adopted Bike and Pedestrian Master Plans from individual jurisdiction, and consultation with local staff. "Desired Low Stress Network" refers to what the entire Low Stress Bike Network would look like upon completion, per the 2018 CBPP.

WEST CONTRA COSTA COUNTY LOW-STRESS BIKE NETWORK

Equity RTO-2: Collisions in EPCs

Ensure that the Proportion of KSI and Active Transportation-Involved Collisions in EPCs in the Subregion Is Equal To or Less Than the Proportion of the Subregion's Population Living in EPCs

This metric tracks the rate of collisions that occur within EPCs compared to the rate for the entire West County subregion. As shown in Table 9-3, the collision rates in EPCs in West County are far higher (1.39 collisions per 1,000 population) than the rate in West County as a whole (0.39 collisions per 1,000 population). Actions in this plan are intended to improve roadway safety in West County's EPC so as to address this disparity.

Table 9-3: KSI and Bike- or Pedestrian-Involved Collision Rates

Callinian Type		Collisions -2019)	2019 Po _l	oulation ^a		nnual 1,000s) per lation
Collision Type	West County	West County EPCs	West County	West County EPCs	West County	West County EPCs
KSI	413	211	266,824	38,086	0.39	1.39
Bike- or Ped- Involved	588	419	266,824	38,086	0.55	2.75

a) Population from American Community Survey 2019 Five Year Estimates Table B01003.

Equity RTO-3: EPC Job Access: Driving

Ensure That the Number of Jobs That Can Be Reached by EPC Residents with a 30-Minute Drive Is Equal To or Greater Than the Number of Jobs That Can Be Reached with a 30-Minute Drive by All Residents in the Subregion

This metric conveys the average number of jobs per capita within a 30-minute peak period drive for all West County TAZs compared to all TAZs within West County EPCs. The number of jobs corresponds to those used in the travel demand model demographic inputs. As shown in Table 9-4, within a 30-minute drive, there are on average 491 accessible jobs per West County subregion resident and 465 accessible jobs per West County subregion resident within an EPC. By 2050, the averages are projected to increase to 620 and 644, respectively. This means that there was an average of 26 fewer jobs per capita accessible by driving to West County residents that live inside of an EPC in 2019 when compared to West County as a whole. 2050 projections predict that this gap will close, and EPC residents will end up with 24 more jobs per capita accessible by a 30 minute drive than those living in West County as a whole.

The Action Plan sets a performance target for this RTO that the average number of jobs per capita within the EPCs that are accessible by a 30-minute drive should be at least equivalent to that for the subregion as a whole. As noted above, this target is not currently being met, but it is predicted to be met by 2050.

Table 9-4: Average Auto Accessible Jobs per Capita (30-Minute Time Shed)

Geography	2019 Average Jobs per Capita	2050 Average Jobs per Capita
West Subregion	491	620
West Subregion EPCs	465	644

Equity RTO-4: EPC Job Access: Transit

Ensure That the Number of Jobs That Can Be Reached by EPC Residents with a 45-Minute Transit Trip Is Equal To or Greater Than the Number of Jobs That Can Be Reached with a 45-Minute Transit Trip by All Residents in the Subregion

This metric conveys the average number of jobs per capita within a 45-minute peak period transit ride for all West County TAZs compared to all TAZs within West County EPCs. The number of jobs corresponds to those used in the travel demand model demographic inputs. As shown in Table 9-5, there are, on average, 672 jobs per West County resident and 749 jobs per West County resident within an EPC that are accessible with a 45-minute transit ride. By 2050, the averages are projected to increase to 727 and 873, respectively. This means that more jobs are already accessible via a 45-minute transit ride for EPC residents than is the case for West County residents as a whole.

This Action Plan sets a performance target for this RTO that the average number of jobs per capita within a 45-minute transit ride for EPC residents should be at least equivalent to that of the subregion. The West County subregion currently meets this target and is projected to maintain it through 2050.

Table 9-5: Average Transit Accessible Jobs per Capita (45-Minute Time Shed)

Geography	2019 Average Jobs per Capita	2050 Average Jobs per Capita
West Subregion	672	727
West Subregion EPCs	749	873

Equity RTO-5: EPC Access to High Quality Transit

Ensure That the Proportion of Urbanized EPC Land Area in the Subregion Served by High-Quality Transit Is Equal To or Greater Than the Urbanized Land Area Served by High-Quality Transit in the Subregion as a Whole

As shown on Figure 9-2 and in Table 9-6, approximately half of EPC areas in West County are not within a quarter mile of high frequency bus stops with 15-minute headways or less, or within a half mile of rail or ferry terminals. Table 9-6 indicates that only 55 percent of EPC acreage is within the high-quality transit buffer. However, this figure is better when compared to the urbanized portions of West County as a whole, which have 46 percent of their land area with good access to high-quality transit. High quality transit is generally more accessible (by 9 percent) in EPCs than in West County as a whole.

The Action Plan sets a performance target that the subregion should aim to maintain EPC access to high quality transit at or above the levels that exist for West County as a whole.

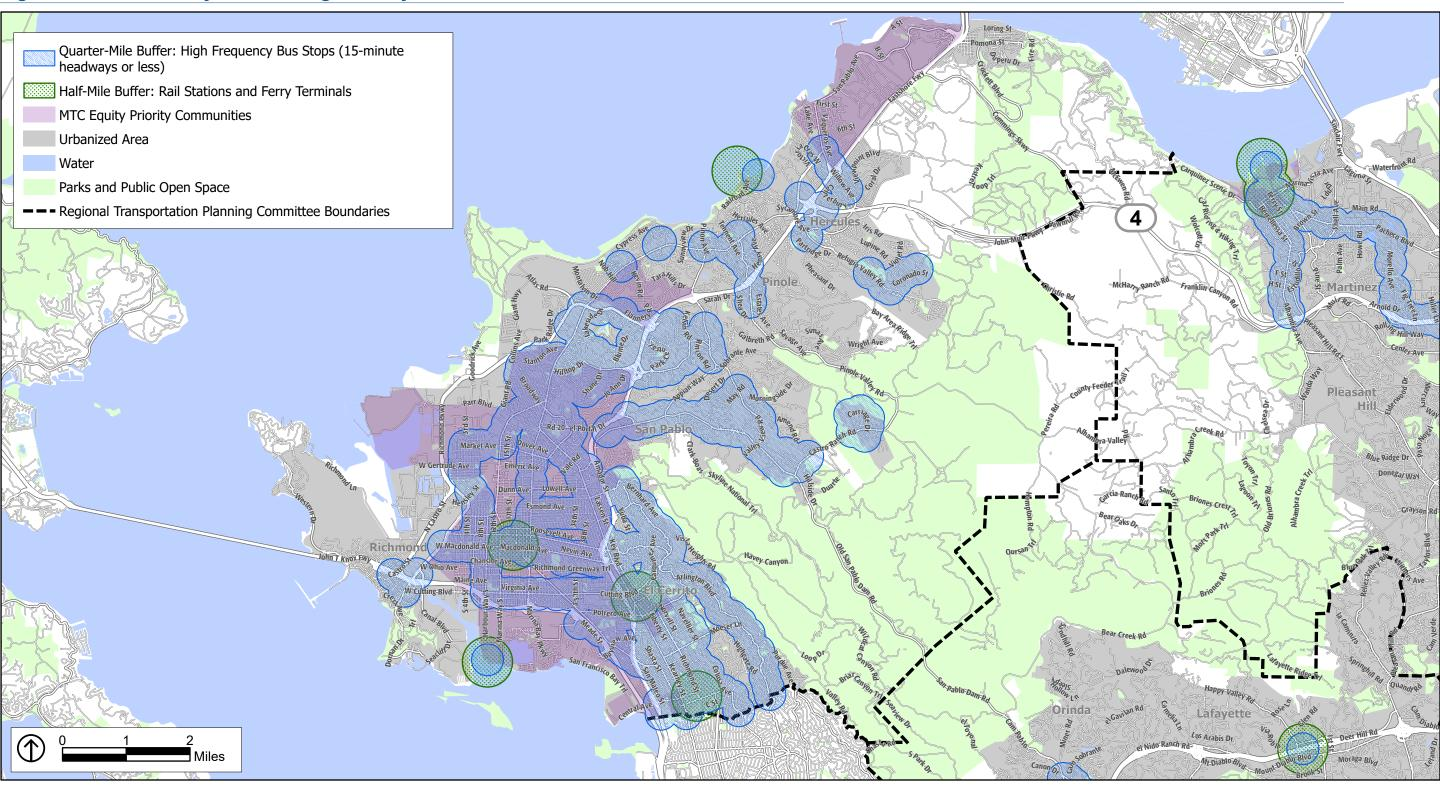
Table 9-6: West County EPC Acres in Relation to High-Quality Transit

	Non-EPC Acres	Proportion of Non- EPC Acres	EPC Acres	Proportion of Total EPC Acres
Within high-quality transit buffer	15,223	46%	6,134	55%
Not within high-quality transit buffer	17,731	54%	4,982	45%
Total acres	32,954	100%	11,116	100%

All figures are for urbanized areas only



Figure 9-2: West County EPC and High Quality Transit



Source: CCTA, 2021; ESRI, 2021; PlaceWorks, 2022.

WEST CONTRA COSTA COUNTY EQUITY PRIORITY COMMUNITIES AND HIGH-QUALITY TRANSIT

Actions

The following actions are needed to achieve the RTO targets and to implement other goals and policies of this Plan, the Countywide Transportation Plan, and other regional long range planning documents with shared priorities:

- Equity-1: Conduct a study to identify strategies to increase low-income residents' access to transit hubs, jobs, and areas with goods and services (for example, in West County, the study could explore enhancing existing transit hubs, constructing new transit hubs, and first/last mile solutions).
- Equity-2: Increase express bus service to regional job centers, particularly those with low-income workers, inside and outside of the subregion.
- Equity-3: Increase access to car sharing services for low-income residents and support financial incentives for using them.
- Equity-4: Increase high frequency transit lines and stops in EPC areas.
- Equity-5: Conduct a study of KSI hotspots in low-income areas to identify needed safety improvements, then implement the identified improvements.



West County Action Plan

Chapter 10: Climate Change



As described in Chapter 2, climate change is one of the greatest challenges facing the planet, and transportation is one of the largest contributors of greenhouse gas (GHG) emissions. The transportation system not only contributes to climate change, but is vulnerable to its impacts, such as extreme weather and sea level rise. This chapter includes several RTOs aimed at reducing the impact that the transportation system has on climate change.

Table 10-1: Summary of Climate Change Regional Transportation Objectives

RTO Name	Definition	Existing Target	Proposed 2027 Target	Proposed 2050 Target
Climate Change RTO-1: Single-Occupant Vehicle (SOV) Mode Share	Decrease SOV mode share per capita	None	48% for commute trips	33% for commute trips
Climate Change RTO-2: Carpool Mode Share	Increase carpool mode share	None	17% for commute trips	20% for commute trips
Climate Change RTO-3: Vehicle Miles Traveled	Decrease VMT per capita	None	22.7 VMT	21 VMT
Climate Change RTO-4: Greenhouse Gas (GHG) Emissions	Decrease GHG emissions per capita	None	15 lbs per capita	Zero transportation related
Climate Change RTO-5: Zero Emission Vehicles	Increase registered electric vehicles	None	50% market penetration	100% market penetration

RTOs

Climate Change RTO-1: SOV Mode Share

Reduce the Mode Share of Single-Occupant Vehicles in the Subregion

As shown in Table 2-2 in Chapter 2, 64 percent of total West County work trips were by single-occupant vehicles, compared to 68 percent of total Contra Costa work trips. Table 2-2 and Table 2-3 illustrate that the 2050 projections predict that this number will decrease to 62 percent of home-to-work mode share based on residence location and 72 percent based on job location by 2050. Meanwhile, 2050 projections predict that 62 percent of all trips made by West County residents (not strictly commute

trips) will be taken by single-occupant

vehicles by 2050.

This Action Plan sets a performance target for single-occupant vehicle work commute mode share in the West County subregion—48 percent for home-to-work trips in 2027 and 33 percent in 2050. These numbers have been derived by reducing future single-occupant vehicle mode share by the targeted increases in transit, bike, and walk trip mode share, and also by assuming an increase in carpooling (multiple-occupant vehicle) mode share to 20 percent.

Climate Change RTO-2: Carpool Mode Share

Increase the Mode Share of Carpooling in the Subregion

As discussed above, reducing the single-occupant vehicle mode share will require increases in the other modes, including carpooling. Therefore, this Action Plan sets a target of 20 percent of commute trips to be made by carpooling by 2050, with an interim target of 18 percent by 2027.

Climate Change RTO-3: Vehicle Miles Traveled

Reduce Vehicle Miles Traveled per Capita in the Subregion

This Action Plan considers total VMT for county and subregion residents. The 2020 VMT study conducted for CCTA by consultant Fehr & Peers found that 2018 VMT per service population in the West County subregion was 23.5, and for Contra Costa County was 30.3 VMT per service population.

The California Air Resources Board's 2017 Scoping Plan: Identified VMT Reductions and Relationship to State Climate Goals¹⁶ states that California needs to reduce daily per capita VMT to 21 to achieve carbon neutrality, which is the State's goal for 2045. Based on this recommendation and the finding of the Action Plan Update, this Action Plan sets a goal for 2050 to reduce VMT per capita to 21 VMT per service population in the West County area. Using a straight-line projection for reductions from 2018 until 2050, this would mean a reduction of 4 percent to 22.7 VMT per capita by 2027.

Table 10-2: VMT per Service Population

	2018	2050
West County	23.5	22.7
Contra Costa County	30.3	28.2

Sources: Fehr and Peers, 2020; DKS and CCTA Travel Demand Model, 2022.

¹⁶ California Air Resources Board, 2017 Scoping Plan: Identified VMT Reductions and Relationship to State Climate Goals, January 2019, https://ww2.arb.ca.gov/sites/default/files/2019-01/2017_sp_vmt _reductions_jan19.pdf.

Climate Change RTO-4: Greenhouse Gas Emissions

Reduce Transportation Greenhouse Gas Emissions per Capita in the Subregion

This metric reflects the total daily VMT occurring on roadways within the planning area, including commercial vehicle trips and through traffic, but does not include estimates of VMT occurring outside the travel demand model boundaries. The EMFAC emissions model has been used to translate this total daily roadway VMT into GHG emissions (specifically, CO₂).¹⁷ The emissions outputs also reflect assumptions about the future vehicle fleet.

The target for this metric is zero tons of transportation related emissions by 2050 or about a one-third reduction in GHG per capita by 2027. With the currently estimated 23 pounds of GHG per capita, this translates to a 2027 target of about 15 pounds per capita. Although transportation-related CO₂ emissions are projected to fall by 2050, more work is needed to reach the target of zero.



Table 10-3: Average Daily Transportation-Related GHG per Capita

		2019		2050		
	Population	CO ₂ Emissions (Tons)	CO ₂ Emissions Per Capita (Lbs)	Population	CO ₂ Emissions (Tons)	CO ₂ Emissions Per Capita (Lbs)
West County	268,649	3,038	22.62	309,913	1,927	12.43
Contra Costa County	1,148,922	13,734	23.91	1,457,615	8,737	11.99

Sources: DKS Associates; EMFAC 2021; CCTA Travel Demand Model.

¹⁷ California Air Resources Board, EMFAC, v1.0.2, Scenario Analysis, 2021.

Climate Change RTO-5: Zero Emission Vehicles

Increase Ownership of Zero-Emission Vehicles in the Subregion

This RTO tracks the number of battery electric vehicles "on the road," with the goal of increasing total electric vehicle (EV) penetration. Data as of April 2021, the most recent report date, are shown in Table 10-4 for West County as well as all of Contra Costa County for comparison. West County currently has 4,258 EVs compared to 21,609 in the county overall.

Under a regulation approved by the California Air Resources Board, 35 percent of new passenger vehicles sold in the state must be powered by batteries or hydrogen by 2026, and 100 percent by 2035. Currently, 12.4 percent of new vehicles sold in California are zero-emission vehicles (ZEV), and ZEVs make up about 2 percent of the light duty vehicle fleet in Contra Costa County.

By executive order, California has set a target of one million ZEVs on the road by 2025 and five million ZEVs by 2030.¹⁹ Since West County accounts for about 0.7 percent of the state's population, this suggests that the subregion should have about 6,800 ZEVs by 2025 and 34,000 ZEVs by 2030. A straight-line extrapolation of this number through 2050 suggests about 162,000 ZEVs in West County by 2050.

With all the above factors in mind, this Action Plan sets a target of 100 percent of the fleet (vehicles on the road), contrasted to the estimated existing EV fleet penetration of about 2 percent. The estimated number of light duty vehicles currently based in West County is about 218,000.

Table 10-4: Electric Vehicles by Subregion as of April 2021

Area	Battery Electric Vehicles
Central County	4,879
East County	2,926
Lamorinda	3,141
Tri-Valley ^a	15,262
West County	4,258
Contra Costa County (unincorporated)	21,609

Source: California Energy Commission (2022). California Energy Commission Zero Emission Vehicle and Infrastructure Statistics. Data last updated April 2022. Retrieved June 29, 2022 from http://www.energy.ca.gov/zevstats.

Note: Correspondence of zip codes to RTPC boundaries is approximate.

a) Includes both the Contra Costa and Alameda County portions of the Tri-Valley.

¹⁸ California Air Resources Board, Advanced Clean Cars II.

¹⁹ Executive Order B-16-2012 and Executive Order B-48-18.

Actions

The following actions are needed to achieve the RTO targets and to implement other goals and policies of this Plan, the Countywide Transportation Plan, and other regional long range planning documents with shared priorities:

- Climate Change-1: Work with 511 Contra Costa to expand Transportation Demand Management (TDM) programs, adopt local TDM plans, and conduct regular monitoring and reporting for program effectiveness.
- Climate Change-2: Continue to implement a program to support deployment of high-quality, fast, and diverse electrical vehicle and bus chargers in the subregion.
- Climate Change-3: Continue to promote electric vehicle ownership by offering financial incentives and providing educational programs and demonstrations.
- Climate Change-4: Work with regional agencies, local employers, and schools to increase tele-work, compressed work weeks, alternative work locations, and flex schedules, and provide pretax employer transportation benefit programs.

511 Contra Costa

511 Contra Costa is a countywide transportation demand management program that strives to reduce traffic congestion and improve air quality through public education, resources, and tools that promote mobility options other than solitary driving. Some of its incentives and programs are Safe Routes to School, E-bike Rebates, Guaranteed Rides Home, and Free Bus Pass for Students. In 2021, 511 Contra Costa helped eliminate 50 million pounds of pollution by shifting drivealone trips to transit, shared rides, biking, and walking.

- Climate Change-5: Work with local transit agencies, regional policymakers, and private entities to promote pooled regional ridesharing services.
- Climate Change-6: Coordinate with impacted jurisdictions, property owners, and other applicable agencies that own or maintain Routes of Regional Significance that would be impacted by sea level rise, to coordinate and plan for inundation mitigation.
- Climate Change-7: Enable regional agencies and local jurisdictions to refer to the Adapting to Rising Tides Adaptation Roadmap when planning for sea level rise.
- Climate Change-8: Study and explore parking management and curb and policy options that would address parking minimums and maximums curbside usage.
- Climate Change-9: Adopt local policies that prioritize mobility for GHG-reducing modes of transportation.

West County Action Plan

Chapter 11: Innovation and Technology



As discussed in Chapter 2, innovation and technology, coupled with current projects and programs, will reduce congestion, improve air quality, and provide new mobility options for all West County residents. RTOs and actions in this chapter are created to ensure that CCTA and West County jurisdictions are leveraging various transportation technologies and will adopt new ones as they emerge to ensure the region stays at the forefront of technological innovation in the transportation system. New technology can be difficult to track because there are so many unknowns, so this Action Plan only includes one Innovation and Technology RTO. However, several actions are in this chapter to ensure that innovation and technology are key components of the work that will be implemented for the Action Plan, with the ultimate goal to expand Innovation and Technology RTOs in the next Action Plan update.

Autonomous Vehicles

Though it is not yet available to all consumers, full vehicle autonomy could increase safety by removing human error from chains of events that can lead to an accident and by detecting an oncoming threat faster than a human. Other prospective benefits of autonomous vehicles are increased accessibility for underserved communities, reduced need for parking space when used for car share, and reduced traffic through improved communication technology like Connected Autonomous Vehicles (CAVs).

Table 11-1: Summary of Innovation and Technology Regional Transportation Objective

RTO Name	Definition	Existing Target	Proposed 2027 Target	Proposed 2050 Target
Innovation and Technology RTO-1: Signal Interconnection Project	Increase connected signals	None	To be determined	To be completed by 2027

RTOs

Innovation and Technology RTO-1: Signal Interconnection Project

Complete the Project to Upgrade Traffic Signals to Regional Ethernet and/or Fiber Optic Interconnection

Traffic signal interconnection establishes a connection among individual traffic signals and a central management system, enabling remote access to the signals from a traffic management or operations center. Interconnections allow signal timings to be adjusted remotely during regular day-to-day operations, major incidents, and special events. Regional interconnection also enables cross-jurisdiction communications, coordination, and data exchange to respond to varying traffic conditions.

CCTA is currently working on a new project to identify and implement improvements to traffic signals in each subregion. CCTA will work with West County's jurisdictions to interconnect selected signals in El Cerrito, Hercules, Pinole, Richmond, and San Pablo, using funding primarily from MTC's One Bay Area Grant Cycle 3 program. Since this effort is already underway, the target for this RTO is the completion of signal interconnection improvements by 2027. There is no additional target for 2050 because there are no plans for a further interconnection program.

Actions

The following actions are needed to achieve the RTO targets and to implement other goals and policies of this Plan, the Countywide Transportation Plan, and other regional long range planning documents with shared priorities:

- Innovation and Technology-1: Promote the investigation and development of transportation-related innovations that reduce emissions and improve air quality and public health.
- Innovation and Technology-2: Interconnect the West County signal system to enable remote access to the signals from a traffic management or operations center. These signals to be interconnected are yet to be identified, but will be selected based the following criteria:
 - On Routes of Regional Significance
 - In or providing access to a PDA, downtown or commercial district
 - Presence of bus routes at the intersection
 - Connection to BART
 - Presence of bicycle facilities at the intersection
 - High number of bicycle and pedestrian collisions
 - Geographic distribution across the County and the subregion
 - Connection to shared mobility hubs
 - High traffic volume
- Innovation and Technology-3: Examine the feasibility of implementing a pilot automated driving system or other modal technologies (such as an autonomous shuttle) somewhere in the West County area.
- Innovation and Technology-4: Work with local transit agencies, regional policymakers, and private entities to promote pooled regional ridesharing services.
- Innovation and Technology-5: Implement micromobility recommendations from the Countywide Bicycle and Pedestrian Plan, including those related to ordinances and RFPs, and work with operators to deploy micromobility systems built with industry best management practices.
- Innovation and Technology-6: Work with CCTA to determine a method for tracking the availability of EV charging stations.
- Innovation and Technology-7: Work with CCTA to mediate adoption and implementation of emerging technologies to ensure that they are feasible and do not cause adverse effects on the transportation system.
- Innovation and Technology-8: Work with BART to expand the on-demand bicycle parking program for e-bikes and scooters at BART stations throughout Contra Costa County.

Smart Signals Frequently Asked Questions

1. What are the specific goals of the Smart Signal program?

The program will upgrade traffic signal systems, interconnect signal systems throughout the county, and share real-time information with agencies and the public. A unified system will enable the region to prepare for emerging transportation technologies and future Smart Cities initiatives. The project includes cloud-based transit signal priority technologies to reduce delay and travel times for transit vehicles and promote transit usage. It also includes video analytics that can identify "near miss" situations and a proactive approach to prevent future occurrences.

2. What specific features of the hardware and software system will be installed under the Smart Signal program? Upgrade traffic signal controllers and signal system software, including peripheral equipment; install closed circuit television cameras; install vehicle and bicycle detection software to provide signal control and prioritization capabilities such as transit signal priority and/or emergency vehicle preemption; and upgrade communication between signals controllers from existing twisted copper pair or signal interconnect cabling through installation of fiber optics or enabling wireless cellular applications.

3. How do this program's features compare to and improve on interconnected signals that are already installed in jurisdictions in both Contra Costa and Alameda Counties?

Currently, certain signals are connected with adjacent signals or a series of signals along a corridor, either by twisted copper pair or fiber. This project will interconnect signals on major arterials identified as routes of regional significance across all 19 cities, towns, and the unincorporated county. The project will update or install communication with the ultimate goal of installing fiber optics. The project will coordinate with Alameda County as necessary to ensure continuity and compatibility along corridors that cross both counties.

4. Could existing interconnected signals be connected to the Smart Signal signals and realize at least some of the benefits of the program?

Yes, existing interconnected signals will be utilized in the interim until fiber optics are installed.

5. What are the cost of these signals?

The cost per signal or per intersection will vary depending on the equipment upgrades needed and can cost between \$70,000 to \$100,000.

6. Will the Smart Signals meet the needs for Connected Autonomous Vehicles (CAV) to communicate at intersections?

One of the project's purposes is to establish the infrastructure needed for future implementation and deployment of CAVs.

7. What signals in Contra Costa County could become Smart Signals?

The following criteria can be used to determine if a signal can become a Smart Signal.

- On Routes of Regional Significance
- In Priority Development Area (PDA) or access to PDA Downtown and Commercial Districts
- Presence of transit routes and connection to BART
- *Presence of bicycle lanes*
- High number of bicycle and pedestrian collisions
- **Equity** component (spreading intersections throughout the county)
- Connection to Shared Mobility Hubs
- High traffic volumes
- Innovate 680 (Non-Caltrans intersections)

West County Action Plan

Chapter 12: Financial Outlook



The Measure J ballot measure requires that local jurisdictions develop a program of regional traffic mitigation fees, assessments, or other mitigations, as appropriate, to fund regional and subregional transportation projects. In developing these fee programs, local jurisdictions are required to consider such issues as jobs/housing balance, carpool and vanpool programs, and proximity to transit service in the establishment of the regional traffic mitigation program.

This Action Plan is not financially constrained; it includes both funded and unfunded projects and programs. The identified projects qualify for inclusion in the Authority's Comprehensive Transportation Project List, which will be revised in the 2023 CTP Update.

Subregional Transportation Mitigation Program

WCCTAC makes ongoing efforts to identify its major capital investment priorities for inclusion in local, regional, state, and federal funding plans. WCCTAC provides input to the Authority on the development of financial strategies that, if successful, result in the allocation of funds to projects in West County. West County traffic is heavily impacted by through-traffic from other regions in Contra Costa and other counties. The West County Subregional Transportation Mitigation Program (STMP) was developed with

the participation and concurrence of local jurisdictions in determining the most feasible methods of mitigating regional traffic impacts.

WCCTAC's member cities (El Cerrito, Hercules, Pinole, Richmond, and San Pablo) and the County of Contra Costa have each adopted an ordinance implementing the STMP. These jurisdictions share a desire to ensure that new development in West County pays its fair share for regional circulation and transit improvements, proportional to the traffic impact the new development will generate. The local fees collected in West County provide congestion relief to mitigate traffic on Routes of Regional Significance and through improved transit service.

Participating jurisdictions are responsible for collecting the STMP fee and forwarding it to WCCTAC. The STMP fee amounts are to be listed on each individual jurisdiction's published fee schedule. Staff from participating jurisdictions calculate the fee due based on the type and scale of the proposed project.

Local jurisdictions are required to submit a quarterly reporting form showing STMP payments whether or not STMP fees were collected during a given reporting period. The forms are due to WCCTAC no later than 30 days after the end of a quarter.

WCCTAC is empowered by its joint powers authority and master cooperative agreement to coordinate and administer revenue for the regional transportation improvements funded with these fees. Measure J also requires that all Contra Costa County jurisdictions participate in the regional transportation mitigation program. If any jurisdiction fails to participate in these programs, it risks losing its annual Measure J local street maintenance and improvement funds.


Actions Related to Funding

- Financial-1: Seek new sources of funding to maintain roads, transit facilities, trails, and all associated transportation infrastructure.
- Financial-2: Continue to participate and periodically update the West County Subregional Transportation Mitigation Program to ensure it will produce sufficient funds in light of current and anticipated growth rates and construction costs.

Shared Facilities

Implementation of many of the transportation system improvements in this Action Plan will benefit multiple jurisdictions. Each of these improvements needs a negotiated agreement about cost sharing between jurisdictions. The cost-sharing approach could be based on which jurisdiction's traffic is expected to use the facility, on the boundaries within which the facility lies, or a combination. These agreements should be negotiated in advance so that when development takes place, the responsibility for improvements is clear.

Chapter 13: Procedures for Notification, Review, and Monitoring



Action Plans are required to include a set of procedures to share environmental documents, review general plan amendments, and monitor progress in attaining the traffic service objectives. The procedures for notification, monitoring, and review are described below.

Role of Regional Transportation Planning Committees

The RTPC for each subregion is made up of elected and appointed representatives from each jurisdiction within that subregion. Officials from transit agencies and planning commissions also serve on some of the RTPCs, either as voting or *ex officio* nonvoting members. The RTPCs are groups that engage in multi-jurisdictional and collaborative planning work to improve the transportation system in Contra Costa and build consensus for projects and programs over the whole subregion. Each RTPC oversees one Action Plan like this one, except for Southwest Area Transportation Committee, which oversees two.

In addition to their responsibilities for preparing and updating the Action Plans, the RTPCs are involved in various transportation planning efforts. Central Contra Costa Transportation Committee, also known as the Transportation Planning and Cooperation Advisory Committee (TRANSPAC), for example, is involved in the Innovate I-680 project and has completed improvements to the Iron Horse Trail, and WCCTAC started Richmond ferry service and completed over- and undercrossing projects. In East County, TRANSPLAN is continuing to plan for a link to Pittsburg/Antioch BART, and in the Southwest Area, work underway includes several bicycle and pedestrian overcrossings of major thoroughfares.

Circulation of Environmental Documents and Transportation Impact Studies

The Action Plan is required to have a set of procedures to share environmental documents and transportation impact studies. This notification is to occur through the CEQA analysis process (assuming it occurs for a project) at the following two junctures: first, upon issuance of a Notice of Preparation (NOP), and second, at the stage of Notice of Completion (NOC) of the draft EIR.

The Action Plan sets the threshold for circulating transportation impact studies and/or EIRs to neighboring jurisdictions. Any project that generates at least 100 net new peak hour vehicle trips triggers preparation of a transportation impact study and notification of neighboring jurisdictions. Examples of projects that could generate more than 100 net peak hour vehicle trips are:

- A single-family residential development of more than 100 units
- A condominium development of more than 180 units
- A retail center of at least 14,000 square feet
- A general office building of at least 44,000 square feet

The following procedures are to be followed by the jurisdictions of WCCTAC regarding circulation of environmental documentation:

- For any proposed project or general plan amendment that generates more than 100 net new vehicle trips during the peak hour and for which an environmental document is being prepared (Negative Declaration or Environmental Impact Report or Environmental Impact Statement), the lead agency shall issue a "notice of intent" to issue a negative declaration or NOP for an EIR to WCCTAC staff, all Regional Transportation Planning Committee chairs or designated staff persons, and to each member jurisdiction of WCCTAC.
- For any proposed project or general plan amendment that generates more than 100 net new vehicle trips during the peak hour and for which an environmental will not be prepared, the lead agency shall complete a transportation impact study and alert WCCTAC staff, all Regional Transportation Planning Committee chairs or designated staff persons, and each member jurisdiction of WCCTAC of the study's preparation.
- WCCTAC shall notify its member jurisdictions of receipt of such notices from jurisdictions in other subregions.

- When the environmental document and/or transportation impact study described under points #1 and #2 are completed, the lead agency shall notify WCCTAC staff, all Regional Transportation Planning Committee chairs or designated staff persons, and each member jurisdiction of WCCTAC.
- WCCTAC staff shall review development projects for compliance with the technical procedures regarding evaluation of new development proposals.

Note that these requirements apply to all projects generating 100 trips or more, regardless of whether a CEQA document is prepared. Further, the transportation impact study required under CCTA regulations is to cover congestion impacts and VMT, and hence will meet and exceed the requirements of CEQA, which no longer requires assessment of congestion impacts since the implementation of SB 743.

Review of General Plan Amendments

This Action Plan was developed using land use forecasts that generally reflect future land development allowed within the framework of the adopted general plans for jurisdictions in West County. General plan amendments enacted after adoption of the Action Plan could therefore adversely affect the ability to meet this Action Plan's goals, policies, and objectives.

The CCTA Implementation Guide requires that each Action Plan contain a process for notification and review of the impact of proposed general plan amendments that exceed a specified threshold size. Accordingly, the process outlined below has been adopted by WCCTAC.

In addition to the project review procedures described above, the following procedures are to be followed for general plan amendments that generate more than 100 net new peak hour vehicle trips:

- Through its participation in WCCTAC, the jurisdiction preparing the general plan amendment shall notify WCCTAC and its member jurisdictions of the proposed GPA in accordance with the above notification and circulation requirements for environmental documents and transportation impact studies.
- Upon request by WCCTAC, the jurisdiction considering the amendment shall confer with WCCTAC staff and/or attend a meeting of either the WCCTAC and/or the WCCTAC policy board, to discuss the impacts of the proposed GPA on the adopted Action Plan. During these discussions:
 - The lead agency proposing the GPA should demonstrate that the amendment will not adversely affect the WCCTAC jurisdictions' ability to implement this Action Plan, or should propose amendments to the GPA to allow this to be the case.
 - Alternatively, the lead agency proposing the GPA can propose modifications to this Action Plan for consideration by WCCTAC.

The lead agency and WCCTAC will participate in these discussions with the intent of arriving at a consensus for the proposed GPA that will not adversely affect the ability to implement this Action Plan (as it may be amended). If this does not occur, approval of the GPA by the lead jurisdiction may lead to compliance issues with the CCTA GMP.

Schedule for Action Plan Review

This Action Plan should be periodically reviewed for effectiveness and updated if there are significant changes in local or regional conditions. See the CCTA GMP Implementation Guide for guidance on the development and updates of Action Plans.

In general, the Action Plan review process involves:

- Regular monitoring of transportation conditions on Routes of Regional Significance and reporting to WCCTAC on RTO performance.
- If any of the RTOs are not being met, WCCTAC may consider preparing a focused revision to the Action Plan.
- A complete review of the Action Plan should be made on a four- to five-year cycle, coordinated with updates to the CTP.
- Individual corridors, RTOs, and other Action Plan components may be reviewed as deemed appropriate by WCCTAC.

Implications for Compliance with the Measure J Growth Management Program (GMP)

The CCTA Implementation Guide describes the conditions for GMP compliance that relate specifically to Action Plans. As per the Implementation Guide, each member jurisdiction must:

- Participate in the preparation and adoption of Action Plans.
- Implement actions to attain RTOs.
- Place conditions on project approvals consistent with the growth management strategy.
- Circulate environmental documents and transportation impact studies as specified in this Action Plan and consistent with CCTA policy.
- Participate in the GPA review procedure.


Process for Addressing RTO Exceedances

CCTA will monitor transportation conditions in West County and all of Contra Costa County to determine whether the RTOs in this and other Action Plans are being achieved. Under adopted CCTA policy, exceedance of an RTO does not constitute a compliance issue with the GMP.

If it is determined through CCTA's monitoring program that any RTOs are not being met, CCTA will convey this information to WCCTAC for consideration in its ongoing monitoring of the Action Plan. The Implementation Guide states that if satisfactory progress is observed, then implementation of the Action Plan will continue. If progress has not been satisfactory, a revision to the Action Plan may be necessary.

Given the level of expected growth in West County and elsewhere throughout Contra Costa and the constraints on adding new capacity to the system, it should not be surprising if some RTOs are not attained, either today or in the future. If nonattainment occurs, the only required action required is for WCCTAC to document the condition and continue to monitor and address the RTOs in future updates to the Action Plan every four to five years, as established in this chapter.

In the case where a proposed development project or GPA causes an exceedance or exacerbates a situation where an already exceeded RTO is worsened, then the procedures in this chapter regarding development application review and GPAs shall apply.



Appendix A: Topics Considered but not Recommended for RTOs

Throughout the Action Plan update, several topics for evaluation were mentioned and pursued, but ultimately CCTA recommended not to include them in the Action Plan. These topics mainly regard potential metrics and RTOs, like those in Chapters 5 through 11, that CCTA and its consultants determined were not feasible to track in the Action Plan but could potentially be tracked in the future.

- Wait time for paratransit. CCTA and the RTPC transportation advisory committees (TAC) were interested in tracking wait time for paratransit to expand from the work in CCTA's Accessible Transportation Strategic Plan. The topic was not recommended for this Action Plan because paratransit scheduling and function are not conducive to such a metric. This Action Plan uses a different paratransit metric in Chapter 5, Transit, and includes actions that support implementation of the strategic plan.
- **Bicycle ownership.** The intent of a bike or e-bike ownership RTO would be to understand the proportion of a subregion's population that owns devices and therefore understands the availability of active transportation such as biking. However, there are no data sources that track the number of existing bikes or e-bikes or their ownership status, and there is no mechanism in place to track this moving forward.
- Number of shared scooters, shared bicycles, and public autonomous vehicles that are deployed. As of publication of this Action Plan, there is only one subarea in all of Contra Costa County with an active micromobility program and only one other subarea currently pursuing deployment of its own. CCTA and its consultants agreed that the most efficient way to incorporate shared mobility is to first support CCTA in a regional leadership role, similar to what the Transportation Authority of Marin and the Sonoma County Transportation Authority have done. This role could include working with operators and jurisdictions to create a draft ordinance and/or Request for Proposals or a set of model standards for the local jurisdictions to adopt locally.
- Pavement condition on the countywide Low Stress Bike Network. No programs currently track pavement condition on the entire countywide LSBN. Pavement condition is currently tracked in a few areas of the county, but such tracking is for roadway segments used for vehicles only and does not include the portions of roadways used for walking or biking. Further, data on pavement condition, such as tracked by East Bay Regional Parks, do not reflect true pavement conditions because they do not account for conditions resulting from tree uprooting, settling, or damage.
- Use of shared (pooled) Transportation Network Companies. Data assembled before the pandemic showed that Transportation Network Companies (TNC), such as Lyft and Uber, led to increases in VMT and congestion. However, shared TNC rides (or "pooled rides"), in which several unrelated riders share a vehicle for a trip, could reduce VMT and congestion. For this reason, shared TNC rides were as a metric in the Action Plan. However, the pandemic led to the cancellation of shared services by both Lyft and Uber in the greater Bay Area, so it is impossible to track such rides today. Moreover, data from Lyft and Uber are difficult to obtain.

- Plan team was interested to know if there is a correlation between the time that commuters spend traveling to and from work and their income. Specifically, RTPC TAC members were curious to know if low-income commuters spend a disproportionately longer time traveling to work than higher-income commuters. Based on American Community Survey data, the project team found that the correlation value between income and commute time was 0.3 in 2019, indicating a weak correlation.
- Miles of Routes of Regional Significance estimated to be vulnerable to sea-level rise. The Action Plan team identified all key facilities subject to inundation through sea-level rise, which were limited to bay shore areas in West, Central, and East County. Through this exercise, the project team determined that the majority of Routes of Regional Significance or other infrastructure are in areas where private property owners and entities, such as Union Pacific Railroad, will likely work with local agencies to protect their infrastructure, thereby reducing the need for local intervention. In cases where local intervention or action would need to occur, sea-level rise adaptation planning will occur incrementally over time and is likely already being considered, such as through the current update to the Contra Costa County General Plan and Climate Action Plan and regional work through agencies such as the Association of Bay Area Governments and State working groups. Furthermore, it is difficult to know the true extent of infrastructure impacted by sea-level rise due to elevation of existing roadways (which may not be at sea level, such as the Carquinez Bridge) and unknowns related to vital infrastructure along these routes that may not be identified, such as bus storage lots or utility boxes.
- Percentage of vulnerable RRSs for which remediation plans or a mitigation approach have been created. Since the project team does not propose moving forward with the previous RTO, we recommend not moving forward with this RTO.
- Speed reduction. CCTA's Vision Zero effort includes speed reduction as a defined goal. The CCTA Vision Zero Implementation Guide for Local Jurisdictions points to encouraging safe speeds as a key priority. Mobile device data can be used to measure existing prevailing speeds on specific roadways; however, this mobile device data can be difficult to gather, especially in a large geographic area.

Appendix B: Summary of Actions

Actions are contained in chapters 5 through 11 of this Action Plan. This appendix repeats all actions from those chapters for ease of reference on a single list of actions.

CHAPTER 5, TRANSIT

- Transit-1: Work with local transit providers and regional funding agencies to identify funding for improvements for mobility (e.g., via bus) service in West County, including operations and maintenance and supporting infrastructure, such as bus yards.
- **Transit-2:** Pursue plans, programs, and projects that implement transit-oriented development with pedestrian and bicycling access to existing and new development areas.
- **Transit-3:** Work with CCTA to develop new or expanded mobility hubs along major activity centers and along freeways and other important corridors and work with partners to address issues related to ownership, acquisition, and oversight of operations and maintenance.
- Transit-4: Work with the Water Emergency Transportation Authority (WETA), CCTA, and other partners to support Richmond Ferry Service to and from Richmond.
- Transit-5: Work with passenger rail operators in countywide and regional efforts to implement passenger rail improvements in West County, such as providing higher frequency of service on the Capitol Corridor and San Joaquin Altamount Corridor Express (ACE) Corridor, and planning for the Link 21 program.
- **Transit-6:** Pursue projects and programs that improve the passenger experience, upgrade systems, modernize stations, and expand the passenger capacity of BART stations in West County.
- **Transit-7:** Improve the reliability, efficiency, frequency, and travel time of transit (e.g., bus) service along San Pablo Avenue.
- **Transit-8:** Continue to work with CCTA and local jurisdictions to improve circulation and multimodal access near the El Cerrito del Norte BART station.
- Transit-9: Implement the recommendations of the Contra Costa Accessible Transportation Strategic Plan, including the establishment of a new coordinating entity and a new, ongoing, and dedicated funding source.
- **Transit-10:** Implement plans and support ongoing plans that promote regional express buses and enhance bus rapid transit along transit corridors and RRS.
- Transit-11: Implement the recommendations of the West County High-Capacity Transit Study.
- **Transit-12:** Plan and implement enhanced railroad crossings to improve the safety of pedestrian and bicycle access and to reduce noise and quality-of-life impacts throughout West County; enhancements may involve implementing quiet zones, grade separations, train-traffic signal preemption systems, or other measures.

- **Transit-13:** Work with the City of Hercules and their project stakeholders to support completion of the Regional Intermodal Transportation Center.
- **Transit-14:** Work with local jurisdictions to study and fund options for improving curb management and commercial and public bus, truck, and van passenger loading on key public streets.
- **Transit-15:** Participate in current and future studies regarding rail options for the West County area and continue exploring development of new rail stations.
- Transit-16: Work with CCTA, local jurisdictions, and local public transit operators to:
 - Link transit service within the West County subregion, more directly to communities outside the West County subregion, between BART stations, and between adjacent counties.
 - Leverage MTC's effort to standardize operations, regional mapping, and wayfinding.
 - Implement traffic signal management and bus prioritization technology on transit RRS routes to improve bus speed and reliability.
 - Implement the recommendations identified in the Integrated Transit Study.
- Transit-17: Evaluate systemwide bus stop improvements; make it safer and easier for people to access transit stations; and ensure that transit, and its related pedestrian access and connectivity, is safe and attractive.
- **Transit-18:** Provide educational awareness of public transportation options through outreach, education, incentive and support programs, and advertising, particularly in local schools.
- Transit-19: Work with CCTA and local transit operators to explore financial incentives and reduced fares for public transportation, including a feasibility study to explore a subregional or countywide Universal Basic Mobility program.
- Transit-20: Work with CCTA and MTC to promote Safe Routes to Transit projects and programs, and submit applications for funding for construction of local Safe Routes to Transit projects and programs.
- **Transit-21:** Work with local jurisdictions and transit service providers to reinstate halted neighborhood bus lines.
- **Transit-22:** Adopt local policies that prioritize safety for the most vulnerable users at all stages of project planning and delivery.
- **Transit-23:** Work with CCTA and local transit providers to ensure real-time online transit information for all routes.
- **Transit-24:** Explore designating transit as the primary mode on San Pablo Avenue.
- Transit-25: Assist local jurisdictions in the development of design guidelines and objective design standards to support transit-oriented development in downtowns, priority development areas (PDAs), transit priority areas, and other areas well-served by transit.
- Transit-26: Work with CCTA and public transit agencies to identify and prioritize a network of transit corridors for transit signal priority, part-time transit lanes, transit-only lanes, and other transitfocused improvements.

CHAPTER 6, ACTIVE TRANSPORTATION

- Active Transportation-1: Work with local jurisdictions to adopting and update their bicycle and pedestrian plans to expand and/or improve their facilities to ensure a seamless active transportation network that provides a positive user experience.
- Active Transportation-2: Require new development projects to provide bike racks, lockers, and other secure bike parking options at appropriate locations, and seek funding to provide bike parking at key activity centers throughout West County.
- Active Transportation-3: Improve pedestrian and bicycle access and safety through freeway interchange areas.
- Active Transportation-4: Conduct feasibility study along Richmond Parkway to decrease development impacts; balance truck traffic with automobiles; and overall, recommend bicycle and pedestrian route improvements to close gaps and improve safety and connectivity to the new Richmond San Rafael Bridge Bay Trail.
- Active Transportation-5: Complete gaps in the countywide low stress bike network to establish a safe, contiguous network.
- Active Transportation-6: Develop local bike route links to the Bay Trail and Richmond and Ohlone Greenways to facilitate longer-distance bicycle travel through West County and to neighboring regions.
- **Active Transportation-7:** Develop a program to provide funds for implementation of Complete Corridors (including Complete Streets) policies of the local jurisdictions.
- **Active Transportation-8:** Implement the recommendations of the Appian Way Alternatives Analysis and Complete Corridors (or Complete Streets) Study.
- Active Transportation-9: Implement the findings of the countywide Safe Routes to School needs assessment, and seek funding for bicycle and pedestrian improvements in West County school areas.
- Active Transportation-10: Work with CCTA, Contra Costa Health Services, and Street Smarts Diablo Region to facilitate a countywide coordinated approach to Safe Routes to Schools programs, and to identify continual funding streams to encourage students, employees, and residents at K-12 schools, technical schools, and college sites to use nonvehicle modes to get to school.
- **Active Transportation-11:** Work with local jurisdictions to promote 511 Contra Costa's active transportation programs and incentives that provide educational awareness of active transportation options and safety through outreach, education, and advertising.
- Active Transportation-12: Continue programs that reduce the cost of electric bicycles and pursue new programs to reduce the cost of conventional bicycles for Contra Costa residents.
- Active Transportation-13: Work with CCTA and other regional agencies to develop a method of tracking the Pavement Condition Index (PCI) of bicycle facilities on the low-stress bike network, and implement rehabilitation improvements where needed.
- Active Transportation-14: Complete bicycle and pedestrian crossing improvements at the following intersections:
 - Ohlone Greenway crossing at Manila Avenue

- Pinole Valley Creek facility crossing San Pablo Avenue
- Pinole Valley Creek facility crossing Henry Avenue
- Atlas Road and Giant Highway
- Richmond Greenway crossing at Harbor Way South
- Richmond Parkway and West Barret Avenue
- Richmond Parkway and West Macdonald Avenue
- Richmond Parkway and Goodrick Avenue
- Richmond Parkway at Parr Boulevard
- Ohlone Greenway at Moeser Lane
- Ohlone Greenway at Potrero Avenue
- Wildcat Creek Trail at Fred Jackson Way
- Richmond Parkway at San Pablo Avenue
- Richmond Parkway at Atlas Road
- Pinole Creek bike facility at Tennant Avenue
- Active Transportation-15: Work with CCTA to conduct and implement a countywide Pedestrian Needs Assessment.
- Active Transportation-16: Work with CCTA and local jurisdictions to explore installation of e-bike charging infrastructure in publicly accessible places.

CHAPTER 7, ROADWAYS

- **Roadways-1:** Complete necessary operational improvements (e.g., protected turn lanes, synchronized signal timing, auxiliary lanes) on freeways, at intersections and on roadway segments that are needed to maintain the RTOs in this Action Plan, while balancing these improvements against the objectives and actions regarding other modes and issues covered by this Action Plan.
- Roadways-2: Complete the reconstruction of the I-80/San Pablo Dam Road interchange.
- Roadways-3: Complete the improvements associated with the I-80/Central Avenue interchange.
- **Roadways-4:** Implement transit priority improvements in the West County service area, and continue to work with Caltrans on refinement and monitoring of the ICM program.
- Roadways-5: Reconstruct part or all of the SR-4 and I-80 interchange to improve transit access to the Hercules Transit Center, and work with local jurisdictions to identify any other ramp reconfiguring projects.
- Roadways-6: Implement the recommended actions in the I-80 Corridor System Management Plan.
- Roadways-7: Work with CCTA to complete a countywide goods movement plan that promotes greater use of technology for communications and scheduling, funding for equipment upgrades for air quality improvements with cleaner technology, and an advocacy platform for goods movement and guidance for local jurisdictions.

- Roadways-8: Improve the operational efficiency of freeways and arterial streets through effective corridor management strategies, such as ramp metering, traffic operations systems, Intelligent Transportation Systems improvements, HOV/HOT lane and bypass lanes, and others to support a cohesive transportation system for all modes.
- Roadways-9: Work with CCTA, Caltrans, California Highway Patrol, and local jurisdictions to continue studying the feasibility of pilot and long-term programs for bus on shoulder, which may include examining legislation that should change.
- **Roadways-10:** Work with CCTA, Caltrans, and California Highway Patrol to develop a program to track HOV/HOT and toll lane violators.
- Roadways-11: Work with CCTA and local jurisdictions to develop a program to discourage diversion from freeways and cut-through travel on surface roadways by developing traffic management programs, increasing trip capacity on freeways, completing freeway operational improvements, implementing traffic-calming measures on surface roadways, and exploring surface roadway redesign to support active and public transit modes.
- Roadways-12: Develop a program to establish, operate, and maintain existing and additional public or private park-and-ride facilities at appropriate locations, including shared-use agreements at activity centers with underutilized parking spaces.
- Roadways-13: Participate in evaluations of West County freeways that may involve proposed changes to managed lanes, such as HOV lane modifications, special-purposes lanes, or HOT/Express Lanes.
- **Roadways-14:** Maintain pavement management systems and schedules, and continue to seek additional funding for local roadway maintenance.
- Roadways-15: Conduct a study to consider modifications to 23rd Street to convert it to a balanced multimodal corridor that emphasizes transit and active transportation over vehicles, building on the concepts that are already in the City of San Pablo's 23rd Street Specific Plan and the Richmond Bay Specific Plan
- Roadways-16: Work with WCCTAC, local jurisdictions, and CCTA to seek funding to implement recommendations of the North Richmond Truck Route Study (or other mutually agreed-upon implementation measures) to improve connectivity to designated truck routes, discourage nonlocal heavy truck traffic on local streets, and improve public health and safety in West County communities.
- Roadways-17: Explore options to extend the truck-climbing lane on Cummings Skyway and to implement a Class II bike lane on Cummings Skyway between San Pablo Avenue and Franklin Canyon Road.
- Roadways-18: Participate in the San Pablo Avenue Multimodal Corridor Study with the goal of enhancing the street as a multimodal corridor, and implement the recommendations from the study once it is approved.
- Roadways-19: Develop one or more subregional corridor plans for key streets such as 23rd Street and Richmond Parkway to provide adequate roadway capacity for local and subregional travel while

also including both public transit and active transportation modes and nonmodal transportation issues such as equity, climate change, safety, and technology.

CHAPTER 8, SAFETY

- Safety-1: Work with regional and local agencies to increase the level of multimodal public awareness and empathy about bicycle and pedestrian safety and to reduce injuries due to vehicleinvolved collisions.
- **Safety-2:** Work with CCTA to develop a program to coordinate the collection and analysis of safety data, identify areas of concern, and propose safety-related improvements and user awareness to support countywide, state, and federal safety programs and performance measures.
- **Safety-3:** Work with CCTA, California Highway Patrol (CHP), and Caltrans to prepare an incident management plan for West County freeways.
- **Safety-4:** Work with CCTA to implement the Safe System Approach and Countywide Vision Zero to reduce and eliminate fatalities and severe injuries.
- **Safety-5:** Conduct a study, led by WCCTAC, to identify all safety-related transportation improvements needed within 500 feet of schools.
- Safety-6: Work with CCTA, MTC, and East Bay Regional Parks to study and mitigate the safety impacts of electric bicycles and other micromobility devices on local trails and streets, with the aim of eventually allowing electric bicycles, e-scooters, and other micromobility devices on all of these facilities.
- **Safety-7:** Improve the safety of high-incident local roadways through physical changes, signage, technology, education, enforcement, or other tools.

CHAPTER 9, EQUITY

- **Equity-1:** Conduct a study to identify strategies to increase low-income residents' access to transit hubs, jobs, and areas with goods and services (for example, in West County, the study could explore enhancing existing transit hubs, constructing new transit hubs, and first/last mile solutions).
- **Equity-2:** Increase express bus service to regional job centers, particularly those with low-income workers, inside and outside of the subregion.
- **Equity-3:** Increase access to car sharing services for low-income residents and support financial incentives for using them.
- **Equity-4:** Increase high frequency transit lines and stops in EPC areas.
- **Equity-5:** Conduct a study of KSI hotspots in low-income areas to identify needed safety improvements, then implement the identified improvements.

CHAPTER 10, CLIMATE RESILIENCE

Climate Resilience-1: Work with 511 Contra Costa to expand Transportation Demand Management (TDM) programs, adopt local TDM plans, and conduct regular monitoring and reporting for program effectiveness.

- Climate Change-2: Continue to implement a program to support deployment of high-quality, fast, and diverse electrical vehicle and bus chargers in the subregion.
- **Climate Change-3:** Continue to promote electric vehicle ownership by offering financial incentives and providing educational programs and demonstrations.
- Climate Change-4: Work with regional agencies, local employers, and schools to increase telework, compressed work weeks, alternative work locations, and flex schedules, and provide pretax employer transportation benefit programs.
- Climate Change-5: Work with local transit agencies, regional policymakers, and private entities to promote pooled regional ridesharing services.
- Climate Change-6: Coordinate with impacted jurisdictions, property owners, and other applicable agencies that own or maintain Routes of Regional Significance that would be impacted by sea level rise, to coordinate and plan for inundation mitigation.
- **Climate Change-7:** Enable regional agencies and local jurisdictions to refer to the Adapting to Rising Tides Adaptation Roadmap when planning for sea level rise.
- Climate Change-8: Study and explore parking management and curb and policy options that would address parking minimums and maximums curbside usage.
- **Climate Change-9:** Adopt local policies that prioritize mobility for GHG-reducing modes of transportation.

CHAPTER 11, INNOVATION AND TECHNOLOGY

- **Innovation and Technology-1:** Promote the investigation and development of transportation-related innovations that reduce emissions and improve air quality and public health.
- Innovation and Technology-2: Upgrade the signal system along certain Routes of Regional Significance, including the signals CCTA identified for interconnection. These signals are yet to be definitively identified, but will meet some/all of the following criteria:
 - On Routes of Regional Significance
 - In PDA or access to PDA + downtown and commercial districts
 - Presence of transit routes and connection to BART
 - Presence of bicycle lanes
 - High number of bicycle and pedestrian collisions
 - Equity component (spreading intersections throughout the county)
 - Connection to shared mobility hubs
 - High traffic volume
 - Innovate 680 (non-Caltrans intersections)
- Innovation and Technology-3: Examine the feasibility of implementing a pilot automated driving system or other modal technologies (such as an autonomous shuttle) somewhere in the West County area.
- Innovation and Technology-4: Work with local transit agencies, regional policymakers, and private entities to promote pooled regional ridesharing services.

- Innovation and Technology-5: Implement micromobility recommendations from the Countywide Bicycle and Pedestrian Plan, including those related to ordinances and RFPs, and work with operators to deploy micromobility systems built with industry best management practices.
- Innovation and Technology-6: Work with CCTA to determine a method for tracking the availability of EV charging stations.
- Innovation and Technology-7: Work with CCTA to mediate adoption and implementation of emerging technologies to ensure that they are feasible and do not cause adverse effects on the transportation system.
- Innovation and Technology-8: Work with BART to expand the on-demand bicycle parking program for e-bikes and scooters at BART stations throughout Contra Costa County.

CHAPTER 12, FINANCIAL OUTLOOK

- **Financial-1:** Seek new sources of funding to maintain roads, transit facilities, trails, and all associated transportation infrastructure.
- **Financial-2:** Continue to participate and periodically update the West County Subregional Transportation Mitigation Program to ensure that it will produce sufficient funds to support current and anticipated growth rates and construction costs.

Appendix C: Transportation Modeling Results

Table C-1: Signalized Intersection Peak-Hour LOS

Intersection	2019 A.M.		2019 P.M.		2050 A.M.		2050 P.M.	
	LOS	Delay	LOS	Delay	LOS	Delay	LOS	Delay
23rd St & Barrett Ave	В	<u>17</u>	<u>B</u>	<u>10</u>	<u>B</u>	<u>16</u>	<u>B</u>	<u>13</u>
23rd St & Garvin Ave	<u>C</u>	<u>22</u>	<u>B</u>	<u>10</u>	<u>B</u>	<u>20</u>	<u>C</u>	<u>34</u>
23rd St & Macdonald Ave	<u>A</u>	<u>10</u>	<u>B</u>	<u>17</u>	<u>A</u>	<u>10</u>	<u>B</u>	<u>17</u>
23rd St & Ohio Ave	<u>B</u>	<u>13</u>	<u>B</u>	<u>11</u>	<u>B</u>	<u>12</u>	<u>B</u>	<u>11</u>
23rd St & Rheem Ave	<u>B</u>	<u>11</u>	<u>A</u>	<u>10</u>	<u>A</u>	<u>9</u>	<u>C</u>	<u>25</u>
Appian Way & I-80 EB ramps	<u>B</u>	<u>19</u>	<u>A</u>	9	<u>B</u>	<u>17</u>	<u>A</u>	<u>8</u>
Appian Way & I-80 WB ramps	<u>C</u>	<u>22</u>	<u>C</u>	<u>22</u>	<u>C</u>	<u>23</u>	<u>C</u>	<u>25</u>
Appian Way & La Paloma Rd	<u>B</u>	<u>14</u>	<u>A</u>	<u>10</u>	<u>B</u>	<u>15</u>	<u>B</u>	<u>11</u>
Appian Way & Manor Rd	<u>C</u>	<u>24</u>	<u>B</u>	<u>14</u>	<u>B</u>	<u>17</u>	<u>B</u>	<u>14</u>
Appian Way & San Pablo Ave	<u>D</u>	<u>44</u>	<u>B</u>	<u>20</u>	<u>D</u>	<u>41</u>	<u>E</u>	<u>58</u>
Appian Way & San Pablo Dam Rd	<u>F</u>	<u>90</u>	<u>C</u>	<u>25</u>	<u>F</u>	<u>85</u>	<u>D</u>	<u>52</u>
Appian Way & Sobrante Ave	<u>C</u>	<u>24</u>	<u>B</u>	<u>15</u>	<u>C</u>	<u>22</u>	<u>B</u>	<u>15</u>
Appian Way & Tara Hills Dr/Canyon Dr	<u>E</u>	<u>56</u>	<u>D</u>	<u>40</u>	<u>D</u>	<u>53</u>	<u>D</u>	<u>49</u>
Appian Way & Valley View Rd	<u>A</u>	<u>8</u>	<u>A</u>	<u>9</u>	<u>A</u>	<u>8</u>	<u>A</u>	<u>9</u>
Bayview Ave & Carlson Blvd	<u>F</u>	<u>83</u>	<u>C</u>	<u>34</u>	<u>E</u>	<u>77</u>	<u>D</u>	<u>36</u>
Carlson Blvd & Broadway	<u>A</u>	<u>6</u>	<u>A</u>	<u>5</u>	<u>A</u>	<u>5</u>	<u>A</u>	<u>4</u>
Carlson Blvd & Central Ave	<u>B</u>	<u>12</u>	<u>C</u>	<u>26</u>	<u>B</u>	<u>12</u>	<u>C</u>	<u>30</u>
Carlson Blvd & Cutting Blvd	<u>C</u>	<u>24</u>	<u>C</u>	<u>20</u>	<u>C</u>	<u>23</u>	<u>C</u>	<u>26</u>
Carlson Blvd & I-80 EB Ramps	<u>B</u>	<u>12</u>	<u>B</u>	<u>11</u>	<u>B</u>	<u>12</u>	<u>B</u>	<u>19</u>
Carlson Blvd & I-80 WB Ramps	<u>C</u>	<u>25</u>	<u>B</u>	<u>11</u>	<u>C</u>	<u>23</u>	<u>B</u>	<u>11</u>
Central Ave & I-80 EB Ramps	<u>B</u>	<u>14</u>	<u>B</u>	<u>12</u>	<u>B</u>	<u>17</u>	<u>B</u>	<u>15</u>
Central Ave & I-80 WB Ramps	<u>C</u>	<u>32</u>	<u>A</u>	<u>9</u>	<u>C</u>	<u>35</u>	<u>A</u>	<u>7</u>
Cummings Skyway & Crockett Blvd	<u>A</u>	<u>6</u>	<u>A</u>	<u>6</u>	<u>A</u>	<u>3</u>	<u>A</u>	<u>6</u>
Cutting Blvd & 23rd St-Marina Bay Pkwy	<u>D</u>	<u>42</u>	<u>D</u>	<u>43</u>	<u>D</u>	<u>42</u>	<u>E</u>	<u>73</u>
I-580 EB Off Ramp & Cutting Blvd- Hoffman Blvd	<u>B</u>	<u>15</u>	<u>B</u>	<u>15</u>	<u>B</u>	<u>16</u>	<u>B</u>	<u>15</u>

Internation		2019 A.M.		2019 P.M.		2050 A.M.		2050 P.M.	
Intersection	LOS	Delay	LOS	Delay	LOS	Delay	LOS	Delay	
I-580 EB On Ramp & Harbour Way	<u>B</u>	<u>14</u>	<u>A</u>	<u>9</u>	<u>B</u>	<u>14</u>	<u>B</u>	<u>10</u>	
I-580 EB Ramps & Canal Blvd	<u>C</u>	<u>26</u>	<u>D</u>	<u>37</u>	<u>C</u>	<u>27</u>	<u>D</u>	<u>44</u>	
I-580 EB Ramps & Castro St	<u>C</u>	<u>20</u>	<u>B</u>	<u>13</u>	<u>C</u>	<u>20</u>	<u>B</u>	<u>11</u>	
I-580 EB Ramps & Marina Pkwy	<u>A</u>	<u>6</u>	<u>A</u>	<u>7</u>	<u>A</u>	<u>7</u>	<u>A</u>	<u>8</u>	
I-580 EB Ramps & Marine St	<u>A</u>	<u>1</u>	<u>A</u>	<u>1</u>	<u>A</u>	<u>1</u>	<u>A</u>	<u>1</u>	
I-580 EB Ramps & Regatta Blvd	<u>A</u>	<u>9</u>	<u>B</u>	<u>11</u>	<u>A</u>	<u>9</u>	<u>B</u>	<u>15</u>	
I-580 WB Ramps & Canal Blvd	<u>C</u>	<u>27</u>	<u>C</u>	<u>29</u>	<u>C</u>	<u>28</u>	<u>C</u>	<u>34</u>	
I-580 WB Ramps & Castro St	<u>B</u>	<u>17</u>	<u>D</u>	<u>36</u>	<u>B</u>	<u>17</u>	<u>D</u>	<u>36</u>	
I-580 WB Ramps & Central Ave	<u>B</u>	<u>12</u>	<u>B</u>	<u>15</u>	<u>B</u>	<u>12</u>	<u>B</u>	<u>12</u>	
I-580 WB Ramps & Marina Pkwy	<u>A</u>	<u>9</u>	<u>A</u>	<u>8</u>	<u>A</u>	<u>9</u>	<u>A</u>	<u>8</u>	
I-80 EB Ramps & El Portal Dr	<u>B</u>	<u>19</u>	<u>A</u>	<u>9</u>	<u>B</u>	<u>14</u>	<u>A</u>	<u>9</u>	
I-80 EB Ramps & Fitzgerald Dr	<u>A</u>	<u>8</u>	<u>B</u>	<u>11</u>	<u>A</u>	<u>8</u>	<u>A</u>	<u>3</u>	
I-80 EB Ramps & Hilltop Dr	<u>C</u>	<u>21</u>	<u>C</u>	<u>26</u>	<u>B</u>	<u>17</u>	<u>B</u>	<u>17</u>	
I-80 EB Ramps & Pinole Valley Rd	<u>C</u>	<u>21</u>	<u>D</u>	<u>38</u>	<u>C</u>	<u>20</u>	<u>E</u>	<u>73</u>	
I-80 EB Ramps & Willow Ave	<u>B</u>	<u>17</u>	<u>C</u>	<u>23</u>	<u>C</u>	<u>22</u>	<u>E</u>	<u>56</u>	
I-80 HOV Ramps & Cutting Blvd	<u>C</u>	<u>22</u>	<u>A</u>	<u>6</u>	<u>D</u>	<u>40</u>	<u>A</u>	<u>1</u>	
I-80 On/Off Ramps & Potrero Ave	<u>B</u>	<u>20</u>	<u>F</u>	<u>363</u>	<u>B</u>	<u>18</u>	<u>F</u>	<u>243</u>	
I-80 WB off ramp & Cutting Blvd	<u>C</u>	<u>21</u>	<u>B</u>	<u>11</u>	<u>C</u>	<u>21</u>	<u>B</u>	<u>11</u>	
I-80 WB off ramp & El Portal Dr	<u>C</u>	<u>33</u>	<u>C</u>	<u>23</u>	<u>C</u>	<u>28</u>	<u>B</u>	<u>19</u>	
I-80 WB Off Ramp & Willow Ave	<u>B</u>	<u>16</u>	<u>B</u>	<u>13</u>	<u>B</u>	<u>20</u>	<u>B</u>	<u>14</u>	
I-80 WB Ramps & Barrett Ave	<u>F</u>	<u>87</u>	<u>F</u>	<u>85</u>	<u>E</u>	<u>70</u>	<u>E</u>	<u>74</u>	
I-80 WB Ramps & Hilltop Dr	<u>0</u>	<u>0</u>	<u>B</u>	<u>11</u>	<u>0</u>	<u>0</u>	<u>A</u>	<u>7</u>	
I-80 WB Ramps & Pinole Valley Rd	<u>E</u>	<u>62</u>	<u>C</u>	<u>29</u>	<u>D</u>	<u>47</u>	<u>C</u>	<u>23</u>	
Richmond Pkwy & Barrett Ave	<u>A</u>	<u>9</u>	<u>A</u>	<u>9</u>	<u>A</u>	<u>9</u>	<u>A</u>	<u>10</u>	
Richmond Pkwy & Blume Dr/Ramps	D	<u>46</u>	<u>D</u>	<u>38</u>	<u>D</u>	<u>46</u>	D	<u>49</u>	
Richmond Pkwy & Gertrude Ave	D	<u>51</u>	<u>C</u>	<u>32</u>	<u>D</u>	<u>40</u>	<u>B</u>	<u>11</u>	
Richmond Pkwy & Hilltop Dr	<u>C</u>	<u>21</u>	<u>C</u>	<u>26</u>	<u>C</u>	<u>21</u>	<u>C</u>	<u>20</u>	
Richmond Pkwy & Ohio Ave	<u>B</u>	<u>11</u>	<u>A</u>	<u>10</u>	<u>B</u>	<u>10</u>	<u>A</u>	9	
Richmond Pkwy & Parr Blvd	<u>E</u>	<u>75</u>	<u>B</u>	<u>12</u>	<u>E</u>	<u>63</u>	<u>B</u>	<u>16</u>	
Richmond Pkwy/Fitzgerald Dr & I-80 Ramps	<u>B</u>	<u>11</u>	<u>D</u>	<u>39</u>	<u>B</u>	<u>10</u>	<u>C</u>	<u>23</u>	
San Pablo Ave & Barrett Ave	С	<u>24</u>	<u>D</u>	<u>37</u>	<u>C</u>	<u>27</u>	<u>C</u>	<u>28</u>	

Intersection	2019 A.M.		2019 P.M.		2050 A.M.		2050 P.M.	
	LOS	Delay	LOS	Delay	LOS	Delay	LOS	Delay
San Pablo Ave & Broadway Ave/ El Portal Dr	<u>C</u>	<u>25</u>	<u>C</u>	<u>23</u>	<u>C</u>	<u>23</u>	<u>C</u>	<u>22</u>
San Pablo Ave & Carlson Blvd*	<u>F</u>	<u>89</u>	<u>D</u>	<u>47</u>	<u>F</u>	<u>92</u>	<u>F</u>	<u>96</u>
San Pablo Ave & Central Ave*	<u>E</u>	<u>65</u>	<u>D</u>	<u>43</u>	<u>E</u>	<u>62</u>	<u>D</u>	<u>47</u>
San Pablo Ave & College Ln	<u>C</u>	<u>31</u>	<u>C</u>	<u>34</u>	<u>C</u>	<u>27</u>	<u>F</u>	<u>99</u>
San Pablo Ave & Cummings Skyway	<u>A</u>	<u>8</u>	<u>A</u>	<u>7</u>	<u>A</u>	<u>7</u>	<u>A</u>	<u>6</u>
San Pablo Ave & Cutting Blvd	<u>C</u>	<u>26</u>	<u>C</u>	<u>34</u>	<u>C</u>	<u>26</u>	<u>C</u>	<u>22</u>
San Pablo Ave & Garvin Ave	<u>B</u>	<u>10</u>	<u>A</u>	<u>8</u>	<u>B</u>	<u>11</u>	<u>B</u>	<u>13</u>
San Pablo Ave & Hilltop Dr	<u>D</u>	<u>36</u>	<u>D</u>	<u>50</u>	<u>D</u>	<u>37</u>	<u>F</u>	<u>94</u>
San Pablo Ave & John Muir Pkwy	<u>F</u>	<u>92</u>	<u>E</u>	<u>73</u>	<u>F</u>	<u>109</u>	<u>F</u>	<u>83</u>
San Pablo Ave & Moeser Ln	<u>B</u>	<u>14</u>	<u>C</u>	<u>20</u>	<u>B</u>	<u>15</u>	<u>A</u>	9
San Pablo Ave & Portrero Ave	<u>C</u>	<u>25</u>	<u>C</u>	<u>32</u>	<u>C</u>	<u>25</u>	<u>E</u>	<u>63</u>
San Pablo Ave & Rd 20	<u>D</u>	<u>54</u>	<u>C</u>	<u>31</u>	<u>D</u>	<u>42</u>	<u>C</u>	<u>32</u>
San Pablo Ave & Rheem Ave	<u>D</u>	<u>47</u>	<u>B</u>	<u>11</u>	<u>C</u>	<u>33</u>	<u>C</u>	<u>22</u>
San Pablo Ave & Richmond Pkwy	<u>E</u>	<u>59</u>	<u>D</u>	<u>43</u>	<u>E</u>	<u>56</u>	<u>D</u>	<u>39</u>
San Pablo Ave & Robert H Miller Dr	<u>B</u>	<u>19</u>	<u>C</u>	<u>31</u>	<u>B</u>	<u>17</u>	<u>F</u>	<u>90</u>
San Pablo Ave & San Pablo Dam Rd	<u>E</u>	<u>56</u>	<u>D</u>	<u>38</u>	<u>D</u>	<u>46</u>	<u>D</u>	<u>44</u>
San Pablo Ave & Sycamore Ave	<u>C</u>	<u>32</u>	<u>C</u>	<u>27</u>	<u>C</u>	<u>30</u>	<u>C</u>	<u>23</u>
San Pablo Ave & Tara Hills	<u>B</u>	<u>12</u>	<u>B</u>	<u>19</u>	<u>B</u>	<u>12</u>	<u>F</u>	<u>84</u>
San Pablo Ave & Tennant Ave	<u>B</u>	<u>13</u>	<u>E</u>	<u>65</u>	<u>B</u>	<u>12</u>	<u>F</u>	<u>154</u>
San Pablo Ave-Parker Ave & Willow Ave	<u>B</u>	<u>19</u>	<u>A</u>	<u>9</u>	<u>B</u>	<u>18</u>	<u>A</u>	<u>10</u>
San Pablo Dam Rd & Castro Ranch Rd	<u>A</u>	<u>9</u>	<u>A</u>	<u>6</u>	<u>A</u>	<u>9</u>	<u>B</u>	<u>10</u>
San Pablo Dam Rd & I-80 EB Ramps	<u>D</u>	<u>44</u>	<u>D</u>	<u>40</u>	<u>D</u>	<u>46</u>	<u>C</u>	<u>30</u>
San Pablo Dam Rd & I-80 WB Ramps	<u>C</u>	<u>25</u>	<u>B</u>	<u>12</u>	<u>F</u>	<u>156</u>	<u>C</u>	<u>25</u>
San Pablo Dam Rd & May Rd	<u>B</u>	<u>11</u>	<u>A</u>	<u>7</u>	<u>A</u>	<u>10</u>	<u>A</u>	<u>8</u>
San Pablo Dam Rd & Valley View Rd	<u>C</u>	<u>21</u>	<u>A</u>	<u>9</u>	<u>C</u>	<u>21</u>	<u>A</u>	<u>8</u>

Notes: Delay is average control delay reported in seconds. Cells that are bolded indicate performance below target. Downtown areas, key schools, and TPAs indicated with asterisk.

Appendix D: RTO Measurement and Modeling Methodologies

[This section will include the RTO Methodology Memo presented to the WCCTAC TAC in Round 4 of the Action Plan meeting series. The Memo is currently being revised for tone and will be appended to this Action Plan prior to presentation to the WCCTAC Policy Board.]

This page intentionally left blank.









REQUEST FOR PROPOSALS FOR OUTREACH, PLANNING AND ENGINEERING SERVICES FOR THE

RICHMOND PARKWAY ENVIRONMENTAL JUSTICE AND REGIONAL MOBILITY PLAN WCCTAC RFP NO. R22-01

October 13, 2022

The West Contra Costa Transportation Advisory Committee (WCCTAC) invites you to submit a proposal to provide planning and engineering services for the West Contra Costa County Express Bus Implementation Plan. The performance period is for an initial period of 22 months from June 2018 through April 2020.

Responses should be submitted in accordance with the requirements and instructions set forth in the Request for Proposals (RFP). Proposals will be evaluated based on the criteria described in this RFP. Based on the initial scoring of the proposals, the Selection Review Panel will then select the top-ranked proposer or will invite short-listed proposers for an interview.

This contract will be funded with Caltrans' Sustainable Communities Grant funds and Measure J and/or other local funds.

The RFP documents have been posted online at http://www.wcctac.org/app_pages/view/72. To sign up for optional email notifications of important updates regarding this RFP only, please email LGREENBLAT@wcctac.org. visit

The Optional Pre-Proposal Meeting is scheduled for November 14, 2022 Pacific Time (PT); email <u>LGREENBLAT@wcctac.org</u> to register to attend.

Proposals are due on December 1, 2022, at Noon, PT.

John I lemeth

Should you have any questions, please email Leah Greenblat, the Sole Point of Contact for this RFP, at <u>LGREENBLAT@wcctac.org</u>. Thank you for your interest.

Sincerely,

John Nemeth

Executive Director

This Page Intentionally Left Blank



REQUEST FOR PROPOSALS

Issued by the

West Contra Costa Transportation Committee for

Outreach, Planning and Engineering Services for the

Richmond Parkway Environmental Justice and Regional Mobility Plan

WCCTAC RFP No. R22-01

Table of Contents

RODUCTION	5
ΓΙΟΝ Ι	7
GENERAL CONDITIONS	7
CONTRACT REQUIREMENTS	11
ΓΙΟΝ ΙΙ	13
RFP INFORMATION	13
PROPOSAL CONTENT AND FORMAT	19
PROPOSAL EVALUATION/CRITERIA	24
ENDICES	25
	ΓΙΟΝ I

INTRODUCTION

Agency Backgrounds

While WCCTAC will serve as the lead agency, it has partnered with the City of Richmond, Contra Costa County's Department of Conservation and Development and Richmond Community Housing Development Corporation to develop the Scope of Work. WCCTAC expects that our partners will be closely involved in the development of the Plan.

WCCTAC

WCCTAC is one of four regional transportation-planning committees in Contra Costa County. It has been in existence since 1988 and formally became a Joint Powers Agency in 1990. WCCTAC is governed by a Board of Directors. The Board is comprised of elected representatives from five-member cities (El Cerrito, Hercules, Pinole, Richmond, and San Pablo), Contra Costa County, as well as three transit agencies: BART, AC Transit, and WestCAT. WCCTAC is charged with assessing the transportation needs of the West Contra Costa region, coordinating the actions of its members, and making policy and funding decisions regarding transportation issues.

Public Agency Partners:

The City of Richmond is the largest city in western Contra Costa County. The Public Works Department in partnership with its diverse community, proudly supports and sustain the environment and infrastructure through responsiveness, innovation, and professionalism. Its mission is to provide quality public service with pride and dedication to ensure a higher quality of life for the City of Richmond and our residents. The City is lead by the Richmond City Council consists of six Councilmembers elected at large and a separately elected Mayor. The Council appoints a City Manager to be responsible for carrying out the policies of the City Council and to manage the City's departments and program activities. The Mayor of Richmond appoints three councilmembers to serve on the WCCTAC Board of Directors.

Contra Costa County is home to more than one million residents and was one of the original 27 counties established in California in 1850. Comprised of 19 cities and many established communities in the unincorporated area, it is the ninth most populous county in the state. Contra Costa is governed by a five-member Board of Supervisors elected to represent residents of the County. Portions of the study area are located within unincorporated Contra Costa County and are located within Supervisory District 1. The County's Transportation Planning Section staff will serve as the liaison between the planning activities and the other County departments. The Contra Costa Board of Supervisors appoints one of its members to serve on the WCCTAC Board of Directors.

Community-based Organization Partner

The Richmond Community Housing Development Corporation provides a broad range of affordable housing opportunities and services to enable low/moderate income residents to gain better housing and financial

stability. Their unique approach to community development engages residents at the grassroots level and ensures that the whole neighborhood benefits from the affordable housing and neighborhood services provided.

Plan Funders

Funding for the plan's development comes from Caltrans via its Sustainable Communities Grants program. Local matching funds are from Contra Costa County's Measure J's Transportation Sales Tax 28b fund and WCCTAC's in-kind contribution.



SECTION I

1. GENERAL CONDITIONS

A. Cooperation

After the contract award, the selected consultant shall carry out the instructions as received from WCCTAC and shall cooperate with WCCTAC staff and Commission members.

B. Examination of Proposal Documents

By submitting a proposal, the proposer represents that it has thoroughly examined and become familiar with the work required under this RFP, and that it is capable of performing the work identified in **Appendix A** (Required Scope of Work, Deliverables, and Staffing).

C. Governing Law

This RFP summarizes the applicable laws and governance; when in conflict, applicable State/Federal requirements shall apply. The contract and legal relations between the parties hereto shall be governed and construed in accordance with the laws of the State of California.

D. Levine Act – Government Code Section 84308

As part of the Fair Political Practices Act that applies to elected officials who serve on appointed bodies such as WCCTAC, the Levine Act prohibits any WCCTAC Directors or Alternates who have received more than \$250 within the previous twelve months from an applicant from participating in or influencing the decision on awarding a contract with the WCCTAC. The Levine Act also requires a Director or Alternate who has received such a contribution to disclose the contribution on the record of the proceeding. In addition, Directors are prohibited from soliciting or accepting a contribution from a party applying for a contract while the matter of awarding the contract is pending before the WCCTAC or for three months following the date of a final decision concerning the contract.

Applicants must disclose on the record any contribution of more than \$250 which they have made to any WCCTAC Director or Alternate within the twelve-month period preceding submission of their proposal. This duty applies to your company, any member of your team, any agents for you or other team members, and the major shareholders of any closed corporation, which are part of your team.

If you have made a contribution which needs to be disclosed, you must provide written notice of the date, amount and receipt of the contribution(s) to the WCCTAC's Executive Director. This information must be included in **Appendix E** (Levine Act Statement) in the submitted proposal.

E. Limitations

This RFP does not commit the WCCTAC to award a contract or to pay any costs incurred in the preparation of a proposal in response to this RFP, or to procure or contract for services. The WCCTAC reserves the right to award contracts to one or more proposers pursuant to this RFP. The WCCTAC also reserves the right to transfer certain services covered by this RFP in-house, to be performed by staff.

F. Public Records

The RFP and any material submitted by a proposer in response to this RFP are subject to public inspection under the California Public Records Act (Government Code 6250 et seq.) unless exempt by law. The proposal will remain confidential until the contract has been awarded. Each proposer should give specific attention to the identification of those portions of its proposal that it considers to be confidential, proprietary commercial information or trade secrets, and provide justification as to why such materials, upon request, should not be disclosed by the WCCTAC under the Act. Any language purporting to render the entire proposal or the cost proposal confidential or proprietary will be regarded as ineffective and will be deemed non-responsive.

G. Rights of WCCTAC

This RFP does not commit WCCTAC to enter into a contract, nor does it obligate WCCTAC to pay for any costs incurred in preparation and submission of the proposal or in anticipation of a contract.

The WCCTAC may investigate the qualifications of any proposer under consideration, require confirmation of information furnished by the proposer, and require additional evidence or qualifications to perform the work described in this RFP.

WCCTAC reserves the right to do each of the following, in any manner necessary to serve the best interests of WCCTAC and the citizens of West Contra Costa County:

- 1. Reject any or all proposal submittals
- 2. Issue one or more subsequent Requests for Qualifications and/or RFPs
- 3. Postpone opening for its own convenience
- 4. Remedy technical errors in the RFP process
- 5. Negotiate with any, all, or none of the proposers responding to this RFP
- 6. Waive informalities and irregularities in any proposal

H. Withdrawal of Proposal Submittal

A proposer may withdraw its proposal at any time before the expiration of the time for submission of proposal submittals as provided in this RFP by delivering to the Sole Point of Contact identified in **Section II.1.D** (Sole Point of Contact) a written request for withdrawal signed by, or on behalf of, the proposer's binding official as identified in the **Section II.2.B** (Letter of Transmittal) included within the proposal.

I. Work Scope Modifications

The WCCTAC reserves the right to request changes to the staffing and/or scope of work contained in any of the proposals and to enter negotiations with any of the proposers regarding their submittal.

J. Conflict of Interest

Proposer agrees that, for the term of this contract, no member, officer or employee of WCCTAC, or of a public body within West Contra Costa County or member or delegate to the Congress of

the United States, during his/her tenure or for one year thereafter, shall have any direct interest in the contracts or any direct or material benefit arising therefrom.

Proposers must provide a list of any potential conflicts of interest in working for the WCCTAC. This must include, but is not limited to, a list of your firm's clients who are cities in West Contra Costa County, the County of Contra Costa, and/or transit or transportation agencies that operate and/or have projects in West Contra Costa County, and a brief description of work for these clients. Identify any other clients that would pose a potential conflict of interest as well as a brief description of work you provide to these clients. This list must include all potential conflicts of interest within the year prior to the release of this RFP as well as current and future commitments to other projects.

Key team members may be required to submit a California Fair Political Practices Commission (FPPC) Form 700: Statement of Economic Interests documenting potential financial conflicts of interest. For additional information, proposers should refer to the FPPC website at www.fppc.ca.gov/Form700.html.

K. Proposal/Bid Protest Procedure

A proposer who submits, or who plans to submit, a proposal, may protest pursuant to the protest procedures applicable to this RFP as follows:

- 1. Protests based on the content of the RFP shall be filed with the WCCTAC within five (5) calendar days after the RFP is first formally advertised. The WCCTAC shall issue a written decision on the protest prior to opening the proposals.
- 2. Any proposer may protest the recommended award and/or contract award by filing a protest with the WCCTAC within (5) calendar days after the determination of the top-ranked firm and/or contract award has been made available to the proposers.
- 3. Any protest shall contain a full and complete written statement specifying in detail the grounds of the protest and the facts supporting the protest. Protesters shall have an opportunity to appear and be heard before the Board of the WCCTAC prior to the opening of proposals in the case of protests based on the content of the RFP, or after determination of the top-ranked firm has been made available to the proposers in the case of protests based on denial of due process or fundamental unfairness.
- 4. If a bid protest is properly filed, WCCTAC staff (potentially including consultants to WCCTAC) will promptly initiate an investigation of the grounds of the bid protest. All proposers shall cooperate with any inquiries from WCCTAC staff and consultants relating to the bid protest.
- 5. At the conclusion of its investigation, WCCTAC staff shall submit a report (the Staff Report), including a recommendation regarding the disposition of the bid protest, to the protestor and to the WCCTAC Board. The protestor shall be given the opportunity to make a presentation to the Board or Chair and/or Vice-Chair of the Board, as appropriate, and the Board or Chair and/or Vice-Chair of the Board shall take final action on the bid protest.

L. Pre-Award/Post-Award Audit

The WCCTAC reserves the right to perform pre-award and/or post-award audits.

The proposer shall be aware that if a pre-award audit is to be performed, full cooperation with the auditors is to be expected. The pre-award audit recommendations shall be incorporated in the contract.

If WCCTAC permits the contract to be awarded based on a post-award audit requirement, the proposer shall agree to the following contract language below:

CONSULTANT acknowledges that this AGREEMENT and the cost proposal are subject to a post award audit. Based on any post award audit recommendations, the cost proposal and/or the total compensation figure shall be adjusted to conform to the audit recommendations. Consultant acknowledges and agrees that individual cost items identified in the audit report may be incorporated into this AGREEMENT. Refusal by Consultant to incorporate interim audit or post award recommendations will be considered a breach of the AGREEMENT and cause for termination of the AGREEMENT.

M. Equal Employment Opportunity

Proposer shall not discriminate or permit discrimination against any employee or applicant for employment in any manner prohibited by Federal, State or local laws. In the event of proposer non-compliance, WCCTAC may cancel, terminate or suspend the contract in whole or in part. Proposer may also be declared ineligible for further contracts with WCCTAC.

Proposer and its subconsultants shall take affirmative action to ensure that applicants are employed, and that employees are treated during their employment, without regard to their race, religion, color, sex, age, national origin, or any other characteristic for which discrimination is prohibited by Federal, State or local laws. Such action shall include, but not be limited to the following: employment, upgrading, demotion or transfer; recruitment or recruitment advertising; layoff or termination; rates of pay or other forms of compensation; and selection for training, including apprenticeship. Proposer and its subconsultants shall post in conspicuous places, available to all employees and applicants for employment, a notice setting forth the following provisions [29 U.S.C. § 623, 42 U.S.C. § 2000, 42 U.S.C. § 6102, 42 U.S.C. § 12112, 42 U.S.C. § 12132, 49 U.S.C. § 5332, 29 CFR Part 1630, 41 CFR Parts 60 et seq.].

N. Subconsultants

- 1. Nothing contained in this RFP and the resulting contract or otherwise, shall create any contractual relation between the WCCTAC and any subconsultants, and no subcontract shall relieve the proposer of his/her responsibilities and obligations hereunder. The proposer agrees to be as fully responsible to the WCCTAC for the acts and omissions of its subconsultants and of persons either directly or indirectly employed by any of them as it is for the acts and omissions of persons directly employed by the proposer. The proposer's obligation to pay its subconsultants is an independent obligation from the WCCTAC's obligation to make payments to the proposer.
- 2. Any subcontract in excess of \$25,000, entered into as a result of this RFP, shall contain all the provisions stipulated in this RFP and resulting contract to be applicable to subconsultants.
- 3. Proposer shall pay its subconsultants within ten (10) calendar days from receipt of each payment made to the proposer by the WCCTAC.
- 4. Any substitution of subconsultants must be approved in writing by the WCCTAC's Project Manager in advance of assigning work to a substitute subconsultant.

O. <u>Identification of Documents</u>

All reports and other documents completed as part of the resulting contract shall recognize the appropriate participating funds. Specific details will be provided to the successful bidder.

P. Public Contract Code

In accordance with Public Contract Code Section 10162, the proposer shall complete a Public Contract Code Statement and Questionnaire. See **Appendix G** (Public Contract Code).

2. CONTRACT REQUIREMENTS

The selected proposer will be required to sign WCCTAC's standard professional services contract, **Appendix C** (WCCTAC Sample Professional Services Contract). The work described in this Request for Proposals is subject to a Restricted Grant Agreement between Caltrans and WCCTAC that imposes certain requirements on any contract entered into between the selected proposer and WCCTAC. A copy of that Restricted Grant Agreement is also included in **Appendix C.** WCCTAC's standard professional services contract may be modified to include the provisions required by the Restricted Grant Agreement. Furthermore, WCCTAC reserves the right to substitute and/or modify the WCCTAC Sample Professional Services Contract prior to contract execution with acceptance by both parties.

A. Exceptions to the WCCTAC Sample Professional Services Contract

Proposers shall be prepared to accept the terms and conditions of a standard form contract included as **Appendix C** (WCCTAC Sample Professional Services Contract) hereto. Note that the Sample Professional Services Contract is subject to modification at any time prior to execution of the final contract. If a proposer desires to take exception to the contract, the proposer shall provide the following information as a section of the proposal identified as **Appendix D** (Exceptions to the WCCTAC Sample Professional Services Contract Form):

- 1. Proposer shall clearly identify each proposed change to the contract, including all relevant Exhibits and Attachments.
- 2. Proposer shall furnish the reasons therefore as well as specific recommendations for alternative language.

Only exceptions that are included in the submitted proposals will be considered. No additional exceptions after proposal submissions will be considered during contract negotiations. Substantial exceptions to the contract may be determined by the WCCTAC, at its sole discretion, to be unacceptable and the WCCTAC will proceed with negotiations with the next highest ranked firm. See **Section II.3.F** (Award).

B. <u>Invoicing Requirements</u>

The selected proposer will be required to submit invoice forms as specified in the WCCTAC's standard professional services contract including any revisions and as required by Caltrans.

C. <u>Insurance Requirements</u>

The selected proposer will be required to maintain insurance coverage, during the term of the contract, at the levels described in **Appendix F** (Insurance Requirement Form). Proposer agrees

to provide the required certificates of insurance providing verification of the minimum insurance requirements listed in **Appendix F**, within five (5) days of WCCTAC's notice to firm that it is the successful proposer. Requests for waivers to WCCTAC's insurance requirements should be submitted with the proposal using the form provided in **Appendix F**. WCCTAC will review any insurance exception requests from the selected proposer, and issue waivers at its discretion if the changes requested are determined to be acceptable. Compliance with all material insurance requirements will be assumed.



SECTION II

1. RFP INFORMATION

A. RFP Description

WCCTAC intends to retain an outreach, planning and engineering services consultant or consultant team to develop a practical and implementable environmental justice and regional mobility plan for the planning effort will develop strategies for minimizing negative impacts of speeding, collisions, neighborhood cut-through truck traffic and localized pollution. The planning effort will include extensive, creative and engaging public outreach. Consulting work will continue and expand upon the prior community-focused processes to evaluate and make recommendations via a health equity lens for improving bicycle and pedestrian infrastructure, transportation safety, transit access, public health and air quality. This plan will build off of existing transportation and land use planning efforts that have been completed in the corridor. The plan's development will need to be consistent with the scope of work and requirements set forth in WCCTAC's grant proposal and with the requirements of California Department of Transportation (Caltrans) Caltrans and CCTA, the primary funding agencies.

Transportation Setting

West Contra Costa County is a distinctive sub-region within the Bay Area set between the San Francisco and San Pablo Bays and the East Bay hills. It contains a small urban core in the City of Richmond, some relatively dense suburban neighborhoods built before World War II, as well as lower density suburban areas. While mainly residential with some commercial development, it's also home to some notable heavy industrial land uses.

The Richmond Parkway is a major arterial linking Interstate I-80 and I-580. It cuts through unincorporated Contra Costa County and the City of Richmond and serves the cities of San Pablo and Pinole, as well as the Port of Richmond. It is a major goods movement (truck and rail) and commuter corridor, a critical segment of the San Francisco Bay Trail and includes the Richmond Parkway Transit Center at its norh end. New industrial and residential development is planned along the Parkway.

The Parkway is routinely congested during peak commute hours, often in both directions, with congestion also occurring on the weekends depending on vehicle traffic on the adjoining freeways. Traffic congestion within the corridor not only restricts mobility for local residents, it also impacts goods movement and commercial enterprises. In addition, the high traffic volumes (cars and trucks) and congestion contribute to local pollution and greenhouse gas emissions. Drivers on the Parkway frequently travel at high speeds which contribute to the Parkway's high number of collisions which often results in serious injuries and fatalities. For pedestrians and bicyclists, crossing the roadway and traveling along the roadway is frequently challenging and not pleasant. Transit, parks, trails, community facilities, commercial businesses are difficult to safely access.

Transit in West Contra Costa

Most of the population of West Contra Costa is in the AC Transit service area, including El Cerrito, Richmond, San Pablo and part of El Sobrante. AC Transit provides numerous local routes, express bus service to San Francisco via the Richmond Transit Center. Residents cite limited local bus service exists within the planning area as an issue.

The northern part of West Contra Costa is served by WestCAT, which provides local bus service in Crockett, Rodeo, Hercules, Pinole, and parts of El Sobrante. WestCAT also provides express bus service using the Richmond Parkway Transit Center.

Two active freight railroads also parallel and traverse the Parkway: the Union Pacific (UP) line and the Burlington Northern Santa Fe (BNSF) line. The freight lines serve the Port of Richmond. The UP line hosts the Capital Corridor commuter rail service, which runs from Auburn to San Jose. At present, there is only one stop for this passenger service in West Contra Costa, at the Richmond BART Station.

Across the Bay Area there are major investments being made in high capacity transit in numerous corridors. The potential benefit of improving high capacity transit in West Contra Costa include: greater mobility for local residents, mitigating future increased levels of congestion on the freeways, addressing air quality and other environmental concerns, catalyzing economic development, and meeting the objectives of local general plans and the regional Sustainable Communities Strategy. Improving high capacity transit is a goal in the West Contra Costa's "Action Plan", a policy document that is incorporated in the Countywide Transportation Plan.

Richmond Parkway

Richmond Parkway is a 9.5-mile, major arterial linking Interstate I-80 and I-580 (Richmond-San Rafael Bridge). It cuts through unincorporated Contra Costa County & the City of Richmond and serves the cities of San Pablo and Pinole, as well as the Port of Richmond. It is a major goods movement (truck & rail) and commuter corridor, a critical segment of the San Francisco Bay Trail and includes the Richmond Parkway Transit Center at its north end. New industrial & residential development is planned along the Parkway.

The Parkway experienced growing traffic congestion problem prior to the pandemic, a condition likely to return once COVID orders are lifted. Changes to the Richmond-San Rafael Bridge moved a traffic bottleneck on EB I-580 to the Richmond Parkway interchange & the Parkway itself. Congestion may worsen with planned residential & industrial development on the corridor. Congestion affects the neighborhoods bordering the Parkway through noise, air pollution & the impacts from cut-through traffic. Additionally, the Parkway was originally conceived as a regionally serving expressway, and was not built to this Caltrans' standard. As a result, the Parkway serves as a hybrid major arterial/neighborhood collector with inadequate pedestrian & bicycle facilities while Contra Costa County & the City of Richmond struggle to maintain a regional, multi-modal through-way.

The mix of high speeds (posted speed limit varies from 40-50 MPH, 85% varies from 47-59 MPH), high vehicle volumes (max out at 41,100 vehicles/day), & challenging crossings for pedestrians & drivers (wide roadway, 4-12 vehicle travel lanes) contributes to an excessive quantity of fatalities & collisions (TIMS: 184 reported collision, 11 fatalities; 1/1/2015-12/31/19) along the Parkway. The plan will review collisions & identify opportunities for reducing the number & severity of collisions through future capital improvements.

The local community suffers a number of impacts from the facility without as much corresponding benefit. During the development of the recently completed, MTC-funded Richmond-Area Community-based Transportation Plan (CBTP), residents in the designated disadvantaged neighborhoods adjoining the Parkway cited cut-through traffic (both of trucks & other vehicles) as a major concern. The Richmond Parkway experiences a significant amount of truck traffic. Analysis of the City of Richmond's 2016 traffic counts show truck volumes range from 8-10% along the Parkway while the 2016 Truck AADT figures taken from the Caltrans Traffic Census Program indicates lower percentages of truck traffic on other nearby regional routes (I-80: 3.20%-4%; Rte. 123: 1.51%-2.41%; and I-580: 6.14%).

Participants in the CBTP also noted that truck cut-throughs and large commercial trucks in the "flats" of Richmond create danger for other drivers and people walking or biking. Children walk in areas that are not safe for pedestrians due to commercial truck traffic, people speeding, and incomplete sidewalks. The CBTP calls for "pedestrian-safe commercial truck calming" in the area immediately east of the Parkway in the unincorporated area known as North Richmond. The plan will evaluate and develop proposals for reducing the number of trucks and other vehicles diverting from the Parkway and advances the community's recommendations by further developing projects to address their concerns.

Residents also cited a relative lack of transit service, lack of access to the transit that exists, & inadequate amenities. The community's Healthy Places Index score for active community, show that North Richmond workers walk, cycle, or take transit more often than 77.4% of California's other census tracts. North Richmond ranks lowest in CA for having access to an automobile, with 82.3% of other CA census tracts having higher percentages of access to a vehicle. Though officially part of a regional San Francisco Bay Trail network, the Parkway offers inadequate pedestrian & bike facilities despite its proximity to regional trail facilities such as the Richmond-San Rafael Bridge Path. Participants in CBTP outreach identified pedestrian access problems getting across the Richmond Parkway near Goodrick Ave. to Pt. Pinole Park.

The area suffers high rates of pollution, asthma, & emergency room visits. The surrounding area was designated by the state, though AB 617, as one of four special "CARE" areas for enhanced air quality monitoring in the state. The BAAQMD noted in its San Francisco Bay Area Community Health Protection Program: Improving Neighborhood Air Quality Final Submittal: Public Process for Determination of Recommended Communities, August 1, 2018 that the area includes a complex mix

of emission sources, including high volume freeways & roadways, a rail yard & rail lines. The plan using a health equity lens will focus on decreasing the many negative impacts that the Parkway has on the adjacent neighborhoods and add features that benefit nearby residents. Specifically, the plan will develop strategies to improve traffic safety for all roadway users, increase the use of active transportation modes in the area, and reduce cut-thru traffic on nearby streets. The plan also advances the community's recommendations by developing projects to address their concerns.

Project Limits

The planning effort s focused on Richmond Parkway between I-80 and I-580. At its southern end, the Parkway includes two parallel segments, one running along Garrard and Canal Boulevards and the other on Castro Street.

Past and On-going Planning

Numerous recent studies and work have touched upon the planning area; these include:

- WCCTAC's Express Bus Implementation Plan (2020)
- WCCTAC's West County High Capacity Transit Study, May 2017
- WCCTAC/CCTA's Draft West County Action Plan for Routes of Regional Significance, October 2022
- CCTA's Express Bus Study Update, 2017
- MTC/CCTA Richmond Area Community Based Transportation Plan
- MTC's I-80 Design Alternative Assessment
- MTC's Richmond-San Rafael Bridge Open Road Tolling and I-580 Westbound HOV Lane
- Contra Costa County's General Plan Update: Envision Contra Costa 2040
- City of Richmond's Bicycle Master Plan (2011)
- City of Richmond's Pedestrian Master Plan (2011)
- City of Richmond Hilltop Horizon Specific Plan on-going
- BAAQMD's Richmond Area Community Emission Reduction Plan (CERP)- on-going

Study Purpose

This study seeks to build off the high-level planning done in the efforts noted above in order to advance the new and expanded transportation concepts and to prepare and finalize appropriate implementation documents. WCCTAC is embarking on this corridor study for several reasons:

- Address locally-identified transportation needs faced by historically marginalized communities.
- Develop quality projects that provide inclusive transportation and recreation opportunities for people of all backgrounds, abilities, and ages to use and enjoy.
- Build community consensus around transportations plans for the Richmond Parkway.

- Reduce negative impacts of speeding, collisions, neighborhood cut-through traffic and localized pollution for the surrounding disadvantaged communities.
- Encourage greater use of active transportation modes, including transit, along the corridor.
- Increase access to regional trails and parks along the Richmond Parkway.
- Improve conditions for all modes in the near, mid, and long-term within the plan area.
- Reduce the number and severity of collisions along the Richmond Parkway.
- Decrease the number of trucks and other vehicles diverting from the Richmond Parkway to neighborhood streets.
- Improve the quality of life for residents within the plan area by improving air quality; increasing the desirability of active transportation modes for trips and exercise; increasing access to higher-earning employment and educational opportunities.
- Develop and coordinate transportation plans to guide future development of the area in Contra Costa County, the City of Richmond, and other nearby jurisdictions.

B. Scope of Work

- 1. **Scope of Work, Deliverables, and Staffing** The work to be performed under contract based on this RFP is described in **Appendix A** (Required Scope of Work, Deliverables, and Staffing) attached hereto and hereby incorporated herein.
- 2. **Period of Performance** The period of performance for this contract will be for an initial period of 30 months, from approximately November 2022 and all billable work must be completed by February 28, 2025.
- 3. **Type of Payment** Compensation for this contract is anticipated to be based on a time and materials model but is subject to the terms and conditions established as a result of negotiations.

C. Reference Materials

Refer to **Appendix B** for reference materials (e.g., project reports, maps, diagrams, etc.).

D. Sole Point of Contact

The Sole Point of Contact for all purposes of this procurement in this section. Email inquiries, where permissible under the terms of this RFP, shall be directed to the Sole Point of Contact:

Contact Person: Leah Greenblat, Transportation Planning Manager

Email: LGREENBLAT@wcctac.org

Mailing Address: West Contra Costa Transportation Advisory Committee

6333 Potrero Avenue, Suite 100

E. Pre-Proposal Meeting (Optional)

An optional, but recommended, pre-proposal meeting will be held at the WCCTAC offices located at 6333 Potrero Ave, Suite 100, El Cerrito, California as indicated in **Table 1** (RFP Schedule).

Prospective proposers do not have to attend this pre-proposal meeting in order to submit a proposal to this RFP; however, attendance by potential proposers and subconsultants is highly recommended and strongly encouraged.

Consultants planning to attend are requested to register for the pre-proposal meeting by emailing their name, consulting firm, email address and number of representatives planning on attending to LGREENBLAT@wcctac.org by 5:00 p.m. the day prior to the pre-proposal meeting.

F. Addenda/Clarifications

It is the proposer's responsibility to review all addenda issued and posted by WCCTAC at http://www.wcctac.org/app pages/view/72. Proposers may sign up for email notifications of important updates about this RFP, as well as register for the pre-proposal meeting, at LGREENBLAT@wcctac.org.

Explanations or clarifications desired by respondents regarding the meaning or interpretation of the RFP may be requested by the questions submission deadline, in writing via email to the Sole Point of Contact (as identified in **Section II.1.D**) with subject line "Questions – WCCTAC RFP No. R18-01." Responses to questions submitted by the deadline that may have a material impact on the proposal will be posted at http://www.wcctac.org/app_pages/view/72, as well as provided to firms registered to receive email notifications of important updates about this RFP.

G. RFP Schedule

Any reference in this RFP to a specific time shall refer to Pacific Time. All dates and times are subject to change at the discretion of WCCTAC.

TABLE 1: RFP SCHEDULE			
ACTIVITY	DATE/TIME		
RFP issued.	Friday, October 28, 2022		
Optional Pre-Proposal Meeting held at WCCTAC offices. Please register at LGREENBLAT@wcctac.org by 5:00 p.m. the day before the meeting.	Monday, November 14, 2022, at 3:00 p.m.		
Deadline for proposers to submit questions. All questions must be directed by email to the Sole Point of Contact.	Wednesday, November 16, 2022, at 3:00 p.m.		
Final Addendum issued, if necessary. Proposers may sign up for RFP email notifications at LGREENBLAT@wcctac.org .	Friday, November 18, 2022 3:00 p.m.		
Proposal Due Date. LATE SUBMISSIONS WILL NOT BE ACCEPTED.	Wednesday, December 1, 2022, at Noon		

TABLE 1: RFP SCHEDULE		
Anticipated Proposal Review. Selection Review Panel evaluates proposals and develops short list of firms to interview, if necessary.	December 2-22, 2022	
Interviews, if necessary.	Tuesday, January 2, 2023	
Anticipated Final Evaluation and Determination of Top-Ranked Firm.	Thursday, January 13, 2023	
Anticipated WCCTAC Board Authorization for Executive Director to Negotiate and Execute Contract	Friday, January 27, 2023	
Anticipated Contract Commencement.	Wednesday, February 1, 2023	

2. PROPOSAL CONTENT AND FORMAT

A. General Instructions

By the proposal due date, interested proposers shall submit:

- Technical Proposal (written proposal, without cost proposal or cost elements): six (6) hardcopies of the complete proposal, along with electronic files of the complete proposal in DOC/DOCX and PDF formats.
- Cost Proposal (sealed separately from the technical proposal and labeled "Cost Proposal Attachment," as identified in **Section II.2.E.5**): One (1) hardcopy of the complete cost proposal, along with electronic files of the complete proposal in XLS/XLSX and PDF formats.

Electronic copies should be submitted on a USB flash drive. Proposers who submit their proposals by mail should allow sufficient mailing and internal delivery time to ensure timely receipt by WCCTAC. Late submittals will not be accepted. Submissions transmitted by facsimile or email will not be accepted.

The original, all copies, the USB flash drive, and a separate sealed cost proposal envelope, must be submitted in a sealed envelope or container—stating, on the outside, the proposer's name, address, telephone number; the RFP number and title; and proposal due date—and delivered to:

Leah Greenblat, Transportation Planning Manager West Contra Costa Transportation Advisory Committee 6333 Potrero Avenue, Suite 100 El Cerrito, California 94530

Proposals must be typed with a minimum 12-point font and submitted on 8½" x 11" paper with at least 1" margins, using a single method of fastening. The font requirement applies to all text except for charts, tables and graphs; nevertheless, all charts, tables and graphs should be legible. When appropriate, double-sided printing is encouraged. Graphs, diagrams or organizational charts could be shown on 11" x 17" paper. 11" x 17" paper will be counted as two pages per side or four pages if double-sided. Proposals shall not exceed 30 pages (15 if double-sided), excluding sections or content as indicated in Table 2: Page Limit Requirements. Proposal content and completeness are most important. Clarity, organization, and conciseness are essential and will be considered in assessing the proposer's capabilities. Proposals should only contain relevant information

pertaining to the response of this RFP; marketing materials should not be included, unless appropriate.

TABLE 2: PAGE LIMIT REQUIREMENTS		
SECTION OR CONTENT	INCLUDED IN PAGE LIMIT	
Proposal Covers	_	
Letter of Transmittal (Section II.2.B)	_	
Title Page (Section II.2.C)	_	
Table of Contents (Section II.2.D)	_	
Proposal Content (Section II.2.E)	✓	
Cost Proposal (Section II.2.E.5)	_	
List of Clients (Section II.2.F)	_	
 Qualifications and Reference Materials (Section II.2.F), including but not limited to: References related to previous projects similar to this project, or elements of this project, on which the firm worked. Reference for each subconsultant with a proposed budget over \$25,000. Summary of all contracts that members of your team (including subconsultants) have held with WCCTAC, WestCAT or AC Transit. 		
List of Proposed Performance Measures (Section II.2.G)	✓	
Required Forms and Certifications (Section II.2.H)	_	
List of Potential Conflicts of Interest (Section I.1.J)	_	
Resumes	– Note: Resume shall not exceed 2 pages each.	

B. Letter of Transmittal

An official authorized to bind the proposer's firm must sign the transmittal letter. The transmittal letter should identify the project team, including lead proposer and any subconsultants. The transmittal letter should also include the name, telephone number and email address of the primary contact person. The transmittal letter should include a statement that the proposal is a binding offer to contract with WCCTAC according to the requirements of this RFP for a period of one hundred twenty (120) days from the proposal due date for submission of proposals. Detail any proposed coventure arrangements such as revenue/profit sharing or subconsultant participation.

C. Title Page

A title page that includes the RFP subject, the name of the proposer's firm, local address, telephone, contact person (name, email, and phone numbers), and the date.

D. Table of Contents

Provide a table of contents that includes a clear identification of the material by section and page number.

E. Proposal Content

- 1. **Understanding the Required Scope of Work** By presentation of a well-conceived work plan, this section of the proposal shall establish that the proposer understands WCCTAC's objectives and work requirements and describe the proposer's ability to satisfy those objectives and requirements. Additional items included that are not specifically requested in the RFP must be clearly described as "additional or optional tasks."
 - a. Succinctly describe the proposed approach for addressing the required work, outlining the activities that would be undertaken in completing the various tasks and specifying who would perform them.
 - b. Include a timetable for completing all work specified in Appendix A (Required Scope of Work, Deliverables and Staffing).
 - c. Identify any technical and procedural innovations that have been used successfully on other projects which may facilitate the performance of the services and which may not be specifically called out in this RFP.
 - d. Address risks and approach to controlling risks.
- 2. **Expertise and Approach** This section should include a description of your team's proposed approach to your assignment at WCCTAC, reflecting your understanding of WCCTAC's needs, and detailing the expertise of the team, including all subconsultants, in specific areas of interest to WCCTAC.
 - a. Describe how your team's expertise will be practically applied to fulfill the Scope of Work, including how the team will implement the contract, if awarded. This section may include key areas of consideration and the rationale for implementing the contract as proposed.
 - b. Identify how the team's expertise and approach will add value to WCCTAC's work. The key approach must include, at minimum, a one-page summary detailing the overall comprehensive approach for managing and implementing the full scope of work.
- 3. **Management Plan** The proposal should describe your approach to client communications and coordination.
 - a. Describe methods of planning, scheduling, delivery of tasks, coordination meeting strategies and how the team will provide updated and accurate information to WCCTAC for the duration of the contract.

- b. Describe how management of the team members and subconsultants will be handled as well as managing budgetary controls and avoiding exceeding resources allocated for specific tasks.
- c. Describe how public outreach efforts will be coordinated and integrated into the process and among the consultant team as well as inform the process.
- 4. Staffing Plan and Availability Designate the Principal-in-Charge and the Project Manager who will serve as WCCTAC's key contacts throughout the duration of the contract. The proposal should identify all key team members, describe their specific roles/responsibilities for this contract, and assurances as to their ability to provide the requested services in a responsive and timely manner. For firms with multiple offices, proposals must clarify which resources are available directly out of the local office. For all key team members, the proposal should include a brief resume describing similar contracts on which they have been involved and their role on that contract, their availability over the duration of this contract, and a description of the benefits the person brings to the team. Full resumes may be included in the proposal appendix. Any substitution of key staff after submittal of the proposal or during the contract will require prior written approval from WCCTAC.

The proposal should also include a full description and time breakdown for each task contained in the Scope of Work, detailing your firm's ability to understand and provide services in an effective manner. A table of estimated hours by task and firm (prime proposer and all subconsultants) should be provided, including the percentage of the total contract hours that each firm will spend on the contract. Total estimated hours should be provided for each task and for each firm.

Describe the qualifications and expertise of your proposed team, including all subconsultants, in providing services for clients comparable to WCCTAC. Include a brief description of each firm's size as well as the local organizational structure. List principals and partners and specify the location of the office that will serve WCCTAC's needs. Include a discussion of each team member's capacity and resources. Provide reference contact information. (See References section for required information to provide.) Additionally, this section shall include a listing of any lawsuit or litigation and the result of that action resulting from (a) any services provided by the proposer or by its subconsultants where litigation is still pending or has occurred within the last five years or (b) any type of project where claims or settlements were paid by the proposer or its insurers within the last five years.

- Cost Proposal Proposer shall submit, in hard copy and electronic copies (in Excel and PDF format), the following in one separately sealed envelope clearly labeled "Cost Proposal Attachment":
 - a. The overall price and budget, showing the level of effort and cost breakdown by tasks

- identified in the scope.
- b. Provide cost breakdown by subconsultants, if any, based on current certification at time of proposal submission.

The budget should include an estimate of hours for each task and for all team members, along with their billing rates. Billing rates must be broken down into direct salary, fringe, overhead, and profit rates, if any. Note that the profit rate for this contract may not exceed 8% with a 3% allowed annual escalation rate. Detail the types of non-labor expenses for which you would expect to be reimbursed and must be consistent with Caltrans' policies for its Sustainable Transportation Planning grants

The top-ranked proposer will be required to participate in negotiations which may result in revisions to the proposal. The cost and method of compensation will be negotiated with the top-ranked proposer.

Additionally, prior to award of a contract, the successful proposer may be required to submit the firm's most recent complete financial statements, including footnotes and auditor's opinion or other financial instrument that would establish the firm's ability to complete the obligations of the contract resulting from this solicitation.

F. References

Provide a maximum two-page resume for each key team member (including key personnel working for each subconsultant). Resumes may be provided in the appendix to the proposal and will not count toward the page-count limit.

Provide at least three (3) references related to previous projects similar to this project, or elements of this project, on which the firm worked. Include a brief project description, the project title, duration, budget, sponsoring agency, sponsor project manager, the specific work conducted, and roles played by individuals proposed for this contract. Include the name of the agency for which the work was performed, contact person name, email, telephone number, and year(s) that the work was done.

Provide a representative list of clients for whom the prime proposer has worked and name the specific work products produced. The client list will not be included in the page limit.

At least one (1) reference is required for each subconsultant with a proposed budget over \$25,000 total for this contract.

Provide a summary of all contracts that members of your team (including subconsultants) have held with WCCTAC in the past three years, including a brief description of the scope of work, the contract amount, and date of execution.

Qualifications and reference materials, excluding resumes, are included in the page limit.

G. Performance Measures

Provide a list of proposed performance measures that could be used during the course of the contract, if selected, to evaluate deliverables and services performed. If selected, these will be negotiated with staff during contract negotiations and final performance measures will be incorporated into a Professional Services Contract.

H. Forms and Certifications

Proposers must provide, in their submittal, the following completed forms as required in the RFP Appendices:

TABLE 3: REQUIRED FORMS AND CERTIFICATIONS			
FORMS AND CERTIFICATIONS	SEPARATELY SEALED ENVELOPE	REQUIRED FOR PRIME CONSULTANT	REQUIRED FOR SUB- CONSULTANT
Appendix D – Exceptions to the WCCTAC Sample Professional Services Contract Form (if necessary)	-	√	_
Appendix E – Levine Act	-	✓	✓
Appendix F – Insurance Requirement Form	Zh.	√	√
Appendix G – Public Contract Code	_	✓	✓

3. PROPOSAL EVALUATION/CRITERIA

A. Review for General Responsiveness

WCCTAC staff, in consultation with the WCCTAC legal counsel, will conduct an initial review of the proposals for general responsiveness and compliance with requirements of this RFP. Proposals failing to satisfy the requirements in this RFP will not be considered.

Any proposal that does not include enough information to permit the evaluators to rate the proposals in any one of the evaluation factors listed below will be considered non-responsive. A proposal that fails to include one or more items requested in **Section II.2** (Proposal Content and Format), may be considered complete and generally responsive, if evaluation in every criterion is possible.

B. **Proposal Evaluation**

A Selection Review Panel, which may be comprised of staff from WCCTAC and representatives from outside agencies, will evaluate responsive proposals. The panel will then establish a short list of pre-qualified firms based on Proposal Criteria, and request to interview, if necessary.

C. <u>Proposal Criteria – 100 Points Possible</u>

The product of the selection process will be to award a contract with the top-ranked proposer, as recommended by the Selection Review Panel. The following criteria and point system will be used to evaluate the proposals:

- 1. **Knowledge and Understanding** Demonstrated understanding of the RFP objectives and work requirements. Methods of approach, work plan, and experience with similar projects related to type of services. (40 points maximum)
- 2. **Management Approach and Staffing Plan** Qualifications of project staff, particularly key personnel, especially the project manager, and key personnel's level of involvement in performing related work. (25 points maximum)
- 3. Qualifications of the Proposer Firm Technical experience in performing work related to type of services; experience working with public agencies; record of completing work on schedule; strength and stability of the firm; technical experience and strength and stability of proposed subconsultants; and assessments by client references. (25 points maximum)
- 4. **Capacity and Schedule** Capacity and ability to provide quality personnel in a timeframe that meets the needs of WCCTAC. (10 points maximum)

D. <u>Proposer Interviews</u>

Based on the initial technical scoring of the proposals, WCCTAC, at its discretion, may select top-ranked or invite short-listed proposers for an interview. Final scoring to select the top-ranked proposer will be based on the interview criteria below and will not include the initial scoring of the technical proposals. If the Selection Review Panel determines that interviews are not necessary, respondents will be ranked based on the scoring of the technical proposals. The Principal-in-Charge and key team members should plan to attend the interview.

E. <u>Proposer Interview Criteria – 100 Points Possible</u>

The interview, if applicable, will be evaluated by a Selection Review Panel using the following criteria and point system:

- 1. **Knowledge and Understanding** (35 points maximum) of the required services and scope of work.
- 2. **Management Approach and Staffing Plan** to performing scope of work efficiently and effectively. The ability and willingness to work within a managed contract budget, scope of work, and schedule of deliverables. (25 points maximum)
- 3. **Qualifications of the Proposer Firm** and ability of the consultant team and key staff in performing the scope of work. (20 points maximum)
- 4. **Effectiveness of Interview** Overall interview discussions and presentation. (20 points maximum)

F. Award

The selection of the consultants shall be fair, open, and competitive using a qualifications-based selection process, and will be based on clearly stated objectives identified in this RFP and on demonstrated competence, professional qualifications, experience, and capabilities to

perform the required scope of services identified in **Appendix A**. Proposals will be evaluated and scored for accuracy and completeness of submittal and against the qualifications and other requirements listed in this RFP.

The Selection Review Panel will recommend award to the highest ranked respondents based on the final scoring from the Proposer Interview Criteria in Section II.3.E and will not include the initial scoring of the technical proposals. If the Selection Review Panel determines that interviews are not necessary, respondents will be ranked based on the scoring of the technical proposals. All finalists may be required to submit a revised cost proposal and/or technical or other revisions to their proposals as a result of negotiations with WCCTAC. If negotiations with the top-ranked respondent are ultimately unsuccessful, or if the proposer declines the work offered, then negotiations will proceed with the second highest ranked proposer from the proposal list, and so forth until a proposer is selected.



APPENDICES

Contents

A. REQUIRED SCOPE OF WORK, DELIVERABLES, AND STAFFING	28
B. REFERENCE MATERIALS	39
C. WCCTAC SAMPLE PROFESSIONAL SERVICES CONTRACTAND COPY OF	
AGREEMENT BETWEEN CALTRANS AND WCCTAC	
D. EXCEPTIONS TO THE WCCTAC SAMPLE PROFESSIONAL SERVICES CONTRACT FORM	
E. LEVINE ACT STATEMENT	61
F. INSURANCE REQUIREMENT FORM	62
G. PUBLIC CONTRACT CODE	64

A. Required Scope of Work, Deliverables, and Staffing

SCOPE OF WORK: Richmond Parkway Environmental Justice and Regional Mobility Plan

Introduction

Richmond Parkway is a 9.5-mile, major arterial linking Interstate 80 and Interstate 580 (Richmond- San Rafael Bridge). It cuts through unincorporated Contra Costa County and the City of Richmond and serves the cities of San Pablo and Pinole and the Port of Richmond. It is a major goods movement (truck and rail) and commuter corridor, a critical link in the San Francisco Bay Trail, and includes the Richmond Parkway Transit Center at its northern terminus. New industrial and residential development is planned along the Parkway.

MTC is currently working on an I-580 project to introduce HOV lanes and open road tolling, as part of its *Richmond-San Rafael Bridge Forward program*. This will supplement its recent introduction of a new peak-hour, eastbound vehicle lane and a two-way, pedestrian and bicycle pathway on the westbound deck of the bridge. That work will also evaluate impacts to the Richmond Parkway interchange of the new eastbound third lane on the Richmond-San Rafael Bridge. Simultaneously, MTC has begun the I-80 Design Alternatives Analysis which will study ways to increase HOV and transit use. Caltrans completed its *I-580 West Transportation Concept Report*, and the Bay Area Air Quality Management District has targeted the Richmond community for the state's Community Air Protection Program to develop a Community Air Monitoring Plan. Due to the Parkway's central Bay Area location, both Contra Costa County and the City of Richmond are experiencing an increased interest in industrial, warehousing, and residential development in the area. However, the corridor lacks a comprehensive and coordinated transportation plan that crosses jurisdictional and agency boundaries.

The core of the Plan Area includes North Richmond, an unincorporated portion of Contra Costa County that is surrounded by the City of Richmond. According to the County's November 2020 Draft North Richmond Profile for its General Plan Update: 22% of the residents identify as Black and 65% identify as Hispanic or Latino. The median age of North Richmond residents is 30 years old, whereas for the county as a whole it is 39 years old. Average life expectancy is 77 years old, four years less than the County average. Median household income is just over fifty thousand dollars whereas the County median is over \$88,000. According to the most recent draft of the Richmond-Area Community Based Transportation Plan, approximately 46% of residents live in poverty (defined here as below 200 percent of the federal poverty threshold). Based on a variety of factors, the Plan Area meets multiple disadvantaged community definitions; please refer to other responses to questions and attached maps and tables.

In response to comments on and actions in the recent Richmond-Area Community Based Transportation Plan, as well as the multiple poor CalEnvironScreen ratings, the Richmond Parkway Environmental Justice and Regional Mobility Plan will continue and expand the prior community-focused process to evaluate and make recommendations via a health equity lens for improving bicycle and pedestrian infrastructure, transportation safety, transit access, public health, and air quality. The plan will develop strategies for minimizing negative impacts of speeding, collisions, neighborhood cut-through truck traffic, and localized pollution for the surrounding disadvantaged communities.

Project Stakeholders

The West Contra Costa Transportation Advisory Committee (WCCTAC) will manage this effort with the assistance of a consultant team and our outreach partner, Richmond's Community Housing Development Corporation (CHDC), a community-based organization. CHDC has for twenty-five years worked together with community leaders to make changes in neighborhoods, build coalitions and partnerships with organizations, individuals, and institutions. Numerous other agencies, community groups, and residents are also interested in this Plan and the planning process will actively engage their participation.

Below is a summary of identified stakeholders for the project and their anticipated role.

Technical Advisors and Agencies will provide technical expertise and guidance on key project deliverables, as well as implementation strategies and project feasibility.

- California Department of Transportation (Caltrans)
- City of El Cerrito
- City of Richmond
- City of San Pablo
- City of Pinole
- City of Hercules
- Contra Costa County Health Services
- Contra Costa County Public Works
- Contra Costa County Conservation and Community Development
- Contra Costa Transportation Authority (CCTA)
- Alameda-Contra Costa Transit (AC Transit)
- Western Contra Costa Transit Authority (WestCAT)
- Bay Area Rapid Transit (BART)
- Bay Area Air Quality Management District (BAAQMD)
- East Bay Regional Park District (EBRPD)
- Metropolitan Transportation Commission (MTC) including the San Francisco Bay Trail Project

Community Partners will assist in the facilitation of community engagement. CHDC is the Plan's primary community partner and will assist with community engagement. This list is preliminary and will be finalized prior to start of the project.

- Trails for Richmond Action Committee (TRAC)
- Bike East Bay
- Rich City Rides
- Groundwork Richmond
- Healthy Richmond
- Men and Women of Valor
- Richmond Latinos Unidos

Community and Trade Stakeholders will provide input on the project and promote community outreach efforts. In addition to our Community Partners, additional stakeholders include:

- Urban Tilth
- Parchester Village, Hilltop District, Hilltop Village, Shields-Reid, Iron Triangle, Atchison Village, and Santa Fe Neighborhood Councils
- North Richmond Municipal Advisory Council
- Pogo Park

- Richmond Bicycle/Pedestrian Advisory Committee
- Council of Industries
- Port of Richmond
- Chevron Richmond Refinery
- Richmond Chamber of Commerce
- California Trucking Association
- Harbor Trucking Association
- Verde Elementary School
- Richmond Pacific Railroad Corporation (RRPC)
- Burlington Northern Santa Fee Railroad (BNSF)
- Confederated Villages of Lisjan (a group of seven Ohlone Tribes)

Overall Project Objectives

- Address locally-identified transportation needs faced by historically marginalized communities.
- Develop quality projects that provide inclusive transportation and recreation opportunities for people of all backgrounds, abilities, and ages to use and enjoy.
- Build community consensus around transportations plans for the Richmond Parkway.
- Reduce negative impacts of speeding, collisions, neighborhood cut-through traffic and localized pollution for the surrounding disadvantaged communities.
- Encourage greater use of active transportation modes, including transit, along the corridor.
- Increase access to regional trails and parks along the Richmond Parkway.
- Improve conditions for all modes in the near, mid, and long-term within the plan area.
- Reduce the number and severity of collisions along the Richmond Parkway.
- Decrease the number of trucks and other vehicles diverting from the Richmond Parkway to neighborhood streets.
- Improve the quality of life for residents within the plan area by improving air quality; increasing the desirability of active transportation modes for trips and exercise; increasing access to higher-earning employment and educational opportunities.
- Develop and coordinate transportation plans to guide future development of the area in Contra Costa County, the City of Richmond, and other nearby jurisdictions.

Summary of Project Tasks

Project Management activities must be identified within the task they are occur.

Task 01: Project Administration

WCCTAC will manage and administer the grant project according to the Grant Application Guidelines, Regional Planning Handbook, and the executed grant contract between Caltrans and the grantee.

Kickoff Meeting with Caltrans

WWCCTAC will facilitate a kickoff meeting with Caltrans staff to review project scope, schedule, and deliverables, as well as Caltrans protocols for reporting.

Invoicing and Quarterly Reports to Caltrans

WCCTAC's Transportation Planning Manager will serve as the primary contact for Caltrans and will provide consultant invoices and quarterly reports to Caltrans based on procedures and expectations established at project initiation. Quarterly reports will include a summary of project progress and grant/local match expenditures. WCCTAC will also provide all project deliverables as they are developed and keep Caltrans staff apprised of the project schedule.

Task Deliverables

Kick-off meeting with Caltrans - meeting notes, quarterly invoices, and progress reports.

Task 02: Consultant Procurement

WCCTAC will develop and advertise an RFP and select a qualified consultant firm/team through a competitive RFP process using proper procurement procedures. To efficiently utilize grant funds and meet schedule requirements, some of this work may occur prior to the grant's initiation in which case no grant funds would be used for that work, but all Caltrans requirements would be met. During initiation of the project, WCCTAC and Caltrans staff will confirm grant procedures and project administration, including invoicing and reporting, with the selected consultant firm/team (Consultant).

Task Deliverables

Request for Proposals (RFP), Consultant Interviews, Consultant Selection, Contract Executions, Amendments to Consulting Contract (as needed and authorized by Caltrans)

Task 1: Initiation and Technical Advisory Committee

The Consultant and WCCTAC will work cooperatively to effectively manage the project. The Consultant will be responsible for day-to-day project management and product delivery, while WWCTAC will provide technical and logistical assistance.

Kickoff Meeting with Consultant

WCCTAC staff will host a kickoff meeting with the project team and will notify Caltrans in advance of the upcoming meeting. The primary objectives will be to review scope, schedule, project goals, consistency with Caltrans' grant requirements, and key issues. The composition and role of the Technical Advisory Committee and Stakeholder Advisory Group will also be discussed.

Technical Advisory Committee Development and Meetings

WCCTAC's existing Technical Advisory Committee (TAC) will be engaged to review project deliverables and provide input on the community engagement strategy. The TAC currently includes representatives from the City of El Cerrito, City of Richmond, City of San Pablo, City of Pinole, City of Hercules, Contra Costa County, Alameda County Transit (AC Transit), Bay Area Rapid Transit (BART), and Western Contra Costa County Transit (WestCAT). Caltrans, as well as representatives from Contra Costa County Health Services, Public Works, and Conservation and Community Development departments; Bay Area Air Quality Management District (BAAQMD); Metropolitan Transportation Commission (MTC); Contra Costa Transportation Authority (CCTA); and East Bay Regional Park District (EBRPD) will be invited to attend meetings related to the

Richmond Parkway Environmental Justice and Regional Mobility Plan and be part of the project-specific TAC.

Representation on the TAC from various agencies and city departments will provide a forum for exchanging information and coordinating transportation, housing, and land use planning components from the array of representatives.

It is anticipated the Consultant will present all major deliverables to the TAC to provide guidance and recommendations. Presentations will primarily be at the regular TAC meetings, held on the second Thursday of each month; however, special meetings may be called if needed.

Task Deliverables

Committee Meeting List, Meeting Materials, Meeting Agendas and Notes

Task 2: Information Gathering and Analysis

The Consultant will develop a robust study to examine existing conditions and evaluate potential future scenarios. This task will form the foundation of the Richmond Parkway Environmental Justice and Regional Mobility Plan and provide the baseline for planning recommendations. This task will include ongoing project management by the Consultant and monthly check-ins with the Project Team during this phase of the project.

Existing and Future Conditions Analysis

The Consultant will gather necessary data and conduct preliminary studies to provide an overview of existing transportation and public health conditions in the Plan Area. This will include but will not be limited to the following sections. The approach and content of these studies is anticipated to be refined through discussions with the TAC:

- Regional and Local Bike and Pedestrian Network Analysis to compile the existing and planned routes of bicycle and pedestrian travel and identify deficiencies in bicycle and pedestrian facilities, including gaps in the bike network, substandard bike routes, lack of sidewalk, barriers to accessible travel, and lack of safe crossings. The study will document points of origin and destination for local community members from existing studies such as the Richmond CBTP as well as meetings with area stakeholders. Existing directional signage and striping of pedestrian and bicycle facilities will be reviewed to identify shortcomings that can be corrected.
- Existing Travel Patterns and Goods Movement Study will review existing traffic data and collect new data to determine the quantity and routes of goods movement through environmental justice neighborhoods. The study will identify current truck volumes on both the Richmond Parkway and adjacent roadways using "big data" sources such as INRIX, StreetLight, Airsage, and Teralytics. The study will also include identifying stakeholder groups affected by potential new goods movement policies, including truckers, local logistics and industrial companies, neighboring residents, and government agencies.
- Public Health and Equity Impact Assessment to evaluate health conditions in the
 residential communities adjacent to Richmond Parkway, particularly those health
 conditions that may be worsened by proximity to vehicular traffic Including goods
 movement traffic. The study will utilize existing data related to air quality, noise, and
 asthma rates, including findings related to the AB 617 Richmond-San Pablo Community
 Air Monitoring Plan. The assessment will also utilize existing Census data to develop a

community profile of residents living in or near the Plan Area. This assessment will be presented to community members for comments and refined in response to comments received. In addition, the assessment will include a review of other recent goods movement and neighborhood impact studies such as the Northern California Mega-Region Goods Movement Study, the West Oakland Community Action Plan, the West Oakland Truck Management Plan, the San Francisco Bay Area Goods Movement Plan, and the North Alameda County Truck Access Management Plan.

- Safe Streets Assessment to evaluate pedestrian and cyclist safety within the Plan Area. The study will examine existing collision data and conduct new traffic counts as needed to present a level of stress assessment for bicyclists and pedestrians, as well as a review of automobile and truck collision data and conditions to identify potential improvements. The study will examine the local streets being used by trucks diverting from the Richmond Parkway and critical connection routes for regional trails.
- **Transit Network Study** to compile existing and planned public transit routes, utilizing information from BART, AC Transit, and WestCAT and examine existing pedestrian and bicycle access to and facilities at existing stops.
- Traffic Signal Timing, Phasing and Technology Study to compile known information about traffic signals within the Plan Area. The study will provide an inventory of truck route and directional signage to identify how vehicles are being directed through the Plan Area.
- **Review of Future Trends** to understand the potential for growth in vehicle and goods movement use of the Richmond Parkway in the future. This review will assess the potential for change in vehicle and goods movement use of the parkway to determine the potential for impacts on the disadvantaged communities near the Parkway. This will be a high-level assessment using the Countywide Travel Demand model.

Other elements of the Review of Future Trends will include:

- Consideration of how future and planned industrial development will impact the community, and/or what can be done to mitigate this impact to ensure this plan increases the community's health, air quality, and resilience in the future.
- Consideration of the potential increase in cost of living and/or gentrification/displacement of existing community as a result of the plan's proposed projects and identify potential policy changes to prevent these unintended consequences.
- Consideration of how impacts of extreme heat, wildfire and wildfire smoke, poor air quality days, water management, etc. will impact this community and utility of planned infrastructure.

Opportunities and Challenges Analysis

Utilizing findings collected in earlier tasks, as well as input from the community described in Task 06, the Consultant will produce a map and summary report depicting opportunities and challenges within the Plan Area. This Analysis will place a focus on opportunities for improvements that will address environmental justice issues such as air quality, multi-modal access to employment, schools and recreation and other opportunities. This analysis will help determine the focus areas for the "Toolkit" developed in Task 07.

Task Deliverables

Existing and Future Conditions Analysis Report, Opportunities and Challenges Analysis Report

Task 3: Community Outreach and Participation

The Consultant and the project's Community Based Organization partner, Richmond's Community Housing Development Corporation (CHDC), will develop and manage a multilingual outreach program focused on using conventional and non-conventional outreach methods to ensure that broad members of the community are engaged throughout the process and that the Plan reflects community needs and values. Community outreach for the project is designed to engage members of the surrounding disadvantaged communities, while also incorporating the voices of trade groups that utilize the Parkway. Based on previous examples of successful outreach with the Plan Area, the outreach and participation plan will contain a mix of strategies with an emphasis on "going to" the community rather than having the community "come to us", as well as online engagement. The TAC and Stakeholder Advisory Group will serve as a resource to identify other community meetings that could also serve as a joint outreach opportunity. Caltrans will be notified and invited to all outreach events. Outreach materials will be published in English and Spanish, and the Consultant and/or CHDC will have Spanish translators available at engagement events.

Along with CHDC, outreach will include a diverse set of locally based organizations to develop interest in the project and gather input from all segments of the neighborhoods affected by the Parkway. These are anticipated to include Trails for Richmond Action Committee (TRAC), Rich City Rides, Bike East Bay, Groundwork Richmond, Men and Women of Valor, Richmond Latinos Unidos, and Healthy Richmond. CHDC and the Consultant will play an important role in facilitating and promoting engagement events with the assistance of these organizations. Outreach events will additionally be promoted and advertised with paid online ads, placing notices and articles in existing e-newsletters, as well as direct contact to local business, schools, and institutions.

As a first step in the Community Outreach process, the Consultant, CHDC and Community Partners will develop a **Public Engagement Plan** that details the proposed outreach approach and timeline. The Public Engagement Plan will target opportunities to reach traditionally underrepresented communities such as, disabled, transit-dependent and immigrant communities. It is anticipated that the Public Engagement Plan and Project will include the following community outreach activities:

- Project Website and Online Surveys. Working with WCCTAC staff, the Consultant will
 develop a project website with project background and interactive updates. The
 website will be used to host interactive surveys at up to two (2) key points in the planning
 process, preliminarily anticipated to be during the Information Gathering Task (Task 05)
 and in the Preferred Solutions Development Task (Task 08). Sidewalk decals with web
 address and QR codes will be used to inform the public of the project website.
- Stakeholder Advisory Outreach. WCCTAC, CHDC and the Consultant will develop a Stakeholder Advisory Group consisting of representatives from stakeholder organizations and citizens active in the area, including but not limited to the project stakeholders listed above. A focus will be placed on ensuring a high level of involvement of stakeholders with an environmental justice focus.

The Stakeholder Advisory Group will review the Public Engagement Plan and provide input at key points during the planning process. Stakeholders will be engaged directly by the Consultant, CHDC, WCCTAC, or the Community Partners for initial input on the project. For input on the project deliverables, stakeholders will be engaged collectively.

Depending on health orders, meetings may be held in person or through an online interactive meeting. Follow up with individual stakeholder groups will be conducted, if necessary. The project assumes up to six (6) meetings with the Stakeholder Advisory Group.

- Public Engagement Events. Project information will be presented in formal presentations to gather input and feedback from community members. At least two (2) standalone workshops will be held for the project. Depending on health orders, these workshops may be held in person or online. These are anticipated to occur during the Information Gathering Task (Task 05) and in the Preferred Solutions Development Task (Task 08). Information from these workshops will additionally be presented at regularly scheduled meetings of the seven (7) Neighborhood Councils in or near the Plan Area. With CHDC, these workshops will focus on getting community input on major community concerns and prioritization for planning strategies.
- Community "Pop-ups" and Plan Area Bike Tour. The Consultant with CHDC will develop materials for community "Pop-ups" at existing community events and will attend at least six (6) events in and around the Plan Area. Pop-up materials will include informational materials as well as interactive activities or surveys. Specific events will be identified by stakeholders. In addition, Rich City Rides and Bike East Bay will lead a community bike ride through the Plan Area to gather input on community concerns as part of the Information Gathering Task (Task 05).
- WCCTAC Board Meeting Updates. WCCTAC staff and the Consultant will provide periodic
 updates to the WCCTAC Board of Directors during their publicly noticed meetings. These
 updates provide additional opportunities to receive feedback from members of the
 public and Board members.
- **Draft and Final Plan Engagement.** Upon completion of the Public Review Draft Plan described in Task 10, the draft will be posted online on the project website and all participants, advisory bodies, and Neighborhood Councils will be notified for community review of the plan. This will allow for additional comments before finalizing the Plan. The Final Plan will be presented to the WCCTAC Board, as well as Contra Costa County Board of Supervisors, the Contra Costa Transportation Authority Commissioners, and City Councils of the Cities of Richmond, San Pablo, and Pinole, if requested, (Task 11), which will be open to the public.

Midway through the project, WCCTAC, the Consultant and CHDC will hold a check in with the Community Partners and Stakeholder Advisory Group to evaluate the community outreach process and its effectiveness. Subsequent events or efforts will be adjusted as needed.

The Consultant, with CHDC, will compile a **Public Outreach Summary**, which will be included as an appendix to the Final draft of the Richmond Parkway Environmental Justice and Regional Mobility Plan.

Task Deliverables

Public Engagement Plan; Project Website and Survey Results; Compiled Summary of Stakeholder Engagement, Workshop Materials, Pop-up Materials, Public Outreach Summary

Task 4: Parkway Strategies Toolkit

It is anticipated that meeting the multi-faceted goals of the Richmond Parkway Environmental Justice and Regional Mobility Plan, including reducing community impacts from congestion, improving multimodal access, and mitigating negative impacts of truck traffic, will require a wide variety of actions, from street design and smart transportation technologies to policy and programmatic solutions.

The proposed Parkway Strategies Toolkit will compile a high-level summary of potential options. All options will be subject to a high-level analysis and evaluation, and highest priority options will be further developed in the Preferred Solutions task (Task 08).

This task will include ongoing project management by the Consultant and monthly check-ins with the Project Team during this phase of the project.

Parkway Strategies Toolkit

The Consultant with CHDC will develop a Toolkit of strategies to address the Opportunities and Challenges identified in Task 05, which will be informed by community input on existing issues and concerns as determined through the Community Outreach efforts described in Task 06. While the specific challenges addressed by the Toolkit will be determined during the planning process it is anticipated that the Toolkit will present a range of strategies for increasing multimodal access to transit, parks, and Regional Trails. Improving safety for residents near the parkway, managing existing and future traffic on the Parkway, shifting heavy trucks and freight out of residential areas, and reducing greenhouse gas emissions

As a means of evaluating the strategies presented in the Toolkit, the Consultant will work with WCCTAC, CHDC, TAC, and all relevant stakeholders to develop priorities for evaluating solutions. These evaluation criteria may include effectiveness in addressing environmental justice issues, general cost range, ability to address safety needs, or regulatory feasibility, among others. Using these criteria, the Consultant will develop an Evaluation Matrix to compare strategies and help community members and stakeholders select priorities. The Toolkit and the Draft Evaluation Matrix will be presented to the community in the engagement activities outlined in Task 05, including a project workshop, presentations to the Neighborhood Councils, and at community "pop up" events. The community and the TAC will assist in selecting strategies to further develop as Preferred Solutions (Task 08).

Task Deliverables

Parkway Strategies Toolkit Memo and Presentation

Task 5: Preferred Solutions

Based on feedback from the community and the TAC, the Consultant will prepare a more detailed study of the highest priority strategies from the Toolkit. While the total number of solutions will be determined by the study, it is anticipated that the Preferred Solutions will include up to ten (10) strategies, potentially ranging from plans for limiting truck access in residential neighborhoods to schematic designs of Parkway crossings. These solutions will be accompanied by 30% design plans or graphics, capital investment costs, and maintenance expenses, as well as future modeling to show potential impact of implementation.

This task will include ongoing project management by the Consultant and monthly check-ins with the Project Team during this phase of the project.

Draft Preferred Solutions

The Consultant will develop a draft version of the Preferred Solutions for presentation and discussion with the TAC and the Stakeholder Advisory Group. Discussions will focus on how to refine concepts for efficiency and feasibility, minimize costs, and most directly address community needs.

Final Preferred Solutions

The Consultant will revise the Draft Preferred Solutions based on feedback, in preparation for inclusion in the Draft Plan (Task 7).

Task Deliverables

Draft and Final Preferred Solutions

Task 6: Implementation and Financing Strategy

The Consultant will work with WCCTAC to develop an implementation strategy for the Preferred Solutions developed in Task 08 that highlights partnership opportunities and jurisdictional responsibility. The Consultant will develop an implementation timeline, grouping each solution into a short, middle, or long-term goal. If applicable, the implementation timeline will include phasing for projects that could be implemented over time.

The Consultant will additionally identify potential funding sources for implementing the Preferred Solutions based on the capital improvement and maintenance costs associated with each strategy. The Consultant will identify funding and financing strategies that include potential local, state, regional and federal funding mechanisms, and sources.

The Plan will include Next Steps for WCCTAC and its partners to advance the Plan's recommendations that highlights priorities and timing.

This task will include ongoing project management by the Consultant and monthly check-ins with the Project Team during this phase of the project.

Task Deliverables

Implementation and Financing Strategy

Task 7: Draft and Final Richmond Parkway Environmental Justice and Regional Mobility Plan

The Consultant will integrate deliverables from all previous tasks into an **Administrative Draft Plan** to be reviewed by the Project Team including WCCTAC staff, the TAC, and the Stakeholder Advisory Group. The Consultant will incorporate comments and revise the Administrative Draft to create a **Public Review Draft**. The Public Review Draft Plan will be presented online on the project website and all project participants, as well as the general public, will be encouraged to provide comments. Feedback will be incorporated into development of the **Final Richmond Parkway Environmental Justice and Regional Mobility Plan**.

The Plan is anticipated to include the following components:

Introduction and Project Need Statement

- Existing Conditions, Opportunities and Challenges
- Analysis of Future Conditions
- Summary of Community Engagement Process
- Toolkit Summary and Evaluation Matrix
- Preferred Solutions
- Implementation, Financing Strategy, and Next Steps

This task will include ongoing project management by the Consultant and monthly check-ins with the Project Team during this phase of the project.

Task Deliverables

Administrative Draft, Public Review Draft, and Final Richmond Parkway Environmental Justice and Regional Mobility Plan

Task 8: Plan Presentation

At a minimum, the Final Plan will be presented to the WCCTAC Board of Directors for its acceptance. As requested, the Plan may also be presented to the Contra Costa County Board of Supervisors, the Contra Costa Transportation Authority Commissioners, and City Councils of the Cities of Richmond, San Pablo, and Pinole. Caltrans will be notified of when the Final Plan is released.

Task Deliverables

Presentation Materials

B. Reference Materials

The following information and documents related to this RFP are listed below and available on the web:



C. WCCTAC Sample Professional Services Contract And Copy Of Restricted Grant Agreement Between Caltrans And WCCTAC

WCCTAC Sample Professional Services Contract

CONSULTING SERVICES AGREEMENT BETWEEN

THE WEST CONTRA COSTA TRANSPORTATION ADVISORY COMMITTEE

AND

[NAME OF CONSULTANT]

This Agreement for consulting services is made by and between the between the West
Contra Costa Transportation Advisory Committee, a Joint Powers Agency existing under the
laws of the State of California, ("WCCTAC") and , a
(corporation / limited liability company / sole proprietor), with offices located at , ("Consultant"), (together referred to as the "Parties") as of ,
20 (the "Effective Date").
Section 1. Services. Subject to the terms and conditions set forth in this Agreement, Consultant shall provide to WCCTAC the services described in the Scope of Work attached as Exhibit A, and incorporated herein, at the time and place and in the manner specified therein. In the event of a conflict in or inconsistency between the terms of this Agreement and Exhibit A, the Agreement shall prevail.
1.1 <u>Term of Services.</u> The term of this Agreement shall begin on the Effective Date and shall end on, and Consultant shall complete the work described in <u>Exhibitary</u> A on or before that date, unless the term of the Agreement is otherwise terminated or extended, as provided for in Section 8. The time provided to Consultant to complete the services required by this Agreement shall not affect WCCTAC's right to terminate the Agreement, as referenced in Section 8.
1.2 <u>Standard of Performance.</u> Consultant shall perform all services required pursuant to this Agreement according to the standards observed by a competent practitioner of the profession in which Consultant is engaged.

- 1.3 <u>Assignment of Personnel.</u> Consultant shall assign only competent personnel to perform services pursuant to this Agreement. In the event that WCCTAC, in its sole discretion, at any time during the term of this Agreement, desires the reassignment of any such persons, Consultant shall, immediately upon receiving notice from WCCTAC of such desire of WCCTAC, reassign such person or persons.
- **1.4** <u>Time is of the Essence.</u> Time is of the essence. Consultant shall devote such time to the performance of services pursuant to this Agreement as may be reasonably necessary to timely finish the Scope of Work, to meet the standard of performance provided in Section 1.1 above and to satisfy Consultant's obligations hereunder.

1.5 [OPTIONAL] <u>Public Works Requirements.</u> Because the services described in <u>Exhibit A</u> include "work performed during the design and preconstruction phases of construction including, but not limited to, inspection and land surveying work," the services constitute a public works within the definition of Section 1720(a)(1) of the California Labor Code. As a result, Consultant is required to comply with the provisions of the Labor Code applicable to public works, to the extent set forth in <u>Exhibit C</u>. Consultant shall waive, indemnify, hold harmless, and defend WCCTAC concerning any liability arising out of Labor Code Section 1720 *et seq.*

Section 2. COMPENSATION. WCCTAC hereby agrees to pay Consultant a sum not to exceed [Spell out amount] _______, (\$______) notwithstanding any contrary indications that may be contained in Consultant's proposal for services to be performed and reimbursable costs incurred under this Agreement. In the event of a conflict between this Agreement and Consultant's proposal, attached as <u>Exhibit A</u>, regarding the amount of compensation, the Agreement shall prevail. WCCTAC shall pay Consultant for services rendered pursuant to this Agreement at the time and in the manner set forth herein. The payments specified below shall be the only payments from WCCTAC to Consultant for services rendered pursuant to this Agreement. Consultant shall submit all invoices to WCCTAC in the manner specified herein. Except as specifically authorized by WCCTAC in writing, Consultant shall not bill WCCTAC for duplicate services performed by more than one person.

Consultant and WCCTAC acknowledge and agree that compensation paid by WCCTAC to Consultant under this Agreement is based upon Consultant's estimated costs of providing the services required hereunder, including salaries and benefits of employees and subcontractors of Consultant. Consequently, the parties further agree that compensation hereunder is intended to include the costs of contributions to any pensions and/or annuities to which Consultant and its employees, agents, and subcontractors may be eligible. WCCTAC therefore has no responsibility for such contributions beyond compensation required under this Agreement.

- **2.1** <u>Invoices.</u> Consultant shall submit invoices, not more often than once a month during the term of this Agreement, based on the cost for services performed and reimbursable costs incurred prior to the invoice date. Invoices shall contain the following information:
 - Serial identifications of progress bills; i.e., Progress Bill No. 1 for the first invoice, etc.;
 - The beginning and ending dates of the billing period;
 - A task summary containing the original contract amount, the amount of prior billings, the total due this period, the balance available under the Agreement, and the percentage of completion;
 - At WCCTAC's option, for each work item in each task, a copy of the applicable time entries or time sheets shall be submitted showing the name of the person

- doing the work, the hours spent by each person, a brief description of the work, and each reimbursable expense;
- The total number of hours of work performed under the Agreement by Consultant and each employee, agent, and subcontractor of Consultant performing services hereunder;
- The Consultant's signature;
- **2.2** Monthly Payment. WCCTAC shall make monthly payments, based on invoices received, for services satisfactorily performed, and for authorized reimbursable costs incurred. WCCTAC shall have 30 days from the receipt of an invoice that complies with all of the requirements above to pay Consultant.
- **2.3** <u>Final Payment.</u> WCCTAC shall pay the last 10% of the total sum due pursuant to this Agreement within 60 days after completion of the services and submittal to WCCTAC of a final invoice, if all services required have been satisfactorily performed.
- **2.4** Total Payment. WCCTAC shall pay for the services to be rendered by Consultant pursuant to this Agreement. WCCTAC shall not pay any additional sum for any expense or cost whatsoever incurred by Consultant in rendering services pursuant to this Agreement. WCCTAC shall make no payment for any extra, further, or additional service pursuant to this Agreement.

In no event shall Consultant submit any invoice for an amount in excess of the maximum amount of compensation provided above either for a task or for the entire Agreement, unless the Agreement is modified prior to the submission of such an invoice by a properly executed change order or amendment.

- **2.5 Hourly Fees.** Unless the services provided are for a lump sum or flat fee, fees for work performed by Consultant on an hourly basis shall not exceed the amounts shown on the compensation schedule attached hereto as **Exhibit B**. In the event of a conflict in or inconsistency between the terms of this Agreement and **Exhibit B**, the Agreement shall prevail.
- **2.6** Reimbursable Expenses. Reimbursable expenses are specified in Exhibit C. Reimbursable expenses not listed in Exhibit C are not chargeable to WCCTAC. Reimbursable expenses shall not include a mark-up and are billed as a direct costs. In no event shall expenses be advanced by WCCTAC to the Consultant. Reimbursable expenses are included in the total amount of compensation provided under this Agreement that shall not be exceeded.
- **2.7 Payment of Taxes.** Consultant is solely responsible for the payment of employment taxes incurred under this Agreement and any similar federal or state taxes.
- **2.8** Payment upon Termination. In the event that WCCTAC or Consultant terminates this Agreement pursuant to Section 8, WCCTAC shall compensate the Consultant for all outstanding costs and reimbursable expenses incurred for work satisfactorily completed as of

the date of written notice of termination. Consultant shall maintain adequate logs and timesheets to verify costs incurred to that date.

- **2.9** <u>Authorization to Perform Services.</u> Consultant is not authorized to perform any services or incur any costs whatsoever under the terms of this Agreement until receipt of authorization from the Contract Administrator.
- **Section 3. FACILITIES AND EQUIPMENT.** Except as set forth herein, Consultant shall, at its sole cost and expense, provide all facilities and equipment that may be necessary to perform the services required by this Agreement. WCCTAC shall make available to Consultant only the facilities and equipment listed in this section, and only under the terms and conditions set forth herein.

WCCTAC shall furnish physical facilities such as desks, filing cabinets, and conference space, as may be reasonably necessary for Consultant's use while consulting with WCCTAC employees and reviewing records and the information in possession of WCCTAC. The location, quantity, and time of furnishing those facilities shall be in the sole discretion of WCCTAC. In no event shall WCCTAC be obligated to furnish any facility that may involve incurring any direct expense, including but not limited to computer, long-distance telephone or other communication charges, vehicles, and reproduction facilities.

Section 4. INSURANCE REQUIREMENTS. Before beginning any work under this Agreement, Consultant, at its own cost and expense, unless otherwise specified below, shall procure the types and amounts of insurance listed below against claims for injuries to persons or damages to property that may arise from or in connection with the performance of the work hereunder by the Consultant and its agents, representatives, employees, and subcontractors. Consistent with the following provisions, Consultant shall provide proof satisfactory to WCCTAC of such insurance that meets the requirements of this section and under forms of insurance satisfactory in all respects, and that such insurance is in effect prior to beginning work to WCCTAC. Consultant shall maintain the insurance policies required by this section throughout the term of this Agreement. The cost of such insurance shall be included in the Consultant's bid. Consultant shall not allow any subcontractor to commence work on any subcontract until Consultant has obtained all insurance required herein for the subcontractor(s) and provided evidence that such insurance is in effect to WCCTAC. Verification of the required insurance shall be submitted and made part of this Agreement prior to execution.

4.1 Required Coverage. Consultant shall maintain all required insurance listed herein for the duration of this Agreement.

COVERAGE	TYPE OF INSURANCE	MINIMUM LIMITS
A	Commercial General Liability	\$1,000,000 per occurrence;
	Premises Liability; Products and	Bodily Injury and Property Damage
	Completed Operations; Contractual	\$2,000,00 in the aggregate;
	Liability; Personal Injury and	Commercial general coverage shall
	Advertising Liability	be at least as broad as Insurance
	- •	Services Office Commercial
		General Liability occurrence form

CG 0001 (most recent edition) covering comprehensive General Liability on an "occurrence" basis В Commercial or Business \$1,000,000 per occurrence; **Automobile Liability** Any Auto; Bodily Injury and Property Damage; Automobile All owned vehicles, hired or leased coverage shall be at least as broad vehicles, non-owned, borrowed and permissive uses. Personal as Insurance Services Office Automobile Liability is acceptable Automobile Liability form CA for individual contractors with no 0001 (most recent edition), Code 1 transportation or hauling related (any auto). No endorsement shall activities be attached limiting the coverage. C Workers' Compensation (WC) WC: Statutory Limits and Employers Liability (EL) EL: \$100,000 per accident for Required for all contractors with bodily injury or disease Consultant employees may rely on a self-insurance program to meet those requirements, but only if the program of self-insurance complies fully with the provisions of the California Labor Code. The insurer shall waive all rights of subrogation against WCCTAC and its officers, officials, employees, and volunteers for loss arising from work performed under this Agreement D **Professional Liability/Errors &** \$1,000,000 per occurrence **Omissions** \$2,000,000 policy aggregate; Any deductible or self-insured retention Includes endorsements of contractual liability shall not exceed \$150,000 per claim

- **4.2** <u>Additional requirements.</u> Each of the following shall be included in the insurance coverage or added as a certified endorsement to the policy:
- a. All required insurance shall be maintained during the entire term of the Agreement with the following exception: Insurance policies and coverage(s) written on a claims-made basis shall be maintained during the entire term of the Agreement and until three (3) years following termination and acceptance of all work provided under the Agreement, with the retroactive date of said insurance (as may be applicable) concurrent with the commencement of activities pursuant to this Agreement
- b. All insurance required above with the exception of Professional Liability, Personal Automobile Liability, Workers' Compensation and Employers Liability, shall be endorsed to name as additional insured: West Contra Costa Transportation Advisory Committee, its Board of Directors, and all WCCTAC officers, agents, employees, volunteers and representatives.

- c. For any claims related to this Agreement or the work hereunder, the Consultant's insurance covered shall be primary insurance as respects WCCTAC, its officers, officials, employees, and volunteers. Any insurance or self-insurance maintained by WCCTAC, its officers, officials, employees, or volunteers shall be excess of Consultant's insurance and shall not contribute with it.
- d. Each insurance policy required by this clause shall be endorsed to state that coverage shall not be canceled by either party, except after 30 days' prior written notice has been provided to WCCTAC.
- e. Certificates of Insurance: Before commencing operations under this Agreement, Consultant shall provide Certificate(s) of Insurance and applicable insurance endorsements, in form and satisfactory to WCCTAC, evidencing that all required insurance coverage is in effect. WCCTAC reserves the rights to require Consultant to provide complete, certified copies of all required insurance policies.
- f. Subcontractors: Consultant shall include all subcontractors as an insured (covered party) under its policies or shall furnish separate certificates and endorsements for each subcontractor. All coverages for subcontractors shall be subject to all of the requirements stated herein.
- g. <u>Claims-made limitations.</u> The following provisions shall apply if the professional liability coverage is written on a claims-made form:
- i. The retroactive date of the policy must be shown and must be before the date of the Agreement.
- ii. Insurance must be maintained and evidence of insurance must be provided for at least five years after completion of the Agreement or the work, so long as commercially available at reasonable rates.
- iii. If coverage is canceled or not renewed and it is not replaced with another claims-made policy form with a retroactive date that precedes the date of this Agreement, Consultant must purchase an extended period coverage for a minimum of three (3) years after completion of work under this Agreement.
- iv. A copy of the claim reporting requirements must be submitted to WCCTAC for review prior to the commencement of any work under this Agreement.

4.3 All Policies Requirements.

a. Acceptability of insurers. All insurance required by this section is to be placed with insurers with a Bests' rating of no less than A: VII. Insurance shall be maintained through an insurer with a minimum A.M. Best Rating of A- or better, with deductible amounts acceptable to WCCTAC. Acceptance of Consultant's insurance by WCCTAC shall not relieve or

decrease the liability of Consultant hereunder. Any deductible or self-insured retention amount or other similar obligation under the policies shall be the sole responsibility of Consultant. Any deductible or self-insured retention amount or other similar obligation under the policies shall be the sole responsibility of the Consultant.

- b. <u>Deductibles and Self-Insured Retentions.</u> Consultant shall disclose to and obtain the written approval of WCCTAC for the self-insured retentions and deductibles before beginning any of the services or work called for by any term of this Agreement. At the option of WCCTAC, either: the insurer shall reduce or eliminate such deductibles or self-insured retentions as respects WCCTAC, its officers, employees, and volunteers; or the Consultant shall provide a financial guarantee satisfactory to WCCTAC guaranteeing payment of losses and related investigations, claim administration and defense expenses.
- **c.** <u>Wasting Policies.</u> No policy required by this Section 4 shall include a "wasting" policy limit (i.e. limit that is eroded by the cost of defense).
- **d.** <u>Waiver of Subrogation.</u> Consultant hereby agrees to waive subrogation which any insurer or contractor may require from vendor by virtue of the payment of any loss. Consultant agrees to obtain any endorsements that may be necessary to affect this waiver of subrogation. The Workers' Compensation policy shall be endorsed with a waiver of subrogation in favor of the entity for all work performed by the consultant, its employees, agents, and subcontractors.
- **4.4** Remedies. In addition to any other remedies WCCTAC may have if Consultant fails to provide or maintain any insurance policies or policy endorsements to the extent and within the time herein required, WCCTAC may, at its sole option exercise any of the following remedies, which are alternatives to other remedies WCCTAC may have and are not the exclusive remedy for Consultant's breach:
 - Obtain such insurance and deduct and retain the amount of the premiums for such insurance from any sums due under the Agreement;
 - Order Consultant to stop work under this Agreement or withhold any payment that becomes due to Consultant hereunder, or both stop work and withhold any payment, until Consultant demonstrates compliance with the requirements hereof; and/or
 - Terminate this Agreement.

Section 5. INDEMNIFICATION AND CONSULTANT'S RESPONSIBILITIES.

Consultant shall indemnify, defend with counsel acceptable to WCCTAC, and hold harmless WCCTAC and its officers, officials, employees, agents and volunteers from and against any and all liability, loss, damage, claims, expenses, and costs (including without limitation, attorney's fees and costs and fees of litigation) (collectively, "Liability") of every nature arising out of or in connection with Consultant's performance of the Services or its failure to comply with any of its

obligations contained in this Agreement, except such Liability caused by the sole negligence or willful misconduct of WCCTAC.

Consultant's obligation to defend and indemnify shall not be excused because of the Consultant's inability to evaluate Liability or because Consultant evaluates Liability and determines that the Consultant is not liable to the claimant. The Consultant must respond within 30 days, to the tender of any claim for defense and indemnity by WCCTAC, unless this time has been extended by WCCTAC. If the Consultant fails to accept or reject a tender of defense and indemnity within 30 days, in addition to any other remedy authorized by law, so much of the money due the Consultant under and by virtue of this Agreement as shall reasonably be considered necessary by WCCTAC, may be retained by WCCTAC until disposition has been made of the claim or suit for damages, or until the Consultant accepts or rejects the tender of defense, whichever occurs first.

With respect to third party claims against the Consultant, the Consultant waives any and all rights of any type to express or implied indemnity against the Indemnitees.

Notwithstanding the forgoing, to the extent this Agreement is a "construction contract" as defined by California Civil Code Section 2782, as may be amended from time to time, such duties of consultant to indemnify shall not apply when to do so would be prohibited by California Civil Code Section 2782.

In the event that Consultant or any employee, agent, or subcontractor of Consultant providing services under this Agreement is determined by a court of competent jurisdiction or the California Public Employees Retirement System (PERS) to be eligible for enrollment in PERS as an employee of WCCTAC, Consultant shall indemnify, defend, and hold harmless WCCTAC for the payment of any employee and/or employer contributions for PERS benefits on behalf of Consultant or its employees, agents, or subcontractors, as well as for the payment of any penalties and interest on such contributions, which would otherwise be the responsibility of WCCTAC.

Section 6. STATUS OF CONSULTANT.

6.1 Independent Contractor. At all times during the term of this Agreement, Consultant shall be an independent contractor and shall not be an employee of WCCTAC. WCCTAC shall have the right to control Consultant only insofar as the results of Consultant's services rendered pursuant to this Agreement and assignment of personnel pursuant to Subparagraph 1.3; however, otherwise WCCTAC shall not have the right to control the means by which Consultant accomplishes services rendered pursuant to this Agreement. Notwithstanding any other WCCTAC, state, or federal policy, rule, regulation, law, or ordinance to the contrary, Consultant and any of its employees, agents, and subcontractors providing services under this Agreement shall not qualify for or become entitled to, and hereby agree to waive any and all claims to, any compensation, benefit, or any incident of employment by WCCTAC, including but not limited to eligibility to enroll in the California Public Employees Retirement System (PERS) as an employee of WCCTAC and entitlement to any contribution to be paid by WCCTAC for employer contributions and/or employee contributions for PERS benefits.

6.2 Consultant Not an Agent. Except as WCCTAC may specify in writing, Consultant shall have no authority, express or implied, to act on behalf of WCCTAC in any capacity whatsoever as an agent. Consultant shall have no authority, express or implied, pursuant to this Agreement to bind WCCTAC to any obligation whatsoever.

Section 7. LEGAL REQUIREMENTS.

- **7.1** Governing Law. The laws of the State of California shall govern this Agreement.
- **7.2** Compliance with Applicable Laws. Consultant and any subcontractors shall comply with all laws applicable to the performance of the work hereunder.
- **7.3** Other Governmental Regulations. To the extent that this Agreement may be funded by fiscal assistance from another governmental entity, Consultant and any subcontractors shall comply with all applicable rules and regulations to which WCCTAC is bound by the terms of such fiscal assistance program.
- 7.4 <u>Licenses and Permits.</u> Consultant represents and warrants to WCCTAC that Consultant and its employees, agents, and any subcontractors have all licenses, permits, qualifications, and approvals of whatsoever nature that are legally required to practice their respective professions. Consultant represents and warrants to WCCTAC that Consultant and its employees, agents, any subcontractors shall, at their sole cost and expense, keep in effect at all times during the term of this Agreement any licenses, permits, and approvals that are legally required to practice their respective professions. In addition to the foregoing, Consultant and any subcontractors shall obtain and maintain during the term of this Agreement valid Business Licenses from WCCTAC.
- 7.5 Nondiscrimination and Equal Opportunity. Consultant shall not discriminate, on the basis of a person's race, religion, color, national origin, age, physical or mental handicap or disability, medical condition, marital status, sex, or sexual orientation, against any employee, applicant for employment, subcontractor, bidder for a subcontract, or participant in, recipient of, or applicant for any services or programs provided by Consultant under this Agreement. Consultant shall comply with all applicable federal, state, and local laws, policies, rules, and requirements related to equal opportunity and nondiscrimination in employment, contracting, and the provision of any services that are the subject of this Agreement, including but not limited to the satisfaction of any positive obligations required of Consultant thereby.

Consultant shall include the provisions of this Subsection in any subcontract approved by the Contract Administrator or this Agreement.

Section 8. TERMINATION AND MODIFICATION.

8.1 <u>Termination.</u> WCCTAC may cancel this Agreement at any time and without cause upon written notification to Consultant. Consultant may cancel this Agreement upon thirty

(30) days' written notice to WCCTAC and shall include in such notice the reasons for cancellation.

In the event of termination, Consultant shall be entitled to compensation for services performed to the effective date of termination; WCCTAC, however, may condition payment of such compensation upon Consultant delivering to WCCTAC any or all work product, including, but not limited to documents, photographs, computer software, video and audio tapes, and other materials provided to Consultant or prepared by or for Consultant or WCCTAC in connection with this Agreement.

- **8.2** Extension. WCCTAC may, in its sole and exclusive discretion, extend the end date of this Agreement beyond that provided for in Subsection 1.1. Any such extension shall require a written amendment to this Agreement, as provided for herein.
- **8.3** Amendments. The parties may amend this Agreement only by a writing signed by all the parties.
- 8.4 Assignment and Subcontracting. WCCTAC and Consultant recognize and agree that this Agreement contemplates personal performance by Consultant and is based upon a determination of Consultant's unique personal competence, experience, and specialized personal knowledge. Moreover, a substantial inducement to WCCTAC for entering into this Agreement was and is the professional reputation and competence of Consultant. Consultant may not assign this Agreement or any interest therein without the prior written approval of the Contract Administrator. Consultant shall not subcontract any portion of the performance contemplated and provided for herein, other than to the subcontractors noted in the proposal, without prior written approval of the Contract Administrator.
- **8.5** Survival. All obligations arising prior to the termination of this Agreement and all provisions of this Agreement allocating liability between WCCTAC and Consultant shall survive the termination of this Agreement.
- **8.6** Options upon Breach by Consultant. If Consultant materially breaches any of the terms of this Agreement, WCCTAC's remedies shall include, but not be limited to, the following:
 - **8.6.1** Immediately terminate the Agreement;
- **8.6.2** Retain the plans, specifications, drawings, reports, design documents, and any other work product prepared by Consultant pursuant to this Agreement;
- **8.6.3** Retain a different consultant to complete the work described in Exhibit A not finished by Consultant; or
- **8.6.4** Charge Consultant the difference between the cost to complete the work described in Exhibit A that is unfinished at the time of breach and the amount that WCCTAC would have paid Consultant pursuant to Section 2 if Consultant had completed the work.

Section 9. KEEPING AND STATUS OF RECORDS.

- **9.1** Records Created as Part of Consultant's Performance. All reports, data, maps, models, charts, studies, surveys, photographs, memoranda, plans, studies, specifications, records, files, or any other documents or materials, in electronic or any other form, that Consultant prepares or obtains pursuant to this Agreement and that relate to the matters covered hereunder shall be the property of WCCTAC. Consultant hereby agrees to deliver those documents to WCCTAC upon termination of the Agreement. It is understood and agreed that the documents and other materials, including but not limited to those described above, prepared pursuant to this Agreement are prepared specifically for WCCTAC and are not necessarily suitable for any future or other use. WCCTAC and Consultant agree that, until final approval by WCCTAC, all data, plans, specifications, reports and other documents are confidential and will not be released to third parties without prior written consent of both parties.
- 9.2 <u>Consultant's Books and Records.</u> Consultant shall maintain any and all ledgers, books of account, invoices, vouchers, canceled checks, and other records or documents evidencing or relating to charges for services or expenditures and disbursements charged to WCCTAC under this Agreement for a minimum of 3 years, or for any longer period required by law, from the date of final payment to the Consultant to this Agreement.
- 9.3 <u>Inspection and Audit of Records.</u> Any records or documents that Section 9.2 of this Agreement requires Consultant to maintain shall be made available for inspection, audit, and/or copying at any time during regular business hours, upon oral or written request of WCCTAC. Under California Government Code Section 8546.7, if the amount of public funds expended under this Agreement exceeds \$10,000.00, the Agreement shall be subject to the examination and audit of the State Auditor, at the request of WCCTAC or as part of any audit of WCCTAC, for a period of 3 years after final payment under the Agreement.

Section 10 MISCELLANEOUS PROVISIONS.

- **10.1** <u>Attorneys' Fees.</u> If a party to this Agreement brings any action, including an action for declaratory relief, to enforce or interpret the provision of this Agreement, the prevailing party shall be entitled to reasonable attorneys' fees in addition to any other relief to which that party may be entitled. The court may set such fees in the same action or in a separate action brought for that purpose.
- 10.2 <u>Dispute Resolution</u>. If any dispute arises between the Parties that cannot be settled after engaging in good faith negotiations, WCCTAC and Consultant agree to resolve the dispute in accordance with the following:
- **10.2.1** Each party will designate a senior management or executive level representative to negotiate the dispute. Through good faith negotiations, the representatives will attempt to resolve the dispute by any means within their authority.

- 10.2.2 If the dispute remains unresolved after fifteen (15) days of good faith negotiations, the Parties shall attempt to resolve the disagreement by mediation through a disinterested third person as mediator selected by both Parties. Mediation will begin within thirty (30) days of the selection of this disinterested third party, and will end fifteen (15) days after commencement. The Parties shall equally bear the costs of any mediator, and shall bear their own attorney's fees for the mediation.
- 10.2.3 The alternative dispute resolution process in this section is a material condition to this Agreement and must be exhausted as an administrative remedy prior to either party initiating legal action. This alternative dispute resolution process is not intended to nor shall be construed to change the time periods for filing a claim or action specified by Government Code Section 900, *et. seq.*
- 10.3 <u>Venue.</u> In the event that either party brings any action against the other under this Agreement, the parties agree that trial of such action shall be vested exclusively in the state courts of California in the County of Contra Costa or in the United States District Court for the Northern District of California.
- **10.4 Severability.** If a court of competent jurisdiction finds or rules that any provision of this Agreement is invalid, void, or unenforceable, the provisions of this Agreement not so adjudged shall remain in full force and effect. The invalidity in whole or in part of any provision of this Agreement shall not void or affect the validity of any other provision of this Agreement.
- **10.5** No Implied Waiver of Breach. The waiver of any breach of a specific provision of this Agreement does not constitute a waiver of any other breach of that term or any other term of this Agreement.
- **10.6** <u>Successors and Assigns.</u> The provisions of this Agreement shall inure to the benefit of and shall apply to and bind the successors and assigns of the parties.
- **10.7** <u>Use of Recycled Products.</u> Consultant shall prepare and submit all reports, written studies and other printed material on recycled paper to the extent it is available at equal or less cost than virgin paper.
- **10.8** Conflict of Interest. Consultant may serve other clients, but none whose activities within the corporate limits of WCCTAC or whose business, regardless of location, would place Consultant in a "conflict of interest," as that term is defined in the Political Reform Act, codified at California Government Code Section 81000 *et seq.*

Consultant shall not employ any WCCTAC official in the work performed pursuant to this Agreement. No officer or employee of WCCTAC shall have any financial interest in this Agreement that would violate California Government Code Sections 1090 *et seq.* Consultant hereby warrants that it is not now, nor has it been in the previous 12 months, an employee, agent, appointee, or official of WCCTAC. If Consultant was an employee, agent, appointee, or official of WCCTAC in the previous twelve months, Consultant warrants that it did not participate in any manner in the forming of this Agreement. Consultant understands that, if this Agreement is

made in violation of Government Code § 1090 *et seq.*, the entire Agreement is void and Consultant will not be entitled to any compensation for services performed pursuant to this Agreement, including reimbursement of expenses, and Consultant will be required to reimburse WCCTAC for any sums paid to the Consultant. Consultant understands that, in addition to the foregoing, it may be subject to criminal prosecution for a violation of Government Code § 1090 and, if applicable, will be disqualified from holding public office in the State of California.

10.10 <u>Contract Administration.</u> This Agreement shall be administered by WCCTAC Executive Director, or his designee, identified as ______ ("Contract Administrator"). All correspondence shall be directed to or through the Contract Administrator.

group, or interview related to this Agreement, either orally or through any written materials.

Solicitation. Consultant agrees not to solicit business at any meeting, focus

10.10 Notices. Any written notice to Consultant shall be sent to:

[INSERT CONSULTANT CONTACT INFORMATION HERE]

Any written notice to WCCTAC shall be sent to:

10.9

John Nemeth,
Executive Director
WCCTAC
6333 Potrero Avenue, Suite 100

6333 Potrero Avenue, Suite 100 with a copy to El Cerrito, CA 94530

Benjamin T. Reyes II,
General Counsel
Meyers Nave
with a copy to 555 12th Street, Suite 1500

555 12th Street, Suite 1500 Oakland, CA 94607

10.11 Professional Seal. Where applicable in the determination of the contract administrator, the first page of a technical report, first page of design specifications, and each page of construction drawings shall be stamped/sealed and signed by the licensed professional responsible for the report/design preparation. The stamp/seal shall be in a block entitled "Seal and Signature of Registered Professional with report/design responsibility," as in the following example.

Seal and Signature of Registered Professional with report/design responsibility.

10.12 <u>Integration.</u> This Agreement, including the scope of work attached hereto and incorporated herein as <u>Exhibits A, B, [[and]C [, and D]]</u> [ENSURE THAT THE CORRECT EXHIBITS ARE LISTED] represents the entire and integrated agreement between WCCTAC

and Consultant and supersedes all prior negotiations, representations, or agreements, either written or oral.

Exhibit A Scope of Services Exhibit B Payment Schedule

Exhibit C Public Works Requirements [DELETE IF NOT APPLICABLE]

Exhibit [C or D] Expenses [DELETE IF NOT APPLICABLE]

10.13 <u>Counterparts.</u> This Agreement may be executed in multiple counterparts, each of which shall be an original and all of which together shall constitute one agreement.

The Parties have executed this Agreement as of the Effective Date.

WCCTAC	CONSULTANT	
JOHN NEMETH, EXECUTIVE DIRECTO	R [NAME / TITLE]	
APPROVED AS TO FORM:		

KRISTOPHER J. KOKOTAYLO, GENERAL COUNSEL

EXHIBIT A

SCOPE OF SERVICES

EXHIBIT B

COMPENSATION SCHEDULE



EXHIBIT C

PROVISIONS REQUIRED FOR PUBLIC WORKS CONTRACTS PURSUANT TO CALIFORNIA LABOR CODE SECTION 1720 ET SEO.

HOURS OF WORK:

- A. In accordance with California Labor Code Section 1810, 8 hours of labor in performance of the services described in Exhibit A shall constitute a legal day's work under this contract.
- B. In accordance with California Labor Code Section 1811, the time of service of any worker employed in performance of the services described in Exhibit A is limited to eight hours during any one calendar day, and forty hours during any one calendar week, except in accordance with California Labor Code Section 1815, which provides that work in excess of eight hours during any one calendar day and forty hours during any one calendar week is permitted upon compensation for all hours worked in excess of eight hours during any one calendar day and forty hours during any one calendar week at not less than one-and-one-half times the basic rate of pay.
- C. The Consultant and its subcontractors shall forfeit as a penalty to WCCTAC \$25 for each worker employed in the performance of the services described in Exhibit A for each calendar day during which the worker is required or permitted to work more than 8 hours in any one calendar day, or more than 40 hours in any one calendar week, in violation of the provisions of California Labor Code Section 1810 and following.

WAGES:

- A. In accordance with California Labor Code Section 1773.2, WCCTAC has determined the general prevailing wages in the locality in which the services described in Exhibit A are to be performed for each craft or type of work needed to be as published by the State of California Department of Industrial Relations, Division of Labor Statistics and Research, a copy of which is on file with WCCTAC and shall be made available on request. The Consultant and subcontractors engaged in the performance of the services described in Exhibit A shall pay no less than these rates to all persons engaged in performance of the services described in Exhibit A.
 - B. In accordance with Labor Code Section 1775, the Consultant and any subcontractors engaged in performance of the services described in Exhibit A shall comply Labor Code Section 1775, which establishes a penalty of up to \$50 per day for each worker engaged in the performance of the services described in Exhibit A that the Consultant or any subcontractor pays less than the specified prevailing wage. The amount of such penalty shall be determined by the Labor Commissioner and shall be based on consideration of the mistake, inadvertence, or neglect of the Consultant or subcontractor in failing to pay the correct rate of prevailing wages, or the previous

record of the Consultant or subcontractor in meeting applicable prevailing wage obligations, or the willful failure by the Consultant or subcontractor to pay the correct rates of prevailing wages. A mistake, inadvertence, or neglect in failing to pay the correct rate of prevailing wages is not excusable if the Consultant or subcontractor had knowledge of their obligations under the California Labor Code. The Consultant or subcontractor shall pay the difference between the prevailing wage rates and the amount paid to each worker for each calendar day or portion thereof for which each worker was paid less than the prevailing wage rate. If a subcontractor worker engaged in performance of the services described in Exhibit A is not paid the general prevailing per diem wages by the subcontractor, the Consultant is not liable for any penalties therefore unless the Consultant had knowledge of that failure or unless the Consultant fails to comply with all of the following requirements:

- 1. The contract executed between the Consultant and the subcontractor for the performance of part of the services described in Exhibit A shall include a copy of the provisions of California Labor Code Sections 1771, 1775, 1776, 1777.5, 1813, and 1815.
- 2. The Consultant shall monitor payment of the specified general prevailing rate of per diem wages by the subcontractor by periodic review of the subcontractor's certified payroll records.
- 3. Upon becoming aware of a subcontractor's failure to pay the specified prevailing rate of wages, the Consultant shall diligently take corrective action to halt or rectify the failure, including, but not limited to, retaining sufficient funds due the subcontractor for performance of the services described in Exhibit A.
- 4. Prior to making final payment to the subcontractor, the Consultant shall obtain an affidavit signed under penalty of perjury from the subcontractor that the subcontractor has paid the specified general prevailing rate of per diem wages for employees engaged in the performance of the services described in Exhibit A and any amounts due pursuant to California Labor Code Section 1813.
 - C. In accordance with California Labor Code Section 1776, the Consultant and each subcontractor engaged in performance of the services described in Exhibit A shall keep accurate payroll records showing the name, address, social security number, work, straight time and overtime hours worked each day and week, and the actual per diem wages paid to each journeyman, apprentice, worker, or other employee employed in performance of the services described in Exhibit A. Each payroll record shall contain or be verified by a written declaration that it is made under penalty of perjury, stating both of the following:
- 1. The information contained in the payroll record is true and correct.
 - 2. The employer has complied with the requirements of Sections 1771, 1811, and 1815 for any work performed by the employer's employees on the public works project.

- The payroll records required pursuant to California Labor Code Section 1776 shall be certified and shall be available for inspection by the Owner and its authorized representatives, the Division of Labor Standards Enforcement, the Division of Apprenticeship Standards of the Department of Industrial Relations and shall otherwise be available for inspection in accordance with California Labor Code Section 1776.
- D. In accordance with California Labor Code Section 1777.5, the Consultant, on behalf of the Consultant and any subcontractors engaged in performance of the services described in Exhibit A, shall be responsible for ensuring compliance with California Labor Code Section 1777.5 governing employment and payment of apprentices on public works contracts.
- E. In case it becomes necessary for the Consultant or any subcontractor engaged in performance of the services described in Exhibit A any person in a trade or occupation (except executive, supervisory, administrative, clerical, or other non-manual workers as such) for which no minimum wage rate has been determined by the Director of the Department of Industrial Relations, the Consultant shall pay the minimum rate of wages specified therein for the classification which most nearly corresponds to services described in Exhibit A to be performed by that person. The minimum rate thus furnished shall be applicable as a minimum for such trade or occupation from the time of the initial employment of the person affected and during the continuance of such employment.

EXHIBIT [C OR D]

REIMBURSABLE EXPENSES

2660944.1

Restricted Grant Agreement Between Caltrans and WCCTAC

West Contra Costa Transportation Advisory Committee

TO BE INSERTED PRIOR TO PUBLICATION



El Cerrito



Hercules

D. Exceptions to the WCCTAC Sample Professional Services Contract Form

Pi	n	n	IP

☐ Not applicable. The prime proposer has no requested changes.

Richmond	Contract Reference (Section / Paragraph / etc.)	Relevant Provisions	Requested Action
		1.	
		2.	
San Pablo		3.	
		4.	
		5.	
Contra Costa County	4	6.	
		7.	
AC Transit		8.	
		9.	
		10.	

BART

WestCAT

E. Levine Act Statement

PRIME PROPOSER AND SUBCONSULTANTS/SUBCONTRACTORS MUST SUBMIT A SIGNED LEVINE ACT STATEMENT

California Government Code § 84308, commonly referred to as the "Levine Act," precludes an officer of a local government agency from participating in the award of a contract if he or she receives any political contributions totaling more than \$250 in the 12 months preceding the pendency of the contract award, and for three months following the final decision, from the person or company awarded the contract. This prohibition applies to contributions to the officer, or received by the officer on behalf of any other officer, or on behalf of any candidate for office or on behalf of any committee.

WCCTAC's Commissioners and their alternates as of the date of this RFP are as follows:

Jovanka Beckles/H.E. Christian Peeples (AC Transit)

Maur Latee	een Powers/ efa Simon/M	eral Glover (<i>Contra Costa Coun</i> Aleida Adrino-Chavez <i>(West</i> ark Foley (<i>BART</i>)		Chris Kelly/Dion Bailey (City of Hercules) Tom Butt/ (City of Richmond) Eduardo Martinez/ (City of Richmond)
		iel Quinto <i>(City of El Cerrito)</i> Rubin/Devin Murphy (<i>City of</i>	f Pinole)	Demnlus Johnson III (City of Richmond)
1.	contributio		ny WCCTAC Comm	u or your company, made any political hissioners or alternate in the 12 months
	YES	NO		
	If yes, pleas	e identify the Commissioner	or alternate:	
2.	make any j		nore than \$250 to any	or your company, anticipate or plan to WCCTAC Commissioners or alternate
	YES	NO		
	If yes, pleas	e identify the Commissioner	or alternate:	
you	ır firm. İt do			nde WCCTAC from awarding a contract to ner or alternate from participating in the
		DATE		AUTHORIZED SIGNATURE
				NAME AND TITLE
				COMPANY NAME
				COMPANY ADDRESS

Rita Xavier/ Abel Pineda (City of San Pablo)

F. Insurance Requirement Form

Part A:

Minimum Insurance Coverages – The selected consultant shall, at its own expense, obtain and maintain in effect at all times the type and amount of insurance set forth in WCCTAC's Sample Professional Services Contract contained in Appendix C.

By signing below, you acknowledge and agree to provide the required certificate of insurance providing verification of the minimum insurance requirements listed in WCCTAC' Sample Professional Services Contract, in the manner required by therein, except for such requirements identified in Part B.		
Authorized Signature		
Name and Title		
Company Name		
Date		

NOTE: If you are unable to satisfy the required minimum insurance coverages listed above in WCCTAC' Sample Professional Services Contract, submit Part B to a request for exception to the appropriate insurance requirement(s) and submit with the proposal. If such objections are not brought to WCCTAC's attention in a timely manner, compliance with the insurance requirements will be assumed.

Part B:

Insurance Exception Request – For any item not checked "Yes" in Part A, identify the specific insurance provision for which an exception is being sought and the requested revision(s) in the table below.

Insurance Provision	Insurance Exception

G. Public Contract Code

PRIME PROPOSER AND SUBCONSULTANTS/SUBCONTRACTORS MUST SUBMIT A SIGNED PUBLIC CONTRACT CODE STATEMENT

Public Contract Code Section 10285.1 Statement

		ction 10285.1 (Chapter 376, Stats. 1985), the rjury under the laws of the State of California proposer
	has	not
including any charge of fraud, bril any state or Federal antitrust la performance of, any public works with any public entity, as define Regents of the University of Cali The term "proposer" is underst	bery, collusions with contract, as odd in Public afornia or the tood to include.	ars of any offenses referred to in that section, on, conspiracy, or any other act in violation of ction with the bidding upon, award of, or defined in Public Contract Code Section 1101, Contract Code Section 1100, including the e Trustees of the California State University. ude any partner, member, officer, director, managing employee thereof, as referred to in
of the blank spaces proposal. Signing this constitute signature of	provided. To proposal on this State	mark after "has" or "has not" in one The above Statement is part of the the signature portion thereof shall also ement. Proposers are cautioned that by subject the certifier to criminal
Public Contract	ct Code Sec	ction 10162 Questionnaire
In accordance with Public Contract penalty of perjury, the following of		ion 10162, the proposer shall complete, under
proposer who has a pr disqualified, removed,	oprietary in or otherwis ate, or loca	e proposer, or any employee of the nterest in the proposer, ever been se prevented from bidding on, or al government project because of a on?
	Yes	No
If the answer is yes, exp	lain the circ	cumstances in the following space:

Public Contract Code 10232 Statement

In accordance with Public Contract Code Section 10232, the proposer, hereby states under penalty of perjury, that no more than one final unappealable finding of contempt of court by a federal court has been issued against the proposer within the immediately preceding two year period because of the proposer's failure to comply with an order of a federal court which orders the proposer to comply with an order of the National Labor Relations Board.

Note: The above Statement and Questionnaire are part of the proposal. Signing this proposal on the signature portion thereof shall also constitute signature of this Statement and Questionnaire. Proposers are cautioned that making a false certification may subject the certifier to criminal prosecution.

By my signature on this proposal I certify, under penalty of perjury under the laws of the State of California, that the foregoing questionnaire and statements of the Public Contract Code Sections 10162, 10232 and 10285.1 are true and correct and that the proposer has complied with the requirements of Section 8103 of the Fair Employment and Housing Commission Regulations (Chapter 5, Title 2 of the California Administrative Code.) By my signature on this proposal I further certify, under penalty of perjury under the laws of the State of California and the United States of America, that the Noncollusion Affidavit required under Title 23 United States Code, Section 112 and Public Contract Code Section 7106; and the Title 49 Code of Federal Regulations, Part 29 Debarment and Suspension Certification are true and correct.

	DATE	AUTHORIZED SIGNATURE
		NAME AND TITLE
	-	COMPANY NAME
20/15018 1	-	COMPANY ADDRESS